

# **Programmatic Environmental Assessment**

# Post-Disaster Road, Bridge and Trail Replacement, Relocation and Upgrade in the State of Colorado

May 2014





Federal Emergency Management Agency Department of Homeland Security Region VIII Denver Federal Center Building 710, Box 25267 Denver, CO 80225-0267

Federal Highway Administration Colorado Division and Central Federal Lands Highway Division 12300 W. Dakota Ave. Lakewood, CO 80228



i

Acronyms an	d Abbreviations	iii
<b>Section One</b>	Introduction	4
	Overview	
	Background	
	Process.	
1.4	Purpose and Need	6
<b>Section Two</b>	Alternatives	7
2.1	Alternatives Not Retained	7
2.2	Alternatives Considered	7
	2.2.1 Alternative 1 – No Action	8
	2.2.2 Alternative 2 – Replacement	88
	2.2.3 Alternative 3 – Relocation	
	2.2.4 Alternative 4 –New Structure Design	
	2.2.6 Alternative 5 – Alternate Route)	10
<b>Section Three</b>	1	
3.1	Physical Resources	
	3.1.1 Affected Environment	
2.2	3.1.2 Environmental Consequences	
3.2	Transportation Facilities	
	3.2.1 Affected Environment	
2.2	3.2.2 Environmental Consequences	
3.3	Safety and Occupational Health	
3.4	3.3.2 Environmental Consequences	
3.4	3.4.1 Affected Environment	
	3.4.2 Environmental Consequences	
3.5	Air Quality	
3.3	3.5.1 Affected Environment	
	3.5.2 Environmental Consequences	
3.6	Noise	
3.0	3.6.1 Affected Environment	
	3.6.2 Environmental Consequences	
3.7	Public Services and Utilities	
3.7	3.7.1 Affected Environment	
	3.7.2 Environmental Consequences	
3.8	Water Resources	
2.0	3.8.1 Affected Environment	
	3.8.2 Environmental Consequences	
3.9	Biological Resources	
	3.9.1 Affected Environment	
	3.9.2 Environmental Consequences	

# **Table of Contents**

3.10	Cultural Resources	33			
	3.10.1 Affected Environment	34			
	3.10.2 Environmental Consequences	33			
3.11	Cumulative Impacts				
	3.11.1 Summary of Cumulative Impacts				
3.12	Sec. 4(f) Department of Transportation Act of 1966				
Section Four	Mitigation Measures	36			
Section Five	Summary of Impacts and Permits and Conditions Required	38			
Section Six	Public Involvement	41			
Section Seven	n References	43			
Section Eigh	t List of Preparers	44			
	FEMA Region VIII				
	FHWA Colorado District				
	FHWA Central Federal Lands				
Figures					
Figure 1	Map of Colorado	5			
Figure 2	Bridge Length Adjustment	8			
Figure 3	Bridge Width Adjustment	9			
Tables					
Table 1:	Land Cover of Colorado.	12			
Table 2:	Colorado Ecosystems				
Table 3: Threatened and Endangered Species in Colorado					
Appendices					
Appendix	A Agency Comments				
Appendix	B Road, Bridge and Trail Checklist				

# **Acronyms and Abbreviations**

**Acronyms and Abbreviations** 

PA

Public Assistance

	yms and Abbreviations		
BMP	Best Management Practice	PEA	Programmatic Environmental Assessment
CDNR	Colorado Department of Natural Resources	PDM	Assessment Pre-Disaster Mitigation Program
CDPHE	Colorado Department of Public Health and	PPE	Personal Protective Equipment
GD OF	Environment	ROW	Right of Way
CDOT	Colorado Department of Transportation	SEA	Supplemental Environmental Assessment
CEQ	Council on Environmental Quality	SFHA	Special Flood Hazard Areas
CFLHD	Central Federal Lands Highway	SHPO	State Historic Preservation Office
CFR	Division Code of Federal	SWPPP	Storm Water Pollution Prevention Plan
CIR	Regulations	THPO	Tribal Historic Preservation Office
CPW	Colorado Parks and Wildlife	USACE	U.S. Army Corps of Engineers
CWQ	Clean Water Act of 1977	USC	U.S. Code
DHS	Department of Homeland Security	USFWS	U.S. Fish and Wildlife Service
EA	Environmental Assessment	USFS	U.S. Forest Service
EO	Executive Order		
EPA	U.S. Environmental Protection Agency		
ESA	Endangered Species Act		
ERFO	Emergency Relief for Federally Owned Roads		
FEMA	Federal Emergency Management Agency		
FHWA	Federal Highway Administration		
FWCA	Fish and Wildlife Coordination Act		
GPD	Grants Program Directorate		
HMA	Hazard Mitigation Assistance		
IA	Individual Assistance		
MBTA	Migratory Bird Treaty Act		
NEPA	National Environmental Policy Act		
NFIP	National Flood Insurance Program		
NHPA	National Historic Preservation Act of 1996		
NRHP	National Register of Historic Places		
NRCS	Natural Resource Conservation Service		
OSHA	Occupational Health and Safety Administration		

# SECTION ONE INTRODUCTION

#### 1.1 OVERVIEW

The United States Department of Homeland Security (DHS) Federal Emergency Management Agency (FEMA), the United States Department of Transportation, Federal Highway Administration (FHWA), Colorado Division, and the FHWA, Central Federal Lands Highway Division (CFLHD) propose to implement repair, replacement, upgrade and relocation of roads, bridges and other linear transportation facilities (e.g. bike lanes, paths, trails, etc.) that are damaged as a result of major disasters in the State of Colorado. Roads, bridges and trails, etc. may be built, upgraded, or repaired under FEMA funding programs, such as, but not limited to Individual Assistance (IA), Public Assistance (PA), Hazard Mitigation Assistance (HMA) and Grants Program Directorate (GPD) funding. FHWA may provide funding as part of the Emergency Relief (ER) program or Emergency Relief Federally Owned (ERFO) program, or other federal-aid categories. This Programmatic Environmental Assessment (PEA) has been prepared to analyze the potential environmental consequences associated with the proposed action and the no action alternative in accordance with the National Environmental Policy Act of 1969 (NEPA) (42 United States Code [USC] Sec. 4321 et seq.), the Council on Environmental Quality (CEQ) implementing regulations (40 Code of Federal Regulations [CFR] Part 1500 et seq.), FEMA Emergency Management and Assistance regulations, 44 CFR Part 10, Environmental considerations, and FHWA regulations, 23 CFR Part 771, Environmental impact and related procedures. This analysis is programmatic in nature and does not address individual site-specific impacts, which will be considered for individual projects prior to approval.

FEMA and FHWA are joint lead agencies for this PEA, and will be referred to collectively as "the Agencies" throughout this document. Other Federal agencies may use this document to demonstrate compliance with NEPA at their discretion and under their own authorities.

#### 1.2 BACKGROUND

The September 2013 flooding in northeastern Colorado set records as rains caused rivers to swell, widening banks and rerouting flow patterns. This resulted in damage to roadways, bridges, trails, and other linear transportation facilities, making these features unusable. Although this PEA prepared following the 2013 flooding, it also covers future disaster events, including disasters other than flooding, such as fires or tornados, which have similar impacts on the built environment.

The NEPA and its implementing regulations direct the Agencies to take into consideration the environmental consequences of proposed actions during the decision-making process. The Agencies must comply with NEPA before making Federal funds available. The Agencies have determined through experience that the majority of the typical, recurring actions proposed for funding, and for which an Environmental Assessment (EA) is required, can be grouped by type of action or location. These groups of actions can be evaluated in a PEA for compliance with NEPA and its implementing regulations without the need to develop and produce a stand-alone EA or other category of environmental document for every action.

This PEA evaluates typical actions undertaken by the Agencies to provide permanent restoration or mitigation, activities that reduce disaster losses and protect life and property from future disaster damages, to previously maintained, roads, bridges, and trails throughout the State of Colorado.

These actions are required as a result of historic and anticipated future disasters, including fires, tornados, avalanches, floods, and other major disasters throughout the State of Colorado. It applies to all proposed alternatives described in this document. This PEA also provides the public and decision-makers with the information required to understand and evaluate the potential environmental consequences of these actions and to consider these impacts in decision making. The purpose of this action is to help the Agencies fulfill and expedite the environmental review process.

The project area of this PEA encompasses the State of Colorado, including 64 Counties and the Southern Ute and Ute Mountain Ute Indian Reservations (Figure 1).

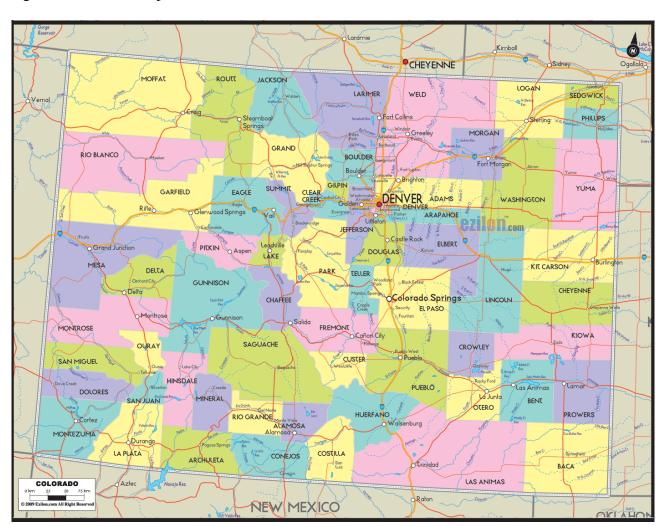


Figure 1: Colorado Map

#### 1.3 PROCESS FOR USE OF THE PEA

A PEA is utilized to cover a group of projects that are similar in scope, scale, magnitude, and that have similar types of impacts. The use of a PEA analysis can reduce or eliminate redundant and duplicative analyses and effectively address cumulative effects. In contrast to a project level EA, which emphasizes impacts on the specific project site and immediate surroundings, a PEA is

Introduction

generally regional in scope, often covers numerous ecosystems and/or political boundaries, and focuses on a range of actions with a limited magnitude of impacts. Environmental consequences captured in this PEA focus on multiple future actions, whereas a project-level EA focuses on a single action. For a project to qualify under the PEA the scope of the project and the types of impacts must be evaluated within this document. Additional analysis and project-specific mitigation may be required as context and intensity of proposed project-level impacts become apparent. All projects using this PEA must use the Road, Bridge and Trail Checklist (Appendix B) to document the project specific information and that the project is consistent with the PEA.

The Agencies will use this PEA to determine the level of environmental analysis and documentation required under NEPA for permanent road, bridge and trail repair activities for subsequent projects that use any of the proposed alternatives. If the description of the site-specific project and the types of impacts are fully and accurately described in this PEA, the Agencies will take no further action other than what is necessary to support and document that conclusion. If a specific project is expected to (1) create impacts not described in the PEA; (2) create impacts greater in magnitude, extent, or duration than those described in the PEA; or (3) require mitigation measures to keep impacts below significant levels that are not described in the PEA; then a Supplemental Environmental Assessment (SEA) would be prepared to address the specific action. The SEA would be tiered from this PEA, in accordance with 40 CFR Part 1508.28. Actions that are determined during the preparation of the SEA to require a more detailed or broader environmental review will be require a stand-alone EA or other applicable process.

For projects that occur on publicly owned land, coordinate with the appropriate agency. Generally, agencies should be notified within 48 hours of the project work. For alternatives that require new right-of-way additional coordination and approval may be required.

#### 1.4 PURPOSE AND NEED

The purpose of the proposed project action is to restore safe, sustainable, and permanent transportation function and capacity to roads, bridges and trails, etc. in Colorado following disaster events declared by the President and/or Governor.

Geography and climate have triggered many Colorado floods since settlers first came west. During these events residents and businesses lose access or are forced to take long detours. As a result deleterious impacts to regional and local economic development, roadway system linkage, recreational and social demands can result. Additionally, local governments may be unable to provide emergency services including fire, police, and ambulance, creating a potential threat to life, public health and safety. Intervention is needed to make damaged roads safe and useable. In an effort to restore roads, bridges, trails and other linear transportation facilities (e.g. bike lanes, paths, etc.), the Agencies may provide funds for expansion, enlargement, replacement, relocation or changes in materials and construction techniques.

## SECTION TWO ALTERNATIVES

#### 2.1 ALTERNATIVES NOT RETAINED

The Agencies considered and reviewed several alternatives in development of this PEA. One alternative was considered but eliminated from further review in this PEA because it falls under an alternative environmental review. This alternative is listed and described below.

#### **Alternative A: Repair and Minor Mitigation**

For FEMA, applicants may repair roads, bridges and trails, etc. to pre-disaster condition under FEMA's PA Program or make small mitigation upgrades under HMA Programs. For FHWA, road agencies (CFLHD, the Colorado Department of Transportation [CDOT] or local road agencies) may repair roads, bridges and trails, etc. to pre-disaster conditions under the ER, ERFO or other Federal-aid programs. These types of projects may fall into a Statutory Exclusion or a Categorical Exclusion under NEPA and would be evaluated accordingly. No further review of these types of projects will be considered in this PEA.

#### 2.2 ALTERNATIVES CONSIDERED

The following Alternatives are being considered for further evaluation in this PEA. These alternatives represent classes of actions that may be implemented individually or in combination with one another. Depending upon the action(s) the Agencies determine is necessary to maintain access to roads, bridges and trails, etc. and the individual characteristics of the specific site, there may be only one viable option to be implemented. Specific items of work common to Alternatives 2-5 (build alternatives) may include, but will not be limited to:

- Operating equipment within waterways as needed for retrieval of flood debris and roadway material and to allow repair, replacement and relocation of damaged facilities
- Placement of temporary structures, bridges, crossings, utilities, staging areas, access and safety features, as needed during construction
- Repair, replacement and relocation of damaged structures, bridges, roadways, trails and facilities ancillary to linear transportation systems such as utilities, bike lanes, paths, etc.
- Minor water channel modifications necessary to reestablish embankments and accommodate repair, replacement and relocation of facilities
- Repair, replacement and relocation of culverts, pipes and other drainage structures and crossings; and
- Repair, replacement and relocation of signals, signs, pavement marking, and safety features such as guardrail, etc.

A preferred alternative is not identified in this document because not all of the alternatives will be available or desirable at all site-specific locations. A project specific evaluation will determine which alternative (or combination of alternatives) will be implemented. Actions that could substantially change stream hydrology are subject to evaluation and approval of a localized hydraulic study. The project sponsor/sub-grantee must obtain and comply with all appropriate permits and coordinate with the local floodplain administrator to obtain and comply with local floodplain development permits. The selected alternative (or combination of alternatives) will be documented in the Road, Bridge and Trail Checklist (see Appendix B).

#### Alternative 1: No Action

A No Action Alternative is required to be included in the environmental analysis and documentation in accordance with the CEQ regulations implementing NEPA. The No Action Alternative is defined as maintaining the status quo with no Agency involvement for any alternative. The No Action Alternative is used to evaluate the effects of not implementing the proposed road, bridge and trail replacement, repair, relocation, or upgrade action on a programmatic level; thus, this alternative provides a benchmark against which other alternatives may be evaluated.

"No action" means the proposed activity would not be federally funded. There is a likelihood that the repairs would be completed, but by local entities or private landowners, so could be done in a haphazard, uncoordinated manner that may or may not take the environment into account. The facility may remain closed due to damage or loss of a bridge, trail and/or roadway. For the purpose of the environmental analysis, under the No Action Alternative, applicants and road agencies would have to rely on savings, insurance, loans, or other forms of assistance to restore their linear transportation routes.

#### **Alternative 2: Replacement**

This alternative applies to replacement of an existing structure, road or trail with a new structure, road or trail in the existing location. Changes to materials and dimensions are included in this alternative. This may include upgrades to meet existing codes and standards as well as upgrades warranted to address conditions that have changed since the original construction. In the case of bridges, where a bridge no longer functions at its current size, a longer or wider bridge may be needed in the existing location to repair the bridge function, level of services and stability. Included in this alternative are upgrades to current codes and standards and construction of road approaches which are necessary to maintain the roadway system. Figures 2 and 3 have examples of bridge changes possible under this alternative. Applicable design codes will be followed for all construction design.



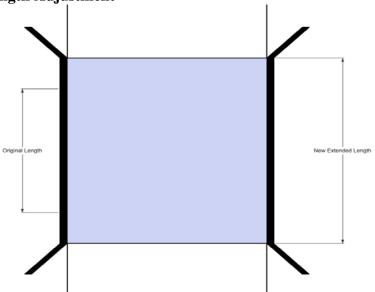



Figure 3 Bridge Width Adjustment



#### **Alternative 3: Relocation**

This alternative includes the relocation of road and trail infrastructure to another location generally within the existing transportation corridor. Included in this alternative is the construction of new road and trail segments, culverts, tunnels and bridges which are necessary to use and maintain the facility. Changes to materials and dimensions are included in this alternative. This may include upgrades to meet existing codes and standards as well as upgrades warranted to address conditions that have changed since the original construction. Road and/or trail relocations will contain a beginning and end point that ties to the original road segment. These segments may be either longer or shorter than the segments they are replacing. Bridges and roadways being replaced would be abandoned and/or removed. Purchase of land and right-of-way (ROW) or new transportation easements may be required. In the cases of road segments that provide sole access to properties, an alternate route may not be available. Applicable design codes will be followed for all construction design.

#### **Alternative 4: New Structure Design**

This alternative involves replacing an existing bridge or large culvert with a new structure that maintains the function of the original structure. New structures may include changes from low water crossings or culverts to bridges or the replacement of bridges with culverts or low water crossings. The new structure may be dissimilar in design and material of the original. This alternative is considered when materials such as silos that were used as culverts are no longer available. New structure design may include adjustments to the functional class of roadways as adjustments to load ratings and design vehicle are considered.

All construction design will follow applicable design codes will be followed. Construction would comply with current codes and standards. Road and trail realignments may also occur in this alternative.

**Alternatives** 

## **Alternative 5: Alternate Route**

This alternative involves abandoning the damaged road, bridge or trails and re-routing the traffic patterns onto an existing alternative route. This alternative may not always involve new construction on the alternate route but would result in detour of traffic and modification to existing traffic patterns. The Agencies can provide funding under this alternative in the event the alternate route requires improvements and upgrading to meet the transportation standards required for the alternate route to carry the increased demands of re-routed traffic.

The alternate route must provide for the same previous function and capacity as the restoration of the damaged roadway. In the cases of road segments that provide sole access, an alternate route may not be available.

# SECTION THREE AFFECTED ENVIRONMENT AND ENVIRONMENTAL CONSEQUENCES

#### 3.1 PHYSICAL RESOURCES

#### 3.1.1 Affected Environment

Colorado has a diverse geology, ranging from the western mountains lifted and folded by tectonics and sculpted by glaciers to the eastern plains partly overlain by glacial till and dissected by wind and water. The 2007 state geological map included 324 distinct geological units.

Colorado's eastern plains contain more than 30,000 square miles of wind- blown (eolian) deposits. Fine-grained particles (dust) form loess deposits. Coarser-grained deposits form sand dunes of varying shape.

Colorado has about a dozen glaciers. These are not remnants of the Pleistocene glaciers, but were formed about 500 years ago during the Little Ice Age. The maximum extent of the glaciers occurred about 1850. As the climate began warming again, the ice began to melt and the glaciers began retreating back into the cirques.

At 6,800 feet above sea level, Colorado has the highest average elevation in the United States. Thirty one percent (32,649 square miles) of the state is "mountainous", or greater than 8,000 feet. The vertical range in elevation is more than two miles, ranging from a low of 3,313 feet above sea level where the Arikaree River enters Kansas, to 14,440 feet at the crest of Mount Elbert near the center of the state. It is generally accepted that Colorado has 53 to 58 named peaks that are greater than 14,000 feet in elevation (depending on criteria used) and more than 700 peaks higher than 13,000 feet. Colorado also contains part of the Continental Divide which extends from the Bering Strait to the Strait of Magellan, The largely mountainous Divide is the principal hydrological divide of the Americas. It separates the watersheds that drain into the Pacific Ocean from those river systems that drain into the Atlantic Ocean (including those that drain into the Gulf of Mexico and the Caribbean Sea), and along the northernmost reaches of the Divide, those river systems that drain into the Arctic Ocean. There are seven major river basins in Colorado: the Arkansas, Rio Grande, San Juan, Colorado, Green, Platte and Republican. Four major river systems – the Platte, Colorado, Arkansas, and Rio Grande – originate within the mountains of Colorado.

There are five different physiographic provinces and three sub-provinces found within Colorado: Colorado Plateau, Wyoming Basin, Southern Rocky Mountains, Middle Rocky Mountains, and the Great Plains which is divided into the Colorado Piedmont, High Plains, and Raton Basin.

Colorado's State soil is "Seitz soil" that consists of very deep, well drained, slowly permeable soils that were formed from igneous, sedimentary and volcanic rocks. Seitz soils are found on mountains, mainly in southwestern and central Colorado.

Colorado, especially the Front Range, is classified as having two types of soil existing together; expansive and hydro-compactable. Most soil in the Front Range can be classified as a swelling soil – a soil that contains a high percentage of certain types of clay that absorb vast quantities of water. This can cause the soil to expand 10% or more as moisture enters it, usually during winter snow melt and spring runoff, and then contract when the moisture evaporates during the hot summer months.

Land use in Colorado consists primarily of grassland/herbaceous areas (39.5%), Evergreen Forest (20.8%), and Small Grains (24.0%) according to the National Land Cover Statistics Database (USGS 2010) (Table 1). Residential development covers less than 1% of Colorado lands.

**Table 1 - Land Cover of Colorado** 

Land Cover Classes	State Totals Units in Square Miles
Water	453
Perennial Ice/Snow	138
Low Intensity Residential	539
High Intensity Residential	76
Commercial/Industrial/Transportation	309
Bare Rock	1,111
Quarries/Mines	19
Transitional	89
Deciduous Forest	7,121
Evergreen Forest	21,663
Mixed Forest	798
Shrubland	16,878
Orchards/Vineyard	5
Grasslands/Herbaceous	41,073
Pasture/Hay	3,107
Row Crops	3,266
Small Grains	24,987
Fallow	2,291
Urban/Recreational Grasses	91

Woody Wetlands	14
Emergent/Herbaceous Wetlands	67
State Total	104,094

Source: USGS 2010

According to the Economic Research Service of the U.S. Department of Agriculture, there were 31,604,901 acres in Colorado classified as farmland and 36,700 farms. Prime farmland is found throughout the state. Prime farmland, as defined by the U.S. Department of Agriculture, is the land that is best suited to food, feed and forage, fiber, and oilseed crops. Colorado had approximately 1,696,800 acres of nonfederal prime farmland recorded in 1997. This represents over 2 percent of the state's total land area or 4 percent of the nonfederal land in Colorado. Nationally, 64 percent of soils classified as prime farmland are being used for cropland. In Colorado, 93 percent of the soils classified as prime farmland are being utilized as cropland. There has been a gradual loss overall of prime farmlands in Colorado. Approximately 53,300 acres of prime farmland were converted for urban or rural development between 1982 and 1997.

Colorado is the 8<sup>th</sup> largest state by land and has 103,730 square miles. Property is divided into private, federal, state, tribal and Bureau of Indian Affairs (BIA), and water.

#### 3.1.2 Environmental Consequences

#### 3.1.2.1 Alternative 1: No Action

Under the No Action alternative, no federal action would be completed. Alternative 1 has potential to change land use if access is lost as a result of an abandoned bridge or impassable road. Loss in residential, commercial, agricultural, or recreational land use may occur. This could lead to vegetation reclaiming dirt roads.

#### 3.1.2.2 Alternative 2: Replacement

Under this alternative, the existing transportation network would be maintained. The repairs to the facilities may include upgrades to meet existing codes and standards as well as upgrades warranted to address conditions that have changed since the original construction, such as changes in river channel width or location.

In some cases, slivers of new right-of-way (ROW) may be required due to the additional width of the road, trail or bridge. There may be changes to land use, however these impacts are not expected to be significant. If the footprint extends outside of the ROW, into prime farmland or farmland of statewide significance, a quantification of the acreage of prime farmland removed will be completed in compliance with the Farmland Protection Policy Act (FPPA). If the site contains these soils, the Agencies must prepare the appropriate sections of FormAD-1006 Farmland Conversion Impact Rating for the site, coordinate with the Natural Resource Conservation Service (NRCS) to determine the overall impact of the conversion, and document the results of the FPPA finding. Working on or in any stream may require a Senate Bill 40 certification from the Colorado Department of Natural Resources (CDNR). If the road footprint extends outside of the ROW into US Forest Service (USFS) land, a new or revised transportation

easement will be required from the USFS. If the road footprint extends outside of the ROW into other state or federal lands, additional coordination and permitting will be required from the owner agency. For all ROW acquisitions, the Agencies will comply fully with federal and state requirements including the Uniform Relocation Assistance and Real Property Acquisition Policies Act of 1970, as amended (Uniform Act). See 42 USC Chapter 61 and 49 CFR Part 24.

#### 3.1.2.3 Alternative 3: Relocation

Construction of a new bridge, trail or road segments will likely result in changes to land use as the road will create a new footprint. For this alternative, there will be changes to land use due to ROW acquisition; however, these impacts are not expected to be significant as the road and trail relocations are expected to be relatively minor distances and/or lengths. If the footprint extends into prime farmland or farmland of statewide significance, a quantification of the acreage of prime farmland removed will be completed. If the site contains these soils, the Agencies must prepare the appropriate sections of Form AD-1006 Farmland Conversion Impact Rating for the site, coordinate with the NRCS to determine the overall impact of the conversion, and document the results of the finding. Working on or in any stream may require a Senate Bill 40 certification from CDNR. If the road footprint extends into USFS lands, a new or revised transportation easement will be required from the USFS. If the road footprint extends outside of the ROW into other state or federal lands, additional coordination and permitting will be required from the owner agency. For all ROW acquisitions, the Agencies will comply fully with federal and state requirements including the Uniform Act.

## 3.1.2.4 Alternative 4: New Structure Design

For the new footprint additional road ROW may need to be purchased, however these impacts are not expected to be significant. If the road footprint extends into prime farmland or farmland of statewide significance, a quantification of the acreage of prime farmland removed will be completed. If the site contains these soils, the Agencies must prepare the appropriate sections of Form AD-1006 Farmland Conversion Impact Rating for the site, coordinate with the NRCS to determine the overall impact of the conversion, and document the results of the finding. Working on or in any stream may require a Senate Bill 40 certification from the CDNR. If the road footprint extends into USFS lands, a new or revised transportation easement will be required from the USFS. If the road footprint extends into other state or federal lands, additional coordination and permitting will be required from the owner agency. For all ROW acquisitions, the Agencies will comply fully with federal and state requirements including the Uniform Act.

#### 3.1.2.5 Alternative 5: Alternate Route

Portions of the existing road network would be abandoned, however it is assumed that the alternate routes provide for the same level of land access as the damaged bridge and/or road did prior to being damaged. If the alternate route requires improvements and upgrading to meet the transportation standards required for the alternate route to carry the increased demands of rerouted traffic some new ROW may be required. There may be changes to land use, however these impacts are not expected to be significant. If the road footprint extends into prime farmland or farmland of statewide significance, a quantification of the acreage of prime farmland removed will be completed. If the site contains these soils, the Agencies must prepare the appropriate sections of Form AD-1006 Farmland Conversion Impact Rating for the site, coordinate with the NRCS to determine the overall impact of the conversion, and document the results of the Farmland Protection Policy Act finding. Working on or in any stream may require

a Senate Bill 40 certification from the CDNR. If the road footprint extends outside of the ROW into USFS land, a new or revised transportation easement will be required from the USFS. If the road footprint extends outside of the right-of-way into other state or federal lands, additional coordination and permitting will be required from the owner agency. For all ROW acquisitions, the Agencies will comply fully with federal and state requirements including the Uniform Relocation Assistance and Real Property Acquisition Policies act of 1970, as amended (Uniform Act).

## 3.2 Transportation Facilities

#### 3.2.1 Affected Environment

Colorado has 88,259 miles of highways, roads and streets and 8,260 bridges as of 2010. There were 5,024,145 registered motor vehicles in the state as of 2009 and 3,638,374 licensed drivers in the state as of 2010. Mobility in regional areas is critical for social, recreational and economic activities. Commuting is a part of daily life and truck transportation plays a vital role in Colorado's economy. Any impediment to freight movement hinders economic performance and growth.

#### 3.2.2 Environmental Consequences

#### 3.2.2.1 Alternative 1: No Action

Under the No Action alternative no Federal funding would be provided to repair damaged roads and bridges. Roads and trails would remain in disrepair and bridges would be isolated or abandoned unless actions to maintain or improve the road system would be provided by the State and/or local transportation agencies. This alternative may result in significant adverse impacts due to increased travel times and increasing traffic volumes as travel patterns change.

#### 3.2.2.2 Alternative 2: Replacement

This alternative would maintain the existing transportation network and the existing traffic patterns and volumes. Short term impacts would be expected during construction as traffic delays and alternate routes would be required. No significant adverse long term impacts are expected to the transportation volume, capacity, and time of transit. The transportation facilities would be more resilient and less likely to experience substantial damage from future disasters.

#### 3.2.2.3 Alternative 3: Relocation

This alternative would generally maintain the existing transportation network and maintain existing traffic patterns and volumes. In some cases travel times and distances may increase or decrease slightly as typical roadway design sections, speeds and alignments change. Relocation may include the construction of new bridges, tunnels or other transportation features not originally included in the transportation corridor. Short term impacts would occur during construction from traffic delays and detours. No significant long term impacts are expected to the transportation volume, capacity, and time of transit. Relocating roads and trails further from waterways would make the transportation facilities be more resilient and much less likely to experience substantial damage from future disasters.

#### 3.2.2.4 Alternative 4: New Structure Design

This alternative has the potential for having impacts similar to Alternative 2 and 3.

#### 3.2.2.5Alternative 5: Alternate Route

This alternative would change the roadway network and would alter traffic patterns and volumes. This alternative may result in increased travel times and increased traffic volumes as travel patterns change in response to the abandoned roads. The number of additional cars spread over several alternate routes within counties is not expected to increase beyond the capacity of the road system; however, additional effort in maintaining the alternate routes may be required. Additional directional signing may be required while people learn the new routes. Relocating travel routes further from waterways would make the transportation facilities more resilient and much less likely to experience substantial damage from future disasters.

## 3.3 Safety and Occupational Health

#### 3.3.1 Affected Environment

Safety and occupational health issues include one-time and long-term exposure to asbestos, lead, radiation, chemicals, and other hazardous materials; as well as injuries or deaths resulting from a one-time accident. Safety and occupational health concerns could affect personnel working on the project and in the surrounding area, as well as travelers using the project sites.

Project area roads, bridges and trails, etc. are damaged or isolated creating public safety issues due to disaster conditions such as fires, tornados, avalanches, floods, and other disasters. Many bridges in the project area were constructed prior to 1978 and have the potential to have lead-based paint on the steel structure. Lead exposure can result from paint chips or dust, or inhalation of lead vapors from torch-cutting operations. Lead exposure can adversely affect the human nervous system. Exposure to lead based paint is especially dangerous to small children. Occupational Health and Safety Administration (OSHA) considers all painted surfaces in which lead is detectable to have a potential for occupational health exposure. Other hazardous materials must be addressed according to federal, state, and local guidelines to prevent injuries and health effects.

#### 3.3.2 Environmental Consequences

#### 3.3.2.1 Alternative 1: No Action

In the no action alternative, the road, bridge or trail is not repaired, leaving the roadway impassable. These damaged facilities are a safety concern as future disasters could further damage them. Damaged portions of the facilities could be washed, blown, or swept into other structures resulting in damage to other transportation features. The road, bridge or trail may be abandoned or closed, but travelers may risk injury by attempting to cross behind barriers. These roads and bridges, etc. may be particularly dangerous during winter weather conditions when visibility is more restricted. A No Action Alternative results in impassable roads and bridges for emergency, police and fire services causing the potential for significant delay. The No Action Alternative provides a significant adverse safety affect to motorists.

#### 3.3.2.2 Alternative 2: Replacement

Alternative 2 would have no significant impact to public safety or occupational health. Roadways and bridges, etc. would be built to current codes and standards and bridges would be constructed to span the new channel width and approaches. Removal or repair of materials with painted surfaces may be required and construction workers are required to follow OSHA regulations to avoid release of lead from paint. Construction workers and equipment operators are required to wear appropriate personal protective equipment (PPE) and be properly trained for the work being performed. All solid or hazardous wastes that might be generated by the activities of entities entering the State Highway ROW must be removed from the ROW and disposed of at a permitted facility or designated collection point (e.g., for solid waste, a utility or construction company's own dumpster). Standard construction traffic control measures will be used to protect workers and the travelling public.

#### 3.3.2.3 Alternative 3: Relocation

Alternative 3 would have no significant impacts to public safety or occupational health. The new relocated road or bridge would be designed to handle the capacity of vehicles of the original predisaster road. Removal of materials with painted surfaces may be required and construction workers are required to follow OSHA regulations to avoid release of lead from paint. Construction workers and equipment operators are required to wear appropriate PPE and be properly trained for the work being performed. All solid or hazardous wastes that might be generated by the activities of entities entering the State Highway ROW must be removed from the ROW and disposed of at a permitted facility or designated collection point (e.g., for solid waste, a utility or construction company's own dumpster). Standard construction traffic control measures will be used to protect workers and the travelling public.

#### 3.3.2.4 Alternative 4: New Structure Design

Alternative 4 would have no significant impacts to public safety or occupational health. Removal or repair of materials with painted surfaces may be required and construction workers are required to follow OSHA regulations to avoid release of lead from paint. Construction workers and equipment operators are required to wear appropriate PPE and be properly trained for the work being performed. All solid or hazardous wastes that might be generated by the activities of entities entering the State Highway ROW must be removed from the ROW and disposed of at a permitted facility or designated collection point (e.g., for solid waste, a utility or construction company's own dumpster). Standard construction traffic control measures will be used to protect workers and the travelling public.

#### 3.3.2.65Alternative 5: Alternate Route

Alternative 6 would have no significant impacts to public safety or occupational health. Alternative 6 would result in increased traffic on some roads as cars are re-routed along the alternate routes; however, the amount of additional traffic is expected to be minimal, within the capacity of the alternate route, and of no significant impact. Additional directional signing may be required while people learn the new routes.

If improvements are required for the alternate route, removal or repair of materials with painted surfaces may be required and construction workers are required to follow OSHA regulations to avoid release of lead from paint. Construction workers and equipment operators are required to

wear appropriate PPE and be properly trained for the work being performed. All solid or hazardous wastes that might be generated by the activities of entities entering the State Highway ROW must be removed from the ROW and disposed of at a permitted facility or designated collection point (e.g., for solid waste, a utility or construction company's own dumpster). Standard construction traffic control measures will be used to protect workers and the travelling public.

## 3.4 Socioeconomics, Community Value, and Environmental Justice

#### 3.4.1 Affected Environment

According to the U.S. Census, the population of Colorado in 2000 was 4,301,261 in 2010 was 5,029,196, with an estimated 5,268,367 in 2013. The five largest cities in Colorado at the time of the 2010 Census were: Denver with 610,345; Colorado Springs with 399,803; Aurora with 323,288; Lakewood with 141,928; and Fort Collins with 138,722. Grand Junction is the largest city on the western slope with 56,630, making it the sixteenth largest city in the state.

The majority of the Census respondents (96.6%) identified themselves as being of one race. Of those who identified themselves as being of one race, 81.3% identified themselves as being White and 1.1% identified themselves as an American Indian or Alaska Native. The remaining respondents identified themselves as Black or African American (4.0%), Asian (2.8%), Native Hawaiian and Other Pacific Islander (0.1%) or some other race (7.2%).

There are two federally recognized American Indian tribes in Colorado: Southern Ute Indian Tribe of the Southern Ute Reservation and Ute Mountain Tribe of the Ute Mountain Reservation (Colorado, New Mexico and Utah)

According to 2010 US Census data, poverty levels in Colorado were 13.4 % for all people and 17.4% for children under age 18.

Colorado's economy broadened from its mid-19th century roots in mining when irrigated agriculture developed, and by the late 19th century, raising livestock had become important. Early industry was based on the extraction and processing of minerals and agricultural products. Current agricultural products are cattle, wheat, dairy products, corn, and hay. In recent years oil and gas development have become more prevalent than mineral extraction.

Road development has evolved over the years. Not all roads have fully designated right-of-way and not all property accesses meet current access guidelines.

According to the Bureau of Labor Statistics, in October 2013 the largest non-farm employment sector in Colorado was trade, transportation, and utilities (17.37%), followed by government (17.05%), professional and business services (15.76%), education and health services (12.37%), and leisure and hospitality (12.35%). Unemployment was 6.8% compared to 7.2% nationally.

#### 3.4.2 Environmental Consequences

#### 3.4.2.1 Alternative 1: No Action

Under the No-Action alternative impacted roads would not receive Federal assistance. There is no requirement for compliance with Executive Orders (EO) 12898 (Environmental Justice) and 13045 (Protection of Children from Environmental Health Risks and Safety Risks) because there are no federal actions. Alternative 1 has potential to result in significant adverse impact to socioeconomics of a community if the road or bridge is left impassable and the road closed. Families may be isolated from their homes. Farmers/ranchers may be isolated from their crop/pasture/hay lands. Workers may be isolated from their jobs. Businesses may not be able to send or receive goods. Travel route detours may be increased causing an increased expense to gasoline and vehicle maintenance. Access to public lands and recreational opportunities would be severely impacted and disrupt an important part of Colorado's tourism industry.

For hauling of crops, livestock, goods, and machinery, cost of operations may increase as a result of long detours. Rural and mountain residences and lands are more likely to be negatively affected as a result of closed bridges and the longer detours. Access to community infrastructure and agricultural field operations may be lost if the road is left in disrepair, potentially resulting in significant social and economic loss. Most Colorado Counties have higher populations in poverty than the national average and many are above 20%; Alamosa (22.7), Baca (20.5), Bent (32.4), Costilla (26.0), Crowley (48.1), Huerfano (22.0), Otero (23.9), Prowers (21.0), and Saguache (29.7) Counties. These counties in particular may be adversely affected if road or bridge closures occur.

## 3.4.2.2 Alternative 2: Replacement

During the construction period this alternative may provide some short term benefits by providing construction jobs and a multiple effect of increased expenditures in the local economy. There may be minor effects to populations during construction periods due to road detours but these are not expected to be significant.

Efforts would be made during any construction to minimize short-term disruption to the local transportation system. Low income and minority populations may actually benefit during the construction process through the provision of construction jobs and multiplier effects of expenditures in the local economy. Any adverse impacts to low income or minority populations are expected to be short-term and not significant.

#### 3.4.2.3 Alternative 3: Relocation

The original road, trail and/or bridge would be removed or abandoned. Construction of new road segments that are longer than the existing roadway could permanently increase travel distances and time. Extended travel distances and time increases fuel consumption due to longer commutes, and additional energy consumption associated with construction activities. In other cases, this alternative may also provide a shorter or modernized roadway and/or bridge which could reduce travel times and fuel consumption due to shorter commutes. In either case, however, these impacts are not expected to be significant, because the road relocations are expected to be located within the vicinity of the existing transportation corridor.

During the construction period this alternative may provide some short term benefits by providing construction jobs and a multiple effect of increased expenditures in the local economy.

In addition, this alternative would potentially impact agricultural production if construction of new roads requires acquiring farmland and converting it into a permanent roadway. Agricultural land conversions may adversely impact low income and minority population, if done at a significant scale. It is not anticipated that the amount of land required for road or trail relocations would be significant.

Road relocations are expected to be located in relatively close proximity to existing routes and maintain reasonable access to private properties.

#### 3.4.2.4 Alternative 4: New Structure Design

Under this alternative impacts are expected to be the same as for Alternative 2.

#### 3.4.2.5 Alternative 5: Alternate Route

This alternative would change the roadway network and would alter traffic patterns and volumes. Rerouting traffic may cause minor impacts that could affect timely access to medical services and access by emergency vehicles into residences. Extended travel distances and time may increase fuel consumption due to longer commutes. However, alternate routes are expected to be located in relatively close proximity to existing routes and maintain reasonable access to private properties.

This alternative is not likely to cause adverse human health and environmental effects on the population in the project area or otherwise disproportionately affect minority or low-income populations or children.

## 3.5 Air Quality

#### 3.5.1 Affected Environment

Colorado is currently in attainment or maintenance for air quality with the exception of the Denver-Boulder-Greeley-Ft. Collins-Loveland area which is listed as in nonattainment for 8-hour ozone under the National Ambient Air Quality Standards.

#### 3.5.2 Environmental Consequences

#### 3.5.2.1 Alternative 1: No Action

Under the No Action Alternative, areas near impassible roads may experience a reduction in localized vehicle emissions, while other areas may experience an increase due to re-routed traffic. Overall there may be an increase in vehicle emissions compared to pre-disaster conditions as detour routes are likely to be longer that the routes they replace.

#### 3.5.2.2 Alternative 2: Replacement

Construction of roadways and bridges, etc. may include pre-cast concrete and some poured in place concrete. During construction there may be temporary increases in equipment exhaust emissions and fugitive dust. However, the temporary increase in equipment exhaust is expected to be negligible as long as the equipment is well maintained and idling is minimized. Asphalt

paving emits volatile organic compounds (precursors to ozone) as it cures, but this is also expected to be negligible. All necessary best management practices (BMP) would be taken to minimize fugitive dust emissions created during construction activities. Any complaints that may arise are to be dealt with in an efficient and effective manner.

If fugitive dust were to become a problem it can be mitigated by periodic watering of active construction areas, particularly areas close to any nearby sensitive receptors (e.g., hospitals, senior citizen homes, schools). Impacts from fugitive dust are anticipated to be short-term and negligible.

Where removal of an existing roadway, damaged bridge or other facility is required there would be some short term increase in fugitive dust and vehicular emissions. Mitigation of fugitive dust, if necessary can be accomplished by periodic watering of the demolition site.

A land development permit may be required from Colorado Department of Public Health and Environment (CDPHE) Air Pollution Control Division. Projects that last less than 6 months and disturb less than 25 acres do not require a permit. Generator engines in place for more than one year would require a permit, though most projects should not require a permit.

After construction there would be no change in air quality as this alternative would not change the length of the roadway, and therefore would not change the amount of vehicle emissions.

#### 3.5.2.3 Alternative 3: Relocation

Generally the impacts to air quality from this alternative would be similar to those described for Alternative 2. Although the length of the roadway may either increase or decrease slightly, changing the amount of vehicle emissions, this change is expected to be minor.

#### 3.5.2.4 Alternative 4: New Structure Design

The impacts to air quality from this alternative would be similar to those described for Alternative 2.

#### 3.5.2.6 Alternative 5: Alternate Route

Generally, the impacts to air quality from this alternative would be similar to those described for Alternative 2. Although the length of the route may either increase or decrease, changing the amount of vehicle emissions, because the alternate route would generally be nearby this change is expected to be minor.

#### 3.6 Noise

#### 3.6.1 Affected Environment

Sounds that disrupt normal activities or otherwise diminish the quality of the environment are designated as noise. Noise events that occur during the night (9 p.m. to 7 a.m.) are generally considered more annoying than those that occur during normal waking hours (7 a.m. to 9 p.m.).

Noise events in the project vicinity are associated with climatic conditions (e.g., wind, thunder), transportation noise (e.g., traffic on roads, airplanes), and "life sounds" (e.g., people talking, children playing).

#### 3.6.2 Environmental Consequences

#### 3.6.2.1 Alternative 1: No action

Under this alternative roadways and bridges, etc. would continue to be damaged due to flooding. This would result in a natural shift in transportation patterns. Transportation noise along other roadway segments within the County may increase under this alternative due to increasing traffic on alternate roadways. Noise in the immediate area would decrease as inundated roads and bridges are abandoned. Overall noise levels in the immediate area may also decrease due to some migration of residents from the region. The noise as existing roads absorbed the increased traffic may increase for persons who live near the alternate routes. However, noise impacts are not expected to be significant.

## 3.6.2.2 Alternative 2: Replacement

The replacement of roadways and bridges, etc. is anticipated to carry a similar noise level to that which it had at pre-disaster damage levels. Noise from construction activities may have short term adverse effects on persons who live near the construction area. Noise levels can be minimized by ensuring that construction equipment is equipped with a recommended muffler in good working order. Noise impacts on residences can also be minimized by ensuring that construction activities are not conducted during early morning or late evening hours. Noise levels of construction equipment at the distance in which affected parties would likely be located will not be of a volume or duration deemed to be significant.

#### 3.6.2.3 Alternative 3: Relocation

This alternative could introduce traffic noise to areas that previously were not affected by traffic noise. FHWA funded projects would require a noise analysis per 23 CFR Part 772 to determine the noise impacts. Projects would be designed in a manner that would avoid significant noise impacts

#### 3.6.2.4 Alternative 4: New Structure Design

Impacts under this alternative would be similar to those described in Alternative 2. Noise impacts are expected to be short in duration and not significant.

#### 3.6.2.5 Alternative 5: Alternate Route

No short term noise impacts would occur from construction activities under this alternative at the original location. Short term construction impacts may occur along the alternate route if the roadway needs upgrading or improvements. Transportation noise along other roadway segments within the county may increase under this alternative due to increasing traffic on alternate roadways. The noise of traffic on existing roads that absorb the re-routed traffic may increase for persons who live near the alternate routes. However, noise impacts of light traffic or automobiles more than 100 feet (30 meters) from residence are not expected to be significant. FHWA funded projects may require a noise analysis per 23 CFR Part 772 to determine the noise impacts.

#### 3.7 Public Services and Utilities

#### 3.7.1 Affected Environment

Utility lines often cross or run along roads, either overhead or underground, and may be repaired, replaced or relocated in concert with linear transportation projects. Public services and utilities include:

- Fire protection
- Law Enforcement
- Emergency Medical Services
- Schools
- Water
- Wastewater
- Sanitation
- Solid waste disposal
- Stormwater drainage
- Electric utilities
- Natural gas
- Telephone/Telecommunications

## **3.7.2** Environmental Consequences

#### 3.7.2.1 Alternative 1: No Action

This alternative does not include any FEMA action. Alternative 1 does have the potential to affect public services and utilities because flood waters, debris, or other obstructions would continue to damage or obstruct roads and bridges, etc. which would adversely impact the ability of existing utilities to provide service. Fire, emergency, law enforcement, and school services would be delayed as a result of continued inaccessibility of the route due to closed roads or bridges. Depending on the length of detour required these services could be significantly impacted. In addition, utility repair crews may not be able to reach damaged utility lines, resulting in lengthy service outages.

#### 3.7.2.2 Alternative 2: Replacement

During construction, delays in fire, emergency, law enforcement and school services would continue, but these would be short term impacts. Once replacement is completed public services would be restored to pre-disaster levels. Utilities that cross or run along roads may be temporarily interrupted during construction, but this would be a short-term impact. No long term impacts would occur under this alternative.

#### 3.7.2.3 Alternative 3: Relocation

This alternative could impact utilities due to roads and bridges being abandoned. Relocation of utilities may be required to maintain service. Relocations could produce short term disruptions to customers. Fire, emergency, law enforcement, and school services would not be significantly affected as the route is not anticipated to be significantly longer than the routes pre-disaster function and capacity.

## 3.7.2.4 Alternative 4: New Structure Design

Impacts to utilities and public services under this alternative would be similar to those described in Alternative 2.

#### 3.7.2.5Alternative 5: Alternate Route

Fire, emergency, law enforcement, and school services may be delayed as a result of rerouting traffic onto alternate routes. Depending on the increase in the length of the route, these services could be significantly impacted. Impacts to utilities under this alternative would be similar to those described in Alternative 3.

#### 3.8 Water Resources

#### 3.8.1 Affected Environment

Colorado has more than 105,344 river miles and more than 249,787 lake acres. There are seven major river basins in Colorado: the Arkansas, Rio Grande, San Juan, Colorado, Green, Platte and Republican. Four major river systems – the Platte, Colorado, Arkansas, and Rio Grande – originate within the mountains of Colorado. These systems drain fully one-third of the landmass of the lower 48 states.

Colorado is divided into eight ground water regions: Kiowa-Bijou, Southern High Plains, Upper Black Squirrel Creek, Lost Creek, Camp Creek, Upper Big Sandy, Upper Crow Creek, and Northern High Plains. Groundwater provides 18% of public water supply and 85% of agricultural water supply in Colorado. 2,780,000 acre-feet of ground water are used annually in Colorado.

There are nine principle aquifers within the state that are categorized as follows: unconsolidated Quaternary age alluvial aquifers associated with the major river systems; poorly consolidated or unconsolidated sediments; consolidated sedimentary rock aquifers; and volcanic and crystalline rock aquifers.

The South Platte River basin drains an 18,924 square mile area. The Arkansas River basin drains a 28,273 square mile area. The Colorado River basin watershed encompasses an area of approximately 9,830 square miles. The Colorado portion of the drainage basin encompasses an area of approximately 6,765 square miles. The White River basin drains approximately 3,770 square miles. The Gunnison River basin of southwestern Colorado encompasses approximately 8,000 square miles. The Republican/ Arikaree River basin in eastern Colorado encompasses an area of 8,775 square miles. The San Juan River encompasses about 26,000 square miles of Colorado, New Mexico, and Arizona. The Dolores River basin encompasses an area of just over 5,300 square miles.

Around 80 percent of the state's population lives on the Eastern Slope of Colorado between Fort Collins and Pueblo, but about 80 % of Colorado's precipitation falls on the Western Slope.

Sixty-three percent of Colorado's 4.3 million residents obtain at least part of their water from areas west of the Continental Divide via natural channels and a vast network of heavily regulated

artificial conveyances such as tunnels, ditches, aqueducts, pipelines, and canals. These same conveyances also provide water for agriculture, industry and hydropower.

Roads and other transportation systems have historically followed rivers and many river channels have been modified to support these systems. Many of these modifications have contributed to degradation of the natural functions of rivers, streams, floodplains and wetlands. Implementation of mitigation measures (such as the use of bioengineering) to slow or even reverse this degradation of water resources is required under a number of federal, tribal, state and local regulations and permits.

#### 3.8.1.1Wild and Scenic Rivers

Colorado has one river classified a wild and scenic river under the National Wild and Scenic River System (16 U.S.C. 1271 et seq.) designation: Cache La Poudre River with 30 miles designated as Wild and 46 miles as Recreational.

#### 3.8.1.2 Floodplains

Executive Order (EO) 11988 requires federal agencies to consider the effect of their actions on the floodplain, evaluate alternatives to taking action in the floodplain and to provide opportunity for public comment if there is no practicable alternative. Colorado has 245 participating and 16 non-participating entities in the National Flood Insurance Program (NFIP). Under requirements established in 44 CFR Section 60.3, participating communities shall require permits for all development, including **temporary** development, in the Special Flood Hazard Areas (SFHA). Development is defined as "any man-made change to improved and unimproved real estate, including but not limited to buildings or other structures, mining, dredging, filling, grading, paving, excavation or drilling operations or storage of equipment or materials." Itincludes both permanent and **temporary** actions related to stream crossings and conveyance structures (public and private), sediment removal, channel restoration or relocation, etc. Effective January 14, 2011, the State of Colorado adopted the enhanced Colorado Floodplain Damage Prevention Ordinance, which requires higher standards for floodplain management. These standards are intended to prevent loss of life and property, as well as economic and social hardships that result from flooding. The Ordinance is available at:

http://cwcb.state.co.us/water-management/flood/documents/comodelordinance 12 7 12.pdf.

#### **3.8.1.3** *Wetlands*

EO 11990 requires federal agencies minimize the destruction, loss or degradation of wetlands and to preserve and enhance the natural and beneficial values of wetlands. To meet these objectives, the EO requires federal agencies, in planning their actions, to consider alternatives to wetland sites and limit potential damage if an activity affecting a wetland cannot be avoided. Colorado has lost approximately half of its naturally occurring wetlands since settlement. Wetlands provide flood control, recharge groundwater, stabilize stream flows, improve water quality, and provide habitat for wildlife; however, these positive attributes have not always been recognized. The Federal Clean Water Act (CWA) requires that impacts to wetlands be avoided, then minimized, and finally mitigated if no practicable alternative exists for some wetland filling projects. Nevertheless wetlands continue to be impacted and lost as roads are expanded; land is developed and due to cumulative impacts from numerous activities such as draining, changes in land management and landowner preference for open water ponds.

#### 3.8.2 Environmental Consequences

#### 3.8.2.1 Alternative 1: No Action

In the no action alternative, the road, bridge and/or trail would not be repaired, leaving the facility impassable. No work would occur in water, thus there would be no direct impact to water due to project work. However, sedimentation from erosion may increase if banks are left unrepaired. Damaged structures may cause a flow impediment, potentially causing significant impacts to stream and floodplain hydraulics and function.

#### 3.8.2.2 Alternative 2: Replacement

Existing roads, trails and bridges may be expanded within the existing ROW. Fill material may be needed around bridge piers and supports thus impacting waters of the U.S. Discharge into surface water may provide a temporary alteration of surface water quality including but not limited to temperature, dissolved oxygen or turbidity. Any permanent alteration must be in compliance with Section 402 of the Clean Water Act. Coordination with CDPHE may be required.

The design of highway drainage features requires a hydrologic analysis to determine the magnitude and frequency of flows and a hydraulic analysis to locate and size drainage facilities. During construction FEMA would mitigate impacts by requiring the applicant to apply BMPs to reduce sediment and fill material from entering the water. The applicant may also be required to obtain a Section 404 permit from the U. S. Army Corps of Engineers (USACE) and a Section 401 Water Quality Certification permit from CDPHE Water Quality Control Division or the Environmental Protection Agency (EPA). The applicant may be required to obtain a CDPS discharge permit for stormwater associated with construction activities. Discharges of ground water or surface water encountered during excavation or work in wet areas would require a CDPS discharge permit (e.g., a Construction Dewatering permit). The applicant is responsible for complying with any conditions outlined within these permits.

Because bridges are location-dependent and usually located within a floodplain, the scope of work of this alternative may have some impacts to the floodplain. Construction of the bridge and associated road approaches may result in alteration of the course or magnitude of floodwater. Expanding the bridges will take more of the structure out of the floodplain and reduce impediments and upstream flooding. Road and trail repair and other changes within floodplains may also have some impact. If changes to the roads or bridges, etc. are anticipated to impact the floodplain/floodway, FEMA projects will initiate the Eight-step Process as outlined in 44 CFR Part 9 to determine if the project poses a significant impact. A hydrology and hydraulics report may be required to evaluate changes to stream hydraulics in detail. Compliance with local floodplain ordinances will also be required.

While this alternative is not expected to significantly impact wetlands because actions are limited to existing roadways, etc., certain sites could result in some fill being placed in a wetland. Wetland boundaries would be determined in accordance with the latest regulatory guidance from the USACE for jurisdictional wetlands or the United States Fish and Wildlife Service (USFWS) for non-jurisdictional wetlands. In these situations FEMA projects would implement the Eightstep Process to evaluate effects. FHWA projects would prepare a wetland finding as necessary. This alternative would have little if any impact on increasing impervious surfaces, reduce

groundwater recharge, and adversely affect water quality through the transmission of sediment, debris, oils, and hazardous substances into surface waters. During construction the Agencies would mitigate these impacts by requiring the applicant to apply BMPs to reduce transport of sediment, debris, oils, concrete waste and hazardous substances into wetlands or waterways.

For any work completed within the designated section of the Cache La Poudre River that is listed wild or recreational the Agencies would confer with the regulatory agency overseeing that section.

The results of the analyses and consultation discussed above would be documented in a memorandum to this PEA or in a SEA.

#### 3.8.2.3Alternative 3: Relocation

The types of impacts generated by this alternative would be similar to those described for Alternative 2, but the magnitude of the impacts may be different

#### 3.8.2.4 Alternative 4: New Structure Design

The types of impacts generated by this alternative would be similar to those described for Alternative 2, but the magnitude of the impacts may be different.

#### 3.8.2.5 Alternative 5: Alternate Route

Improvement to existing roads should have minimal impacts to waters of the US. The impacts would be similar to Alternative 2, but the magnitude may be different.

## 3.9 Biological Resources

#### 3.9.1 Affected Environment

Biological resources include native or naturalized plants and animals and the habitats (e.g., wetlands, forests, and grasslands) in which they exist. Protected and sensitive biological resources include federally listed (endangered or threatened), proposed, and candidate species designated by the USFWS. Sensitive habitats include those areas designated by the USFWS as critical habitat protected by the Endangered Species Act (ESA) and sensitive ecological areas as designated by state or Federal rulings. Sensitive habitats also include wetlands, plant communities that are unusual or of limited distribution, and important seasonal use areas for wildlife (e.g., migration routes, breeding areas, crucial summer and winter habitats).

Many of the same modifications described in Section 3.8.1 have also contributed to degradation of the biological resources living in and around rivers, streams, floodplains and wetlands. Implementation of mitigation measures (such as retaining large woody debris for use as bioengineering where possible) to slow or even reverse this degradation is necessary to avoid unintended damage to sensitive species and habitat.

#### 3.9.1.1 Vegetation

Colorado contains parts of six major eco-regions and is divided into approximately 60 ecosystems (Table 4). The most prominent is the Southern Rockies, which occupies most of the state's central and western portions and the Great Plains-Palouse Dry Steppe in the eastern half of

the state. Other eco-regions include the Intermountain Semi-Desert and Desert, the Nevada-Utah Mountains and the Colorado Plateau. Forests are found in all eco-regions of the state, but the Southern Rockies contain the most forested area and the greatest variety of forest types.

Many ecosystems in North America have evolved with fire as a natural and necessary contributor to habitat vitality and renewal. Many plant species in naturally fire-affected environments require fire to germinate. Natural wildland fuels and fuel patterns have been displaced or changed by the planting, cultivating and production of crops and the grazing of domestic livestock.

**Table 2: Colorado ecosystems** 

Central Mixedgrass Prairie	Colorado Plateau Blackbrush-Mormon-tea Shrubland
Colorado Plateau Hanging Garden	Colorado Plateau Mixed Bedrock Canyon and Tableland
Colorado Plateau Mixed Low Sagebrush Shrubland	Colorado Plateau Pinyon-Juniper Shrubland
Colorado Plateau Pinyon-Juniper Woodland	Inter-Mountain Basins Active and Stabilized Dunes
Inter-Mountain Basins Aspen-Mixed Conifer Forest and Woodland	Inter-Mountain Basins Big Sagebrush Shrubland
Inter-Mountain Basins Big Sagebrush Steppe	Inter-Mountain Basins Greasewood Flat
Inter-Mountain Basins Interdunal Swale Wetland	Inter-Mountain Basins Juniper Savanna
Inter-Mountain Basins Mat Saltbush Shrubland	Inter-Mountain Basins Mixed Salt Desert Scrub
Inter-Mountain Basins Montane Sagebrush Steppe	Inter-Mountain Basins Mountain Mahogany Woodland and Shrubland
Inter-Mountain Basins Playa	Inter-Mountain Basins Semi-Desert Grassland
Inter-Mountain Basins Semi-Desert Shrub-Steppe	Inter-Mountain Basins Shale Badland
Inter-Mountain Basins Wash	North American Alpine Ice Field
North American Arid West Emergent Marsh	Northern Rocky Mountain Avalanche Chute Shrubland
Rocky Mountain Alpine Bedrock and Scree	Rocky Mountain Alpine Dwarf-Shrubland
Rocky Mountain Alpine Fell-Field	Rocky Mountain Alpine-Montane Wet Meadow
Rocky Mountain Aspen Forest and Woodland	Rocky Mountain Cliff, Canyon and Massive Bedrock
Rocky Mountain Dry Tundra	Rocky Mountain Dry-Mesic and Mesic Montane Mixed Conifer Forest and Woodland
Rocky Mountain Foothill Limber Pine-Juniper Woodland	Rocky Mountain Gambel Oak-Mixed Montane Shrubland
Rocky Mountain Lodgepole Pine Forest	Rocky Mountain Lower Montane Riparian Woodland and Shrubland
Rocky Mountain Lower Montane-Foothill Shrubland	Rocky Mountain Ponderosa Pine Savanna
Rocky Mountain Subalpine Dry-Mesic and Mesic Spruce-Fir Forest and Woodland	Rocky Mountain Subalpine Mesic Meadow
Rocky Mountain Subalpine-Montane Fen	Rocky Mountain Subalpine-Montane Limber- Bristlecone Pine Woodland
Rocky Mountain Subalpine-Montane Riparian Shrubland	Rocky Mountain Subalpine-Montane Riparian Woodland
Southern Rocky Mountain Juniper Woodland and Savanna	Southern Rocky Mountain Montane-Subalpine Grassland
Southern Rocky Mountain Pinyon-Juniper Woodland	Southern Rocky Mountain Ponderosa Pine Woodland
Southwestern Great Plains Canyon	Western Great Plains Cliff, Outcrop, and Shale Barren
Western Great Plains Closed Depression Wetland	Western Great Plains Big River Floodplain
Western Great Plains Foothill and Piedmont	Western Great Plains Riparian Woodland, Shrubland

Grassland	and Herbaceous
Western Great Plains Saline Depression	Western Great Plains Sand Prairie
Western Great Plains Sandhill Shrubland	Western Great Plains Shortgrass Prairie
Western Great Plains Tallgrass Prairie	Wyoming Basins Low Sagebrush Shrubland

#### **3.9.1.2** Wildlife

Colorado hosts about 750 species of fish, mammals, birds, reptiles, and amphibians. Big game hunted in Colorado includes black bear, deer, elk, pronghorn, moose, bighorn sheep, mountain goat, mountain lion and turkey. Smaller game species hunted include sharp-tailed grouse, prairie chickens, sage grouse, mountain grouse, ptarmigan, rabbit, squirrel, prairie dog, and pheasants. Hunted waterfowl includes ducks, geese, and swans. Bobcat, raccoon, coyote, otter, beaver, and swift fox are trapped.

Across the state, Colorado Parks and Wildlife (CPW) manages more than 348 State Wildlife Areas, totaling more than 684,252 acres. In addition, CPW leases approximately 550,000 acres of State Trust Lands. CPW also manages fifteen properties that house State Fish Units - hatcheries or fish rearing operations.

## 3.9.1.3 Protected Species

There are 50 species listed as Endangered (E), Threatened (T), Candidate (C), or Proposed (P) (see Table 3) by the USFWS under ESA that historically occurred, occur or may potentially occur within Colorado. Five of these species, Preble's Meadow Jumping Mouse, Mexican Spotted Owl, Southwestern Willow Flycatcher, Colorado Pikeminnow, and Razorback Sucker have designated critical habitat in Colorado. Critical habitat designations have also been included with the proposed listings for the New Mexico Meadow Jumping Mouse, Gunnison Sage-grouse, Yellow-billed Cuckoo, White River beardtongue, and Graham beardtongue.

Out of nearly 750 fish and wildlife species in Colorado, 74 are listed as species in need of conservation and protected by CPW.

Table 3. Threatened, Endangered and Candidate Species in Colorado.

Common Name	Scientific Name	Federal Status	Habitat Requirements/Notes
Arapahoe Snowfly	Capnia Arapahoe	С	Typically found in cold, clean, well-oxygenated streams and rivers.
Arkansas darter	Etheostoma cragini	С	Prefers shallow, clear, cool water, sand or silt bottom streams with spring- fed pools and abundant rooted aquatic vegetation. During late summer low- water periods when streams may become intermittent, Arkansas darter populations in Colorado persist in large, deep pools.
Black footed Ferret	Mustela nigripes	Е	Most of this species has been block-cleared in Colorado.
Bonytail chub	Gila elegans	Е	Large, fast-flowing waterways of the Colorado River system.
Canada lynx	Lynx canadensis	Т	Dense subalpine forest, willow corridors along mountain streams, avalanche chutes. Occurs at elevations between 8,000 and 14,000 feet.
Clay-loving wild buckwheat	Eriogonum pelinophilum	Е	Endemic to the rolling clay (adobe) hills and flats immediately adjacent to the communities of Delta and Montrose, Colorado

Common Name	Scientific Name	Federal Status	Habitat Requirements/Notes
Colorado Butterfly plant	Gaura neomexicana var. coloradensis	Т	Moist areas of floodplains
Colorado hookless Cactus	Sclerocactus glaucus	T	Exposed stretches of gravelly clay, including alluvial benches above floodplains and on mesa slopes
Colorado pikeminnow	Ptychocheilus lucius	Е	Swift flowing muddy rivers with quiet, warm backwaters.
DeBeque Phacelia	Phacelia submutica	Т	Grows on barren patches of shrink-swell clay of the Wasatch Formation at about 5,000 to 6,200 feet elevation in the southern Piceance Basin oil and gas fields of Mesa and Garfield Counties, western Colorado.
Dudley Bluffs Bladderpod	Lesquerella congesta	T	Barren white outcrops exposed along drainages by erosion from downcutting of streams in the Picaence Basin in Rio Blanco County, Colorado
Dudley Bluffs Twinpod	Physaria obcordata	Т	Steep side slopes of barren white outcrops exposed along drainages by erosion from down cutting of streams in the Picaence Basin in Rio Blanco County, Colorado.
Graham beardtongue	Penstemon grahamii	P	Restricted to calcareous soils derived from oil shale barrens
Gray Wolf	Canis lupus	Е	USFWS does not consult on the gray wolf as they consider it not to occur in Colorado.
Greater sage-grouse	Centrocercus urophasianus	С	Sagebrush ecosystem, usually inhabiting sagebrush-grassland or juniper sagebrush-grassland communities. Meadows surrounded by sagebrush may be used as feeding grounds.
Greenback Cutthroat Trout	Oncorhynchus clarki stomias	Т	South Platte basin
Grizzly Bear	Ursus arctos horribilis	Т	USFWS does not consult on the grizzly bear as they consider it not to occur in Colorado.
Gunnison Sage-grouse	Centrocercus minimus	Р	Require a variety of habitats such as large expanses of sagebrush with a diversity of grasses and forbs and healthy wetland and riparian ecosystems. It requires sagebrush for cover and fall and winter food.
Humpback chub	Gila cypha	Е	Deep, fast-moving, turbid waters often associated with large boulders and steep cliffs
Knowlton's Cactus	Pediocactus knowltonii	Е	On rolling, gravelly hills in a piñon-juniper-sagebrush community at about 1,900 m (6,200-6,300 ft).
Least tern*	Sterna antillarum	Е	Bare sand and gravel bars along rivers and waste sand piles along several rivers in Nebraska.
Lesser prairie-chicken	Tympanuchus pallidicinctus	Р	Found throughout short- and mid-grass prairies
Mancos Milk-vetch	Astragalus humillimus	Е	Cracks or eroded depressions on sandstone rimrock ledges and mesa tops
Mesa Verde Cactus	Sclerocactus mesae- verdae	T	Sparsely vegetated low rolling clay hills formed from the Mancos or Fruitland shale formations at 1,500-1,700 m (4,900-5,500 feet)
Mexican Spotted Owl	Strix occidentalis lucida	Т	Old-growth forests in western North America, where it nests in tree holes, old bird of prey nests, or rock crevices
New Mexico meadow jumping mouse	Zapus hudsonius luteus)	Р	Lives only along the banks of southwestern streams.
North America wolverine	Gulo gulo luscus	Р	Wolverines do not appear to specialize on specific vegetation or geological habitat aspects, but instead select areas that are cold and receive enough winter precipitation to reliably maintain deep persistent snow late into the warm season

Common Name	Scientific Name	Federal Status	Habitat Requirements/Notes
North Park Phacelia	Phacelia formosula	E	Ravines and bare slopes of eroding rock originating from the Coalmont Formation.
Osterhout milkvetch	Astragalus osterhoutii	Е	Grows in high-selenium soils
Pagosa Skyrocket	Ipomopsis polyantha	Е	Grows on weathered Mancos Shale outcrops at about 7,000 feet elevation in the vicinity of Pagosa Springs in southwestern Colorado
Pallid sturgeon*	Scaphirhynchus albus	T	Pallid sturgeons evolved and adapted to living close to the bottom of large, silty rivers with natural a hydrograph. Their preferred habitat has a diversity of depths and velocities formed by braided channels, sand bars, sand flats and gravel bars.
Parachute beardtongue	Penstemon debilis	T	Only on oil shale outcrops on the Roan Plateau escarpment in Garfield County, Colorado.
Pawnee Montane Skipper	Hesperia leonardus montana	T	Only in the South Platte Canyon River drainage system in Colorado, in portions of Jefferson, Douglas, Teller, and Park Counties
Penland alpine fen Mustard	Eutrema penlandii	T	Limestone outcrops in the Hoosier Ridge and Hoosier Pass areas of Summit County
Penland Beardtongue	Penstemon penlandii	Е	Alkaline shale that weathers into barren clay containing selenium
Piping plover*	Charadrius melodus	T	Bare sand and gravel bars along rivers and waste sand piles along several rivers in Nebraska.
Preble's Meadow Jumping Mouse	Zapus hudsonius preblei	T	Heavily vegetated riparian habitats.
Razorback sucker	Xyrauchen texanus	Е	Deep, clear to turbid waters of large rivers and some reservoirs over mud, sand, or gravel.
Rio Grande Cutthroat trout	Oncorhynchus clarkii virginalis	С	Rapidly flowing water. Backwaters or banks adjacent to fast waters provide holding areas during the day. These suckers move to swifter water at night.
Schmoll milk-vetch	Astragalus schmolliae	С	Found primarily growing in red loess on mesa tops in old growth. pinyon-juniper woodlands between 6,500 and 7,500 feet in elevation.
skiff milkvetch	Astragalus microcymbus	С	Found on sparsely vegetated slopes within open sagebrush habitat.
Sleeping Ute milkvetch	Astragalus tortipes	С	This species is found only on the lower slopes of Sleeping Ute Mountain and grows in gravels over Mancos shale.
Southwestern Willow Flycatcher	Empidonax traillii extimus	Е	Dense riparian tree and shrub communities associated with rivers, swamps, and other wetlands including lakes and reservoirs. In most instances, the dense vegetation occurs within the first 10 to 13 feet above ground.
Uncompangre Fritillary Butterfly	Boloria acrocnema	Е	Patches of snow willow in alpine meadows at elevations above the tree line
Ute Ladies'-tresses	Spiranthes diluvialis	T	Along riparian edges, gravel bars, old oxbows, high flow channels, and moist to wet meadows along perennial streams. Stable wetland and seepy areas associated with old landscape features within historical floodplains of major rivers. It also is found in wetland and seepy areas near freshwater lakes or springs.
Western Prairie Fringed Orchid*	Platanthera praeclara	T	Occur most often in mesic to wet unplowed tallgrass prairies and meadows but have been found in old fields and roadside ditches
White River beardtongue	Penstemon scariosus albifluvis	P	Grows on raw shale barrens and oil shale barrens. Soils are xeric, calcareous, fine-textured, whitish or reddish clays overlain by a white shale chips and channers.

Common Name	Scientific Name	Federal Status	
Whooping crane*	Grus americana	E	Mid-river sandbars and wet meadows along the Platte River in Nebraska. This species does not occur in CO, but occurs downstream and is affected by water depletions.
Yellow-Billed Cuckoo	Coccyzus americanus	С	Prefer open woodlands with clearings and a dense shrub layer. They are often found in woodlands near streams, rivers or lakes.

<sup>\*</sup> Water depletions in the North Platte, South Platte and Laramie River Basins may affect the species and/or critical habitat associated with the Platte River in Nebraska.

ENDANGERED (E) - Any species that is in danger of extinction throughout all or a significant portion of its range.

THREATENED (T) - Any species that is likely to become an endangered species within the foreseeable future throughout all or a significant portion of its range.

PROPOSED (P) – Any species of that is proposed in the Federal Register to be listed under section 4 of the Act.

CANDIDATE (C) - Those taxa for which the Service has sufficient information on biological status and threats to propose to list them as threatened or endangered. We encourage their consideration in environmental planning and partnerships, however, none of the substantive or procedural provisions of the Act apply to candidate species

For projects on USFS or BLM land the Agencies will coordinate with the land management agencies to determine if there are other species of concern.

#### 3.9.2 Environmental Consequences

#### 3.9.2.1 Alternative 1: No Action

Under the No Action Alternative, no localized or regional effects to threatened or endangered species are expected. This alternative does not include any Federal action. Therefore, the Agencies would not be required to consult with USFWS to comply with the ESA, Migratory Bird Treaty Act (MBTA), Fish and Wildlife Coordination Act (FWCA), or state laws. A damaged decaying roadway, bridge or other structure left in the stream may cause a flow impediment, potentially causing significant impacts to stream and floodplain hydraulics and function which would have negative impacts to fish habitat and passage.

#### 3.9.2.2 Alternative 2: Replacement

The actions under this alternative may have the potential to affect sensitive biological resources, natural waterways or wetlands due to construction activities; a review of available information on the potential for species and critical habitat occurrence in the area will be conducted. This alternative consists of performing work on roads and bridges, etc. in existing alignments. If the project includes extension of a bridge, this may remove the structure from the waterway. This would improve the habitat of the stream by restoring a more natural waterway, and reduce impacts to species. Embankment work and in-water work may occur. This work would require a Senate Bill (SB) 40 permit from CPW for impacts to riparian areas.

Because migratory birds nest on many substrates (e.g., ground, shrubs, trees, bridges, box culverts), should the proposed work occur during the breeding season (April 1<sup>st</sup> to August 31st), the USFWS recommends: the required cutting of trees or shrubs occur between September 1st and March 31<sup>st</sup> to remove potential nesting surfaces prior to project commencement; the removal of swallow nests as they are built, but prior to egg laying, from the bridge structures that are to be removed; and/or netting of the affected bridge structures or other means to prevent swallow nesting prior to the breeding season.

The Agencies will review the project and make a determination of effect. If the Agencies determine that the project has the potential to affect sensitive biological resources such as threatened and endangered (T&E) species and/or their critical habitat or migratory birds it will initiate the review process under Section 7 of the ESA, MBTA, or FWCA, the results of this consultation with USFWS would be documented in a addendum to this PEA or in a SEA.

#### 3.9.2.3 Alternative 3: Relocation

This alternative is expected to have effects similar to that discussed under Alternative 2 and will be treated the same.

#### 3.9.2.4 Alternative 4: New Structure Design

This alternative is expected to have effects similar to that discussed under Alternative 2 and will be treated the same.

#### 3.9.2.65Alternative 5: Alternate Route

This alternative consists of performing work on existing roadways. If improvements are needed on the alternative routes to accommodate increased traffic, this alternative is expected to have effects similar to that discussed under Alternative 2 and will be treated the same. Otherwise, the actions under this alternative are not expected to affect sensitive biological resources.

#### 3.10 Cultural Resources

#### 3.10.1 Affected Environment

To preserve historical and archaeological sites in the United States of America the National Historic Preservation Act (NHPA) was established in 1966. The act created the National Register of Historic Places (Register), the list of National Historic Landmarks, and the State Historic Preservation Offices (SHPO).

The National Register of Historic Places is the Nation's official list of cultural resources worthy of preservation and is part of a national program to coordinate and support public and private efforts to identify, evaluate, and protect our historic and archeological resources. Properties listed in the Register include districts, sites, buildings, structures, and objects that are significant in American history, architecture, archeology, engineering, and culture. To be eligible for listing, a property must meet one of four eligibility criteria and have sufficient integrity.

Colorado has a rich cultural history. Throughout the state Native Americans have left petroglyphs, abandoned villages, and many other items from their life and travels through the state. Spanish explorers, trappers and hunters, and gold miners made their way to the state and settled in Colorado. Westward expansion brought European settlers to the area, for mining, ranching and farming. Colorado has over 1500 listings on the National Register.

Colorado has six roads and 61 bridges listed on the National Register. CDOT has information on the bridges on the State Highway system that are eligible for listing in the Register. Off the State Highway system, there are many bridges over 50 years old that are eligible or have not been evaluated for listing.

All actions must follow the process outlined in Section 106 of the National Historic Preservation Act and implemented under 36 CFR Part 800.

## 3.10.2 Environmental Consequences

#### 3.10.2.1 Alternative 1: No Action

The No Action Alternative does not include construction, and thus no new direct impacts to historic resources from construction would occur. A historic bridge, roadway or trail may be abandoned and fall into disrepair.

#### 3.10.2.2 Alternative 2: Replacement

This alternative has the potential to affect historic or cultural resources. Destruction or alteration of any site, structure or object of prehistoric or paleontological importance may occur during construction. Physical change could affect unique cultural values. There could be effects on existing religious or sacred uses of a site or area. Bridges may be of cultural significance or archeological resources may be present. For non-tribal lands FEMA will determine if a project meets the programmatic allowances. If so, FEMA would consider the project to be in compliance with Section 106 of NHPA and no further review would occur. If a project does not fall within an allowance, FEMA will make a determination of affect and consult with SHPO. For FHWA projects, FHWA will follow the standard Section 106 consultation process. Additional archaeological surveys of ground disturbing activities may be required depending on consultation with Tribal Historic Preservation Office (THPO) and SHPO.

For tribal lands, the Agencies will work with the THPO to develop a meaningful determination of effect within the context of tribal cultural resource interests.

#### 3.10.2.3 Alternative 3: Relocation

Impacts are similar to those listed under Alternative 2.

#### 3.10.2.4 Alternative 4: New Structure Design

Impacts are similar to those listed under Alternative 2.

#### 3.10.2.5 Alternative 5: Alternate Route (Transfer of Function)

Impacts are similar to those listed under Alternative 2.

## 3.11 Cumulative Impacts

The CEQ regulations (40 CFR 1500-1508) implementing the procedural provisions of NEPA of 1969, as amended (42 USC 4321) defines cumulative effects as:

"the impact on the environment which results from the incremental impact of the action when added to other past, present, and reasonably foreseeable future actions regardless of what agency (Federal or non-Federal) or person undertakes such other action" (40 CFR 1508.7). Based on these regulations, if the alternative does not have direct or indirect effects for a particular resource there can be no cumulative effects resulting from the project because there would be no impacts added to past, present, or reasonably foreseeable actions.

### **Affected Environment and Environmental Consequences**

CEQ regulations also describe cumulative impacts as impacts that "can result from individually minor but collectively significant actions taking place over a period of time." On a programmatic level and combined with other actions affecting the roads and resource areas within Colorado, including closed roads, alternatives could lead to cumulative impacts depending on the scale (number of projects) or geography (localized area) in which the actions are performed.

### 3.11.1 Summary of Cumulative Impacts

Individual projects proposed under this PEA are not anticipated to cause significant impacts, even when combined with other actions. Other than the "No Action Alternative", project impacts that are implemented at an individual or cumulative scale, such as to produce significant impacts generally can be reduced below the level of significance by mitigating for individual impacts using the mitigation measures as addressed in Section 4. The Road, Bridge and Trail Checklist (Appendix B) will be used to define any significant individual or cumulative impacts requiring mitigation on a project specific basis. An SEA will be completed, for any projects that are anticipated to occur at a scale or localized area such that impacts cannot be reduced below the level of significance under Mitigation Measures listed in Section 4 or for which the significance of impacts is uncertain.

### 3.12 Section 4(f) of the Department of Transportation Act of 1966

Projects requiring FHWA approval must comply with Section 4(f) of the Department of Transportation Act of 1966. Section 4(f) prohibits use of historic properties, and park/recreation and wildlife/waterfowl areas, unless there are no feasible and prudent alternatives and the project includes all possible planning to minimize harm. Section 4(f) evaluations will be completed during the project specific analyses.

### SECTION FOUR MITIGATION MEASURES

Project impacts that are implemented at an individual or cumulative scale such as to produce significant impacts can generally be reduced below the level of significance through avoidance, minimization, or by mitigating for individual impacts using mitigation measures as described below. The Road, Bridge and Trail Checklist (Appendix B) will be used to define any significant individual or cumulative impacts requiring mitigation on a project specific basis. If impact avoidance cannot be achieved, specific mitigation measures including agency consultation will be undertaken by the Agencies to reduce any potentially significant impacts to less than significant levels.

- 1. The Agencies will consult with the State/Tribal Historic Preservation Office on project specific activities for any project that has the potential to affect previously undisturbed areas or historic properties.
- 2. If during the course of any ground disturbance related to this project, cultural materials are discovered, the project would be immediately stopped and the SHPO/THPO and the relevant Agency notified.
- 3. To avoid impacts to cultural resources at material borrow sites, the borrow material must be from existing permitted sites or the site must be reviewed and approved by SHPO or THPO prior to use.
- 4. If projects extend outside of the previously disturbed road footprint and wetland areas will be impacted, the Agencies will evaluate individual and cumulative impacts and implement avoidance, minimization and/or mitigation measures as necessary to reduce impacts below level of significance.
- 5. The Agencies will implement avoidance measures per consultation with the US Fish and Wildlife Service for any road, bridge or trail relocation projects that have the potential to affect biological resources, including Threatened and Endangered Species or migratory bird species.
- 6. The Agencies will consult with US Fish and Wildlife Service and/or Natural Resources Conservation Service for any project which extends outside of the road right of way and has the potential to affect land use, including Fish and Wildlife Service easements, prime farmland, or farmland of state/local significance.
- 7. The Agencies will coordinate with CPW on measures to reduce impacts to game species, fish, birds, etc. of state concern; and with other state resource and regulatory agencies, as appropriate.

- 8. To mitigate for impacts to floodplain, a hydrology and hydraulics study will be completed to ensure the flow of flood waters. The project must not serve as a dam or otherwise impede water movement thus aggravating flooding upstream of the roadway.
- 9. A project erosion control plan to minimize soil loss, including the use of Best Management Practices, to isolate the construction site and minimize adverse effects of soil loss and sedimentation on soil and water resources will be implemented.
- 10. Construction noise levels will be minimized by ensuring that construction equipment is equipped with a recommended muffler in good working order or implementation of other appropriate measures. Impact to noise levels could be minimized by limiting construction activities that occur during early morning or late evening hours.
- 11. To mitigate for fugitive dust during construction, periodic watering of active construction areas, particularly in areas close to sensitive receptors (e.g. hospitals, senior citizen homes, and schools) will be implemented.
- 12. All waste material associated with the project must be disposed of properly and not placed in identified floodway or wetland areas or in habitat for threatened or endangered species. All material resulting from demolition activities, including asbestos and lead paint will be disposed of in a landfill permitted for the specific type of waste.
- 13. To minimize any potential hazards to occupational health and safety, construction workers and equipment operators are required to wear appropriate PPE and to be properly trained for the work being performed, including removal and disposal of asbestos and lead-based paint for demolition projects.
- 14. To minimize the impact to emergency services the Agencies will coordinate with the emergency service providers to determine the best strategy to alleviate any delays or disruptions of service.

# SECTION FIVE SUMMARY OF IMPACTS

Resource	Alternative 1:	Alternative 2:	Alternative 3:	Alternative 4:	Alternative 5:	Permits and Conditions Required
Area	No Action	Replacement	Relocation	New Structure Design	Alternate Route	_
Air Quality	No localized or regional effects to air quality are expected	Temporary increases in equipment exhaust emissions and fugitive dust. Negligible impact as long as the equipment is well maintained and idling is minimized.	Similar to alternative 2.	Similar to alternative 2.	Similar to alternative 2.	Fugitive dust can be mitigated by periodic watering of active construction areas. BMPs should be followed.  A Land Development Permit may be required from CDPHE. No permit is required for projects that disturb less than 25 acres and last less than six months.  Concrete batch plants may require a permit. Asphalt plants will require a permit.  Generator engines in place for more than one year will require a permit and reporting requirements are in place for generators over 1200HP and run more than six months.
Socio economics	Has potential to result in significant adverse impact to socioeconomics of the community if the bridge is left impassable.	There may be minor effects during construction periods; however, these are not expected to be significant. These effects could include extended travel times due to construction delays or the need to use an alternate route.	Similar to alternative 2.	Similar to alternative 2.	This alternative may have disproportionately high and adverse human health and environmental effects on the population in the project area, including minority or low-income populations in certain location	None Identified
Public Services and Utilities	Depending on the length of detour required due to damaged bridges these services could be significantly impacted.	Fire, emergency, law enforcement, and school services would not be impacted as the route will be repaired to its pre-disaster function and capacity.	Fire, emergency, law enforcement, and school services would not be significantly impacted as the route is not anticipated to be significantly longer than the routes pre-disaster function and capacity.	Fire, emergency, law enforcement, and school services would not be impacted as the route will be repaired to its pre-disaster function and capacity.	Fire, emergency, law enforcement, and school services could be impacted as the route has potential to increase travel times to homes and other structures. Utilities may have to be moved.	None identified.

## **Summary of Impacts**

Resource Area Transportation	Alternative 1: No Action  This alternative may result in significant adverse impacts due to increased travel times and increasing traffic volumes as travel patterns change in response to closed bridges.	Alternative 2: Replacement  No significant adverse impacts are expected to the transportation volume, capacity, and time of transit.	Alternative 3: Relocation  No significant adverse impacts are expected to the transportation volume, capacity, and time of transit. In some cases travel times and distances may increase slightly.	Alternative 4: New Structure Design No significant adverse impacts are expected to the transportation volume, capacity, and time of transit.	Alternative 5: Alternate Route Similar to Alternative 1.	Permits and Conditions Required  A state Access Permit, issued by CDOT, would be required for all requests for new or modified access to all state highway roadways. Owners of any existing accesses adversely affected by the project would be notified of the proposed changes.
Water Resources	Minor effects may occur as roads remain inundated and gravel, embankments continue to erode around the bridge abutment into the surrounding waters.	Bridges are location dependent so will have some impact to water resources. No impact is expected to wetlands or floodplains. Review of site specific impacts will be completed. Any significant wetland or floodplain impacts will be mitigated. Discharge into surface water may provide a temporary alteration of surface water quality. Work may occur within the designated section of the Cache La Poudre River that is listed wild and scenic.	Bridges are location dependent so will impact to water resources. No impact is expected to wetlands or floodplains. Review of site specific impacts will be completed. Any significant wetland or floodplain impacts will be mitigated. Construction of a new bridge and adjoining roadways may have significant temporary impacts. Work may occur within the designated section of the Cache La Poudre River that is listed wild and scenic.	Similar to Alternative 2	Improvement to existing roads should have minimal impacts to waters of the US.	The applicant may be required to obtain a Section 404 from the U. S. Army Corps of Engineers and a permit from CDPHE Water Quality Control Division. Discharges of water encountered during excavation or work in wet areas may require a Construction Dewatering Discharge Permit. The applicant is responsible for complying with any conditions outlined within the permits.  Discharges of stormwater runoff from construction sites disturbing one acre or more - or certain types of industrial facilities, such as concrete batch plants - requires a CDPS Stormwater Construction Permit.  Local floodplain development permits.

## **Summary of Impacts**

Resource Area	Alternative 1: No Action	Alternative 2: Replacement	Alternative 3: Relocation	Alternative 4: New Structure Design	Alternative 5: Alternate Route	Permits and Conditions Required
Biological Resources	No potential to affect sensitive biological resources	Embankment and in- water work may affect biologically sensitive or Threatened & Endangered species.	The actions under this alternative may affect undisturbed areas, FEMA will coordinate with FWS based on project specific activities. Any determination of "likely to adversely affect" Endangered /Threatened species or critical habitat will require site specific re-evaluation of the alternative activities and incorporation of avoidance measures.	Same as Alternative 2	The actions under this alternative are not expected to affect sensitive biological resources.	It may be necessary to obtain a Senate Bill 40 certification from the Colorado Parks and Wildlife.  FEMA may be required to coordinate with BLM, USFS, CPW, and USFWS based on project specific activities.  If the project sites occur within 0.5 mile of occupied eagle nests implementation of the National Bald Eagle Management Guidelines would be applied as necessary.  USFWS recommends any required cutting of trees or shrubs, or swallow nest removal from bridges occur between September 1st and March 31st
Cultural Resources	No potential to affect cultural resources /historic properties.	Roads and Bridges may be of historic value.  This action is not likely to affect archeological resources provided the project remains within the right of way, all equipment is confined to previously disturbed areas, and material is obtained from a SHPO approved source.	This alternative has the potential to affect cultural resources.	Similar to Alternative 2.	Similar to Alternative 2.	If any cultural resources are found during construction, all activities will cease and the applicant will notify FEMA. Work will not resume until FEMA consults with SHPO/THPO regarding specific measures.  FEMA will consult with THPO for projects under their jurisdiction.  For non-tribal projects that do not meet programmatic allowances, FEMA will consult with SHPO based on project specific activities and location. Affect to cultural resources within the project location will be avoided or minimized.

## **Summary of Impacts**

Resource Area	Alternative 1: No Action	Alternative 2: Replacement	Alternative 3: Relocation	Alternative 4: New Structure Design	Alternative 5: Alternate Route	Permits and Conditions Required
Physical Resources	This may result in significant impacts to land use if the amount of land area that is abandoned due to closed bridges occurs in the same general area or County.	No significant impacts are anticipated provided that the road remains within the right-of way. If the road extends outside the right –of way, no significant impacts to land use are anticipated, however, prime farmland, FWS or other ownership properties may be affected.	Construction of new bridges and road segments will likely result in changes to land use as the road will create a new footprint. However, these changes in land use are not expected to be significant, as the road relocations are expected to be relatively minor distances and lengths.	Similar to Alternative 2	No changes in land use are anticipated.	If prime farmland is disturbed AD- 1006 Farmland Conversion Impact Rating Form would be completed and submitted to NRCS.  If USFWS or other ownership properties are affected, site specific consultation will be required and additional permits may be needed.
Noise	Noise impacts would shift to other road routes due to bridge closures. Noise in the immediate area would likely decrease. Impacts are not expected to be significant	Noise impacts during construction would be short term.	Similar to alternative 2.	Similar to alternative 2.	Similar to alternative 2.	Short term construction noise can be minimized by recommended mufflers on equipment and minimizing construction activities during early morning or late evening hours.
Safety and Occupational Health and Hazardous Waste	Damaged bridges provide a significant adverse safety affect to motorists.	No significant impact to public safety or occupational health. Some spot work painting on bridges may be required which has the potential to release lead.	No significant impact to public safety or occupational health.	No significant impacts to public safety or occupational health.	No significant impacts to public safety or occupational health.	Construction workers and equipment operators are required to wear appropriate personnel protective equipment and to be properly trained for the work being performed.  For any spot work painting construction workers are required to follow OSHA regulations to avoid release of lead from paint.

# SECTION SIX PUBLIC INVOLVEMENT

### 6.1 INITIAL PUBLIC NOTICE

The following initial public notice was published in the *Denver Post* on March 9 and 10, 2014.

# PUBLIC NOTICE OF INTENT TO PREPARE A PROGRAMMATIC ENVIRONMENTAL ASSESSMENT

The Federal Emergency Management Agency (FEMA) and the Federal Highway Administration (FHWA) announce their intent to prepare a Programmatic Environmental Assessment (PEA) for proposed projects to repair, replace and relocate roads and bridges that have been damaged by major disasters throughout the State of Colorado. This analysis would be programmatic in nature and not address site-specific impacts, which would be evaluated prior to project approval. The PEA is in response to the 2013 floods, but will also apply to future disasters including floods, tornados, fires, etc.

The PEA is intended to address numerous individual sites where the repair, replacement, restoration and/or relocation of roads and bridges will be required, as appropriate. Sites are located both on and off the federal aid system, and on federal lands managed by other federal agencies (OFA). Work will be accomplished within the existing road right of way (ROW) to the extent practicable, but there likely will be locations where work outside the ROW to meet existing codes and standards, and/or to address conditions that have changed since the original construction, will be warranted. Agencies may provide funds for expansion, enlargement and other upgrades, along with replacement, relocation or changes in materials.

Some specific items of work may include, but will not be limited to:

- Operating equipment within waterways as needed for retrieval of flood debris, roadway material and to allow repair, replacement and relocation of damaged facilities
- Placement of temporary structures, bridges, crossings, utilities, staging areas, access and safety features, as needed during construction
- Repair, replacement and relocation of damaged structures, bridges, roadways, utilities and ancillary facilities such as paths, trails, and bike lanes
- Minor water channel modifications necessary to reestablish embankments and accommodate repair, replacement and relocation of facilities
- Repair, replacement and relocation of culverts, pipes and other drainage structures and crossings
- Repair, replacement and relocation of signals, signs, pavement marking, and safety features such as guardrail, etc.

The majority of the proposed project funding will be provided by FHWA or FEMA, but some funding may be provided by other federal, state and local sources. All federally-funded projects will be completed in compliance with applicable federal, tribal, state and local laws, regulations, etc.

This notice of intent to prepare a PEA for these actions is pursuant to the National Environmental Policy Act (42 U.S.C. Sec. 4312 et seq.) and associated environmental statutes, as implemented in FEMA's regulations 44 CFR Part 10 or FHWA's regulations 23 CFR Part 771. This PEA will address the purpose and need of the proposed projects, project alternatives considered, affected environment, environmental consequences, and impact mitigation measures. Once completed, the draft PEA will be available for public review and comment. Notice is also published in accordance with the National Historic Preservation Act, as implemented in 36 CFR Part 800; and Executive Order 11988, Floodplain Management and Executive Order 11990, Wetlands Protection, as implemented in 44 CFR Part 9; since these actions may have the potential to affect historic, cultural and archaeological resources, floodplains and wetlands.

A comment period related to the proposed actions described above will remain open for 15 days following publication of this notice. Comments will be accepted by the affected public; local, state, and federal agencies; and other interested parties in order to consider and evaluate environmental impacts of the proposed projects. In addition to this initial comment period, the draft PEA will be available for public review and comment upon completion.

Interested persons may obtain more detailed information about the proposed PEA from or provide written comments to Stephanie Gibson, FHWA – Colorado Division, Environmental Program Manager, <a href="mailto:Stephanie.Gibson@dot.gov">Stephanie.Gibson@dot.gov</a> and/or Steven Hardegen, FEMA Region VIII, Regional Environmental Officer, <a href="mailto:Steven.hardegen@fema.dhs.gov">Steven.hardegen@fema.dhs.gov</a>.

### 6.2 FINAL PUBLIC NOTICE OF AVAILABILITY

Final Notice of Availability of the PEA for public review and comment was published in the Denver Post on Sunday, April 6, 2014.

### 6.3 PUBLIC COMMENTS

Substantive comments received during the public comment period(s) have been incorporated into the final document and are included in Appendix A.

### SECTION SEVEN REFERENCES

Colorado Department of Public Health and Environment (CDPHE). <a href="http://www.cdphe.state.co.us/regulations/">http://www.cdphe.state.co.us/regulations/</a> <a href="wqccregs/61\_2011(09).pdf">wqccregs/61\_2011(09).pdf</a>. Accessed September 6, 2013.

Colorado Department of Transportation. Environmental Clearances Information Summary <a href="http://www.coloradodot.info/programs/environmental/resources/guidance-standards/Environmental/Clearance">http://www.coloradodot.info/programs/environmental/resources/guidance-standards/Environmental/Clearance</a> Info Summary -Dec.10.pdf Accessed September 24, 2013.

Colorado Department of Transportation (DOT) Transportation Facts. <a href="http://www.coloradodot.info/library/FactBook/FactBook/2011">http://www.coloradodot.info/library/FactBook/FactBook/2011</a> Accessed August 19, 2013.

Colorado Parks and Wildlife (CPW), formally Colorado Division of Wildlife (CDOW). <a href="http://ndis.nrel.colostate.edu/index.html">http://ndis.nrel.colostate.edu/index.html</a>. Accessed September 3, 2013.

Colorado State Forest Service (CSFS). Publications. <a href="http://csfs.colostate.edu/pages/pub-csfs2.html">http://csfs.colostate.edu/pages/pub-csfs2.html</a>. Accessed September 10, 2013.

Colorado State Forest Service (CSFS).2011b. "Colorado's Forest Types." Colorado State University. Available at <a href="http://csfs.colostate.edu/pages/forest-types.html">http://csfs.colostate.edu/pages/forest-types.html</a>. Accessed September 6, 2013.

Colorado State University (CSU). 2009. "Plant Conservation Initiative Focuses on Rare Plants." Available at <a href="http://today.colostate.edu/story.aspx?id=1921">http://today.colostate.edu/story.aspx?id=1921</a>. Accessed December 2, 2011.

Council on Environmental Quality (CEQ). 2010. Draft NEPA Guidance on Consideration of the Effects of Climate Change and Greenhouse Gas Emissions.

Economic Research Service, United States Department of Agriculture. 2010. State Fact Sheets: Colorado. http://www.ers.usda.gov/statefacts/co.htm Accessed August 19, 2013.

National Conference of State Legislature. Federally Recognized Tribes. <a href="http://www.ncsl.org/issues-research/tribal/list-of-federal-and-state-recognized-tribes.aspx">http://www.ncsl.org/issues-research/tribal/list-of-federal-and-state-recognized-tribes.aspx</a> Accesses August 26, 2013.

Natural Resource Conservation Service. <a href="http://www.nrcs.usda.gov/">http://www.nrcs.usda.gov/</a> Accessed September 5, 2013.

U.S. Bureau of Labor Statistics (BLS). Colorado Economy at a Glance. <a href="http://www.bls.gov/eag/eag.co.htm">http://www.bls.gov/eag/eag.co.htm</a>. Accessed January 21, 2014.

U.S. Census Bureau (USCB). 2011Colorado QuickFacts from the U.S. Census Bureau – 2010 Census. <a href="http://quickfacts.census.gov/qfd/states/08/08057.html">http://quickfacts.census.gov/qfd/states/08/08057.html</a>. Accessed August 19, 2013.

U.S. Environmental Protection Agency (EPA). 2011a. "Currently Designated Nonattainment Areas for All Criteria Pollutants (Green Book)." Available at <a href="http://www.epa.gov/oar/oaqps/greenbk/ancl.html">http://www.epa.gov/oar/oaqps/greenbk/ancl.html</a>. Accessed August 19, 2013.

- U.S. Environmental Protection Agency. Region 8: Air Planning Unit. http://www.epa.gov/region8/air/planningsec/index.html Accessed August 19, 2013.
- U.S. Environmental Protection Agency (EPA). 2011b. Watershed Assessment, Tracking, and Environmental Results. Colorado Water Quality Assessment Report. Available at <a href="http://iaspub.epa.gov/waters10/attains\_state.control?p\_state=CO">http://iaspub.epa.gov/waters10/attains\_state.control?p\_state=CO</a>. Accessed November 15, 2011.
- U.S. Fish and Wildlife Service (USFWS). 2011b. Natural Resources of Concern. IPaC Information, Planning, and Conservation Online System. Available at <a href="http://ecos.fws.gov/ipac/">http://ecos.fws.gov/ipac/</a>. Accessed September 6, 2013.
- U.S. Forest Service (USFS). 2005. Harris Park Fuel Management Project Environmental Assessment. U.S. Forest Service, Denver, CO.
- U.S. Geological Survey (USGS). 2010. National Land Cover Statistics Database. <a href="http://landcover.usgs.gov/states\_regions\_2.php?rec=25">http://landcover.usgs.gov/states\_regions\_2.php?rec=25</a> Accessed August 19, 2013.
- U.S. Park Service. National register of Historic Places. <a href="http://www.nps.gov/nr/">http://www.nps.gov/nr/</a> Access September 6 & 24, 2013.

### SECTION EIGHT LIST OF PREPARERS

#### This EA was prepared by:

- Laurie Conner FEMA Region VIII Environmental Specialist
- Stephanie Gibson FHWA Colorado Division Environmental Program Manager
- Steven Hardegen FEMA Region VIII Regional Environmental Officer
- Richard Myers FEMA Region VIII Deputy Regional Environmental Officer
- Thomas Parker FHWA Central Federal Lands Highway Division Environmental Protection Specialist

# APPENDIX A Agency Comments

### Agency Comments on PEA

Agency	Comment	Response
U.S. EPA	Nat Miullo and I reviewed the EA and commend FHWA and FEMA for proactively developing a NEPA document that can be used for different kinds of emergencies. We have no comments to provide.	Comment noted
DOI	p. 26, 4th ¶ - Since there is no "scenic" segment, change "and scenic" to "or recreational"	Change made
DOI	p. 32, 3rd full ¶, last line – Suggest "addendum" rather than "memorandum"	Change made
DOI	p. 35 – For the benefit of those who don't have a clue about Section 4(f), you might consider elaborating a little – i.e., prohibits "use" of historic properties, and park/recreation and wildlife/waterfowl areas, unless no F&P alternative and includes all possible planning to minimize harm. For the purposes of this document, you probably don't need to cover 6(f) and comparable FWS requirements (which are pretty far down in the weeds).	Change made
ARNF	Pg. iii: USFS is the proper abbreviation for the U.S. Forest Service	Change made
ARNF	All activities on NFSL require approval by the USFS. USFS will work with agencies to expedite emergency repair of critical infrastructure. If activities take place during an emergency without approval, USFS should be notified within 48 hours so the USFS can prepare repair/rehabilitation needs assessment and mitigation (All action alternatives).	Change made/New paragraph at end of 1.3: process for use of PEA
ARNF	Existing ROW's will have an Operating Plan that allows certain activities to occur. Actions beyond what's in this plan will need further coordination with the USFS. In emergencies, USFS will work to expedite urgent needs affecting health and safety concerns.	Change made/Add to new paragraph at end of 1.3: Process for use of PEA
ARNF	Work outside the existing ROW footprint could have resource impacts; needs USFS coordination prior to work proceeding or within 48 hours of emergency work (would pertain to "Upgrades" in Alt 2&3).	Change made/Add to new paragraph at end of 1.3: Process for use of PEA
ARNF	Emergency Response Agencies (FEMA, FHWA, DHS, CDOT, CFLHD) should maintain a current list of all NF's in Colorado with Forest contact info.	Comment noted

Agency	Comment	Response
ARNF	3.4.2.1 Alternative 1: No Action section. Consider adding "access to public lands and recreation opportunities would be severely impacted and disrupt an important part of	Change made
	Colorado's tourism industry."	
ARNF	Removal of Flood Debris: Need to acknowledge it's not always	Added information in 3.8
	necessary or appropriate to remove all debris, particularly	Environmental and 3.9
	woody, larger diameter material, and this action can cause additional damage and delay stream recovery.	Biological consequences
ARNF	Definition of "Minor" water channel modifications- this action	Added information in 3.8
	can cause unintended consequences, such as speeding water	Environmental and 3.9
	flow to cause more damage downstream, damaging fish habitat	Biological consequences
ARNF	Hydraulic Study requirement: USFS still wants to weigh in and	Change made/Add to new
	concur with the finding of whoever conducts this hydraulic	paragraph at end of 1.3:
	study when NFSL is involved.	Process for use of PEA
ARNF	It's good that PEA states it does not eliminate need for site	Comment noted
	specific resource assessment, which may need to occur after emergency repairs.	
ARNF	Does PEA cover both emergency/temporary and permanent	For permanent repairs,
	repairs?	please see page 6
CDPHE	p25, <u>3.8.2.2</u> : This statement is not correct for point source	Information added to end
	discharges regulated under 402 of the CWA. Depending on	of page 25
	the discharge permit and receiving water, such impacts may	
	not be authorized. The division recommends either striking	
	this language, or expanding on it to discuss that the	
	requirements for pollutant discharges and water quality	
	impacts for point source discharges are established in CDPS	
	permits. For dredge and fill discharges regulated under	
	section 404 of the federal Clean Water Act a different	
	standard does exist. The division recommends coordinating	
	with the EPA regarding language to address 404 permitting.	

Agency	Comment	Response
CDPHE	p26, <u>3.8.2.2</u> : This language may be confusing since it does not reference the requirement to obtain a permit and because the SWPPP reference is not consistent with CDPS permits which require Stormwater Management Plans. The Division recommends revising to reference the requirement to obtain a permit, and not to reference the plan, which is a condition of the permit. A proposed revision would be "The applicant may be required to obtain a CDPS discharge permit for stormwater associated with construction activities."	Information added to 3.8.2.2
CDPHE	3.8.2.2 and p39: Depending on site specific determinations, permit coverage for dewatering may also be under a remediation general permit or an individual permit. A proposed revision would be "Discharges of ground water or surface water encountered during excavation or work in wet areas would require a CDPS discharge permit (e.g., a Construction Dewatering permit)."	Change made to 3.8.2.2
CDPHE	p.36, Item 3: This is good direction for projects that are not required to obtain permit coverage under a CDPS permit. However, to avoid confusion, the document should direct that all sites requiring CDPS permit coverage are <b>required</b> , regardless of if the potential is "significant," to develop plans and implement pollutant control practices in accordance with the permit.	Deleted reference to significant
USACE	Pg 6, 1.4 Purpose and Need, first paragraph – The PEA states, "The purpose of the proposed project action area is to restore safeand permanent transportationin Colorado following disaster events." Does this apply only to Federally declared disasters? What if infrastructure is destroyed on a local event which is not declared a Federal disaster, does this PEA apply?	Added President and/or Governor to end of first sentence of 1.4
USACE	Pg 7, 2.2 Alternatives Considered, 4th bullet – Is there any definition of "minor water channel modifications"?	Will be addressed during site specific evaluation
USACE	Pg 7, 2.2 Alternatives Considered, second paragraph – The PEA states, "Actions that could change stream hydrology are subject to evaluation and approval of a localized hydraulic study." How does this relate to comment 2) above? If work involves "minor water channel modification necessary to reestablish embankments, etc.", is an evaluation of a localized hydraulic study required? Maybe if "minor channelization" is defined, a hydraulic study can be required for anything considered greater than minor.	Added substantially

Agency	Comment	Response
USACE	Pg 26, 3.8.2.2 Alternative 2: Replacement, 4th paragraph – The PEA states, "Wetland boundaries would be determined in accordance with the latest regulatory guidance from theUSACE or the United States Fish and Wildlife Serviceas appropriate." What is "appropriate". The US Army Corps of Engineers wetland delineation manual is the appropriate method of delineating wetlands. When an area is determined to be a wetland and the boundaries identified, a determination should be made whether or not the wetland is considered a water of the United States for Clean Water Act Section 404 purposes. Only the US Environmental Protection Agency and US Army Corps of Engineers can make a determination that a waterbody or wetland is a water of the United States. Suggest verbiage be changed to, "Wetland boundaries would be determined in accordance with the appropriate Regional Wetland Delineation Manual.	Added jurisdictional and non-jurisdictional to 3.8.2.2, Deleted "as appropriate"
USACE	Pgs 26 & 27, 3.8.2.3 Alternative: 3 Relocation, 3.8.2.4 Alternative 4: New Structure Design, 3.8.2.5 Alternative 5: Alternate Route, and Appendix B, Road, Bridge and Trail Checklist,48 Part II, "Are Impacts Consistent with Descriptions in PEA? (Yes/No) – Sounds as if this PEA is applicable for relocations, new structure design, and alternate routes only is the impacts are determined to be of similar magnitude to replacement; correct? Suggest changing verbiage for relocations, new structure designs, and alternate routes to state the PEA is applicable if the alternative impacts are similar to those described in Alternative 2. As written, it reads as if the actions would result in impacts similar to Alternative 2.	Clarified the difference between type and magnitude of impacts.
USFWS	Page 5, Paragraph above Figure 1: I think it's called the Ute Mountain Ute Indian Reservation.	Change made
USFWS	Page 7, Alternative A: second sentence, need a space between "etc." and "to." I saw this a couple of other places, too, so should do a search.	Change made
USFWS	Page 8, Alternative 1, No Action, second paragraph, first sentence: There's a likelihood that the action would still be done, but by locals or private landowners, so could be done in a haphazard, uncoordinated manner that may or may not take the environment into account.	Change made
USFWS	Page 27, 3.9, an extra dash at the end of the second sentence.	Change made

Agency	Comment	Response
USFWS	Page 28, section 3.9.1.2, first paragraph: "Antelope" should be "pronghorn." Partridge? Should that be ptarmigan? Remove wolverine.	Change made
USFWS	Page 29, section 3.9.1.3: No CH in CO for Whooping Crane. Also: Critical habitat designations have also been included with the proposed listings for the New Mexico Meadow Jumping Mouse, Gunnison Sage-grouse, Yellow-billed Cuckoo, White River Beardtongue, and Graham Beardtongue.	Change made five species
USFWS	Page 29, Table 3. Gunnison sage-grouse. Check spelling throughout document. Gunnison's pdog needs to be removed. Some floating parentheses in species names. At the bottom of the table, need to add the asterisk to the S. Platte depletions sentence.	Change made
USFWS	Page 32, section 3.9.2.2, first paragraph: The phrase, "thus reducing impacts to species" could use a little more explanation because the previous sentence says that sensitive biological resources will be affected.	Change made to 3.9.2.2
USFWS	Page 32, section 3.9.2.2, second paragraph: Those dates should be April 1 – August 31, to remain consistent with FHWA/CDOT and to be conservative. Adjust the dates in the next sentence, too. Still, if a nest or bird is taken outside that timeframe, it's a violation of the MBTA. Add "or other means" in last sentence, "and/or netting of the affected bridge structures or other means to prevent swallow"	Change made
USFWS	Page 32, section 3.9.2.2, third paragraph, first sentence: "affect" should be "effect"	Change made
USFWS	Page 37, number 9., could be more comprehensive and cover MBTA and other wildlife species, e.g., consult with CPW on measures to reduce impacts to game species, fish, etc.	Change made to number 9, Added new item for CPW
USFWS	Page 40, Biological Resources row, Alternative 2, 4 columns: The two statements in Alternatives 2 and 4 contradict each other. Work in the ROW could affect biological resources, directly and indirectly, so those impacts should be analyzed and avoided. Also, fix the nesting dates in the last column. Also, add coordinate with CPW to minimize effects to their species. If you think any of this work will occur on USFS or BLM land, they maintain their own lists of special status species so will need to coordinate with them, too. Add that to the body of the document, too.	Wording change/Changes made

Agency	Comment	Response
City of Loveland	The "AFFECTED ENVIRONMENT AND ENVIRONMENTAL CONSEQUENCES" identified in the draft PEA are expansive. However, we suggest consideration of two (2) additional "Affected Environments" to be added, and they are as follows: Industrial sites and Oil fields — we believe issues may arise in connection with zone enforcement and potential for hazardous debris; Private property and private roadways — we found several challenges related to rebuild/no rebuild decisions for areas impacting private property and roadways.	Oil and gas was added to 3.4.1/private properties was added to 3.4.2.5
City of Loveland	PAGE 16 SECTION 3.3 "SAFETY AND OCCUPATIONAL HEALTH", 3.3.1 Affected Environment: While the first paragraph speaks to asbestos, lead, radiation, chemicals, and other hazardous materials, the subsequent 5 alternative paragraphs that follow (i.e., no action, replacement, relocation, new structure design, and alternate route) mostly address lead. We suggest further defining the expectation with regard to asbestos more than is indicated in the draft PEA.	Added sentence to end of 3.3.1
City of Loveland	PAGE 17 SECTION 3.3 "SAFETY AND OCCUPATIONAL HEALTH", 3.3.2.2 Alternative 2: Replacement: This paragraph addresses that construction workers and equipment operators are required to wear appropriate personal protective equipment (PPE). We suggest consideration of additional language to be added, to identify that although Colorado is not an OSHA State, all state and local government employees are required to comply with the PPE requirements as identified in the OSHA standard and specified in some of the EPA regulations (i.e., 40 CFR 311; 40CFR 763, etc.) 3.3.2.65 Alternative 5: Alternate Route: This paragraph speaks to solid or hazardous wastes that might be generated by activities of entities entering the State Highway ROW being removed from the ROW and disposed at a permitted facility or designated collection point. We suggest that this section also address materials that are generated or stored outside of the right of way. This material would still need to be handled in accordance with this directive (i.e., removed from the property and disposed at a permitted facility or designated collection point)	Added sentence to end of 3.3.1

Agency	Comment	Response
City of	PAGE 20 SECTION 3.4 "SOCIOECONOMICS, COMMUNITY	Added new mitigation
Loveland	VALUE, AND ENVIRONMENTAL JUSTICE", 3.4.2.5 Alternative	measure on page 37
	5: Alternate Route: This paragraph identifies that if the	
	roadway network changed and traffic patterns and volumes	
	are changes, re-routing may cause minor impacts that could	
	affect timely access to medical services and access by	
	emergency vehicles into residencesHowever, alternate	
	routes are expected to be located in relative close proximity	
	to existing routes and maintain reasonable access to	
	properties. We suggest consideration for the addition of a	
	13th mitigation measure, which would speak to"To	
	minimize the impact in service for essential services such as	
	fire, police, and emergency medical services, all proposed	
	alternate routes shall be provided to the affected agency and	
	such agencies shall be given sufficient time (i.e., up to 15	
	days) to determine whether the alternate route will	
	negatively impact such service. The agency and project	
	proponent shall consult to determine the best strategy to	
	alleviate any such delays or disruptions in service esp. to	
	populations identified in section 3.4 Socioeconomics,	
	Community Value and Environmental Justice. If no response is	
	given by the agency within the allotted time (i.e., 15 days),	
	the project proponent may proceed with the alternate route."	

Agency	Comment	Response
City of	PAGE 21 SECTION 3.6 "NOISE", 3.6.2.3 Alternative	Clarified mitigation
Loveland	2,3:Replacemnt, Relocation: Section 3.6 implies that noise	measure 4 to allow for
	levels of construction equipment at the distance in which	other noise mitigation
	affected parties would likely be located will not be of volume	options. Disturbance to
	or duration deemed to be significant. We suggest that that	species is addressed in the
	mitigation measure 4 for construction noise (Construction	3.9 Biological Resource
	noise levels will be minimized by ensuring that construction	section.
	equipment is equipped with a recommend muffler in good	
	working order. Impact to noise levels will be minimized by	
	limited construction activities that occur during early morning	
	or later evening hours) be modified to add language, which	
	addresses the use of measures such as sound blankets over	
	loud equipment (equipment which exceeds the noise	
	ordinance for the type of area [zoned residential, commercial,	
	etc.]), noise barrier walls, etc. to allow for addressing such	
	noise. Also, no mention is given to construction occurring	
	during spring and summer months, when residential windows	
	may be open to allow for fresh air. The noise may not be as	
	much of a factor during the winter months when windows	
	remain more closed than open. Noise levels may be less	
	tolerable during the spring and summer months. Also, should	
	the PEA address areas containing pedestrian paths for	
	observation of birds, fishing? The habitat of sensitive	
	species/ecosystems could be negatively impacted (i.e., during	
	spring months when migratory birds, etc. are nesting). Should	
	there be mention of protective measures or allowances for	
	nesting? Also, please consider the addition of language that	
	indicates that engine brake systems are to be disengaged in or	
	near residential areas.	
City of	PAGE 23 SECTION 3.7 "PUBLIC SERVICES AND UTILITIES",	Added during construction
Loveland	3.7.2.2 Alternative 2: Replacement: This paragraph indicates	to 3.7.2.2
	that no long-term impacts occur under this alternative. We	
	would suggest quantifying what is meant by long or short term	
	impacts.	

Agency	Comment	Response
City of	PAGE 37 – SECTION FOUR MITIGATION MEASURES:	Changed wording for the
Loveland	Mitigation measure 8 "All waste material associated with the project must be disposed of properly and not placed in	mitigation measure with respect to the historic sites
	identified floodway or wetland areas or in habitat for threatened or endangered species. All hazardous material resulting from demolition activities, including asbestos and lead paint will be disposed of in hazardous waste landfill. We suggest modifying the language to "All waste material associate with the project must be disposed of properly and not placedAll material [strike hazardous] resulting from demolition activities, including asbestos and lead paint will be disposed of in a permitted landfill suited for the specific waste." With respect to Historical Sites, we have had challenges related to restorative actions and the requirements from other regulating bodies. Is there any mitigation measure	and added information to 3.10.1 on the process.
	that can be added to the PEA to address and guide the project proponent through the requirements for such historical sites	

# Appendix B Road, Bridge and Trail Checklist

grammatic Environmental Assessment (PEĀ) and Finding of No Significant Impact (FONS MA and FHWA, February 2014) aster Description and Date:    ject Name and Location:	grammatic Environmental Assessment (PEĀ) and Finding of No Significant Impact (FOI:MA and FHWA, February 2014) aster Description and Date:    ject Name and Location:     ject Description:     pect D	RIDGE & Trail CHECKLIS	ST					
ject Description:    PEA Alternative Used (Check all that apply)	ject Name and Location:    pet Description:	Assessment under the Post-Disaster Road, Bridge and Trail Replacement, Relocation, and Upgrade Programmatic Environmental Assessment (PEA) and Finding of No Significant Impact (FONSI) FEMA and FHWA, February 2014)						
PEA Alternative Used (Check all that apply)  Alternative 2 - Replacement Alternative 3 - Relocation Alternative 4 - New Structure Design Alternative 5 - Alternate Route  Evaluation  NVIRONMENTAL IMPACT ASSESSMENT: Decument impacts to human, socio economic, or natural environment for environmental setting or circumstance  Setting/Resource/Circumstance  Are Impacts Consistent With Descriptions in PEA? (Yes/No)  Geology, Soils and Land Use Transportation Facilities Safety and Occupational Health	pear Description:  PEA Alternative Used (Check all that apply)  Alternative 2 - Replacement Alternative 3 - Relocation Alternative 5 - Alternate Route  Evaluation  NVIRONMENTAL IMPACT ASSESMENT: Document impacts to human, socio economic, or natural environment for environmental setting or circumst Additional Impacts? Consistent With Descriptions in PEA? (Yes/No)  Geology, Soils and Land Use Transportation Facilities Safety and Occupational Health Socioeconomics and Environmental Justice Air Quality Noise	Disaster Description and Date:						
PEA Alternative Used (Check all that apply)  Alternative 2 - Replacement Alternative 3 - Relocation Alternative 4 - New Structure Design Alternative 5 - Alternate Route  Evaluation  NVIRONMENTAL IMPACT ASSESSMENT: ocument impacts to human, socio economic, or natural environment for environmental setting or circumstance  Setting/Resource/Circumstance  Are Impacts Consistent with Descriptions in PEA? (Yes/No)  Geology, Soils and Land Use Transportation Facilities Safety and Occupational Health	PEA Alternative Used (Check all that apply)  Alternative 2 - Replacement Alternative 3 - Relocation Alternative 5 - Alternate Route  Evaluation  NVIRONMENTAL IMPACT ASSESSMENT: cocument impacts to human, socio economic, or natural environment for environmental setting or circumst  Setting/Resource/Circumstance  Are Impacts Consistent With Descriptions Descriptions (Yes/No)  Geology, Soils and Land Use Transportation Facilities Safety and Occupational Health Socioeconomics and Environmental Justice Air Quality Noise	ne and Location:						
PEA Alternative Used (Check all that apply)  Alternative 2 - Replacement Alternative 3 - Relocation Alternative 4 - New Structure Design Alternative 5 - Alternate Route  Evaluation  RIVIRONMENTAL IMPACT ASSESSMENT: Document impacts to human, socio economic, or natural environment for environmental setting or circumstance  Setting/Resource/Circumstance Are Impacts Consistent with Descriptions in PEA? (Yes/No)  Geology, Soils and Land Use Transportation Facilities Safety and Occupational Health	PEA Alternative Used (Check all that apply)  Alternative 2 - Replacement Alternative 3 - Relocation Alternative 4 - New Structure Design Alternative 5 - Alternate Route  Evaluation  NVIRONMENTAL IMPACT ASSESSMENT: Cocument impacts to human, socio economic, or natural environment for environmental setting or circumst with Impacts?  Setting/Resource/Circumstance  Are Impacts Consistent With Impacts? Descriptions (Yes/No)  Geology, Soils and Land Use Transportation Facilities Safety and Occupational Health Socioeconomics and Environmental Justice Air Quality Noise							
□ Alternative 2 - Replacement □ Alternative 3 - Relocation □ Alternative 4 - New Structure Design □ Alternative 5 - Alternate Route  EVAluation  ENVIRONMENTAL IMPACT ASSESSMENT: Document impacts to human, socio economic, or natural environment for environmental setting or circumstance  Setting/Resource/Circumstance  Are Impacts Consistent with Descriptions in PEA? (Yes/No)  Geology, Soils and Land Use Transportation Facilities Safety and Occupational Health	PEA Alternative Used (Check all that apply)  Alternative 2 - Replacement Alternative 3 - Relocation Alternative 4 - New Structure Design Alternative 5 - Alternate Route  EVALUATION  ENVIRONMENTAL IMPACT ASSESSMENT: Decument impacts to human, socio economic, or natural environment for environmental setting or circumst with Descriptions in PEA? (Yes/No)  Geology, Soils and Land Use Transportation Facilities Safety and Occupational Health Socioeconomics and Environmental Justice Air Quality Noise	cription:						
□ Alternative 2 - Replacement □ Alternative 3 - Relocation □ Alternative 4 - New Structure Design □ Alternative 5 - Alternate Route  EValuation  ENVIRONMENTAL IMPACT ASSESSMENT: Document impacts to human, socio economic, or natural environment for environmental setting or circumstance  Setting/Resource/Circumstance  Are Impacts Consistent with Descriptions in PEA? (Yes/No)  Geology, Soils and Land Use Transportation Facilities Safety and Occupational Health	Alternative 2 - Replacement Alternative 3 - Relocation Alternative 4 - New Structure Design Alternative 5 - Alternate Route  Evaluation  ENVIRONMENTAL IMPACT ASSESSMENT: Document impacts to human, socio economic, or natural environment for environmental setting or circumst  Setting/Resource/Circumstance Are Impacts Consistent with Descriptions in PEA? (Yes/No)  Geology, Soils and Land Use Transportation Facilities Safety and Occupational Health Socioeconomics and Environmental Justice Air Quality Noise	Date of Hydraulic Study (attach a co	py to this checkli	st):				
Alternative 3 - Relocation Alternative 4 - New Structure Design Alternative 5 - Alternate Route  Evaluation  ENVIRONMENTAL IMPACT ASSESSMENT: Document impacts to human, socio economic, or natural environment for environmental setting or circumstance  Setting/Resource/Circumstance  Are Impacts Consistent With Descriptions in PEA? (Yes/No)  Geology, Soils and Land Use Transportation Facilities Safety and Occupational Health	□ Alternative 3 - Relocation □ Alternative 4 − New Structure Design □ Alternative 5 − Alternate Route  EValuation  ENVIRONMENTAL IMPACT ASSESSMENT: Document impacts to human, socio economic, or natural environment for environmental setting or circumstance  Setting/Resource/Circumstance  Are Impacts Consistent with Descriptions in PEA? (Yes/No)  Geology, Soils and Land Use Transportation Facilities Safety and Occupational Health Socioeconomics and Environmental Justice Air Quality Noise	EA Alternative Used (	Check all that a	pply)				
Transportation Facilities Safety and Occupational Health	Transportation Facilities Safety and Occupational Health Socioeconomics and Environmental Justice Air Quality Noise	ternative 3 - Relocation						
Transportation Facilities Safety and Occupational Health	Transportation Facilities Safety and Occupational Health Socioeconomics and Environmental Justice Air Quality Noise	valuation  MENTAL IMPACT ASSESSMENT: impacts to human, socio economic, tting/Resource/Circumstance	Are Impacts Consistent with Descriptions in PEA?	Are There Additional Impacts?	Date	Are Site Specific Study Documents Attached? (Yes/No)		
Safety and Occupational Health	Safety and Occupational Health Socioeconomics and Environmental Justice Air Quality Noise	valuation  MENTAL IMPACT ASSESSMENT: impacts to human, socio economic, tting/Resource/Circumstance	Are Impacts Consistent with Descriptions in PEA?	Are There Additional Impacts?	Date	Are Site Specific Study Documents Attached?		
	Socioeconomics and Environmental Justice Air Quality Noise	valuation  MENTAL IMPACT ASSESSMENT: impacts to human, socio economic,  tting/Resource/Circumstance	Are Impacts Consistent with Descriptions in PEA?	Are There Additional Impacts?	Date	Are Site Specific Study Documents Attached?		
	Environmental Justice Air Quality Noise	valuation  MENTAL IMPACT ASSESSMENT: impacts to human, socio economic,  tting/Resource/Circumstance  plogy, Soils and Land Use insportation Facilities	Are Impacts Consistent with Descriptions in PEA?	Are There Additional Impacts?	Date	Are Site Specific Study Documents Attached?		
	Air Quality Noise	valuation  MENTAL IMPACT ASSESSMENT: impacts to human, socio economic,  tting/Resource/Circumstance  blogy, Soils and Land Use insportation Facilities ety and Occupational Health	Are Impacts Consistent with Descriptions in PEA?	Are There Additional Impacts?	Date	Are Site Specific Study Documents Attached?		
	Noise	valuation  MENTAL IMPACT ASSESSMENT: impacts to human, socio economic,  tting/Resource/Circumstance  blogy, Soils and Land Use insportation Facilities ety and Occupational Health ineconomics and	Are Impacts Consistent with Descriptions in PEA?	Are There Additional Impacts?	Date	Are Site Specific Study Documents Attached?		
	Public Services and Utilities	valuation  MENTAL IMPACT ASSESSMENT: impacts to human, socio economic,  tting/Resource/Circumstance  blogy, Soils and Land Use insportation Facilities ety and Occupational Health ioeconomics and ironmental Justice	Are Impacts Consistent with Descriptions in PEA?	Are There Additional Impacts?	Date	Are Site Specific Study Documents Attached?		
Public Services and Utilities		valuation  MENTAL IMPACT ASSESSMENT: impacts to human, socio economic, tting/Resource/Circumstance  blogy, Soils and Land Use insportation Facilities ety and Occupational Health ioeconomics and ironmental Justice	Are Impacts Consistent with Descriptions in PEA?	Are There Additional Impacts?	Date	Are Site Specific Study Documents Attached?		
Water Resources	Water Resources	valuation  MENTAL IMPACT ASSESSMENT: impacts to human, socio economic,  tting/Resource/Circumstance  plogy, Soils and Land Use insportation Facilities ety and Occupational Health incoconomics and ironmental Justice Quality se	Are Impacts Consistent with Descriptions in PEA?	Are There Additional Impacts?	Date	Are Site Specific Study Documents Attached?		
Biological Resources	Biological Resources	valuation  MENTAL IMPACT ASSESSMENT: impacts to human, socio economic,  tting/Resource/Circumstance  blogy, Soils and Land Use insportation Facilities ety and Occupational Health ioeconomics and ironmental Justice Quality ise lic Services and Utilities	Are Impacts Consistent with Descriptions in PEA?	Are There Additional Impacts?	Date	Are Site Specific Study Documents Attached?		
	Cultural Resources	valuation  MENTAL IMPACT ASSESSMENT: impacts to human, socio economic,  tting/Resource/Circumstance  blogy, Soils and Land Use insportation Facilities ety and Occupational Health ioeconomics and ironmental Justice Quality se lic Services and Utilities er Resources ogical Resources	Are Impacts Consistent with Descriptions in PEA?	Are There Additional Impacts?	Date	Are Site Specific Study Documents Attached?		

IMPACTS ASSESSMENT:
For items checked as having additional impacts: assess the affected natural and socio-economic environment, impacts
and new issues/concerns which may now exist:
·
MITIGATION:
List specific mitigation measures for each resource impacted (both impacts from PEA or additional impacts):
List specific mitigation measures for each resource impacted (both impacts from PEA or additional impacts).
II. Public/Agency Involvement (if any)
Document any public meetings, notices, & websites, and/or document agency coordination. For each provide dates,
and coordination:
and coordination.
V Pormits
V. Permits
V. Permits ist required permits and status of permit:
ist required permits and status of permit:
ist required permits and status of permit:
ist required permits and status of permit:  /. Attachments Listed
ist required permits and status of permit:  /. Attachments Listed
ist required permits and status of permit:
ist required permits and status of permit:  /. Attachments Listed
ist required permits and status of permit:  /. Attachments Listed
ist required permits and status of permit:  /. Attachments Listed
ist required permits and status of permit:  /. Attachments Listed
ist required permits and status of permit:  /. Attachments Listed
ist required permits and status of permit:  /. Attachments Listed
ist required permits and status of permit:  /. Attachments Listed
ist required permits and status of permit:  /. Attachments Listed
ist required permits and status of permit:  /. Attachments Listed
ist required permits and status of permit:  /. Attachments Listed
ist required permits and status of permit:  /. Attachments Listed
ist required permits and status of permit:  /. Attachments Listed
ist required permits and status of permit:  /. Attachments Listed

<b>/</b>  .	Conclusion and Recommendation			
	The project is consistent with the alternatives and impacts as described in the PEA.			
	The project generally is consistent with the alternatives and impacts as described in the PEA but includes some minor impacts not described in the PEA which are documented in this checklist.			
	☐ The project requires a Supplemental Environmental Assessment because (1) creates impare not described in the PEA; (2) creates impacts greater in magnitude, extent, or duration that those described in the PEA; or (3) requires additional mitigation measures that are not described in the PEA to keep impacts below significant levels.			
Ap <sub>l</sub>	olicant or Road Agency Signature	Date		
	deral Emergency Management Agency or	 Date		
Fed	deral Highway Administration Signature			