

## STRENGTHENING HYDROMET AND EARLY WARNING SERVICES IN AFGHANISTAN: A ROAD MAP







© 2018 The World Bank 1818 H Street NW Washington DC 20433 Telephone: 202-473-1000 Internet: www.worldbank.org

This work is a product of the staff of The World Bank with external contributions. The findings, interpretations, and conclusions expressed in this work do not necessarily reflect the views of The World Bank, its Board of Executive Directors, or the governments they represent. The World Bank does not guarantee the accuracy of the data included in this work. The boundaries, colors, denominations, and other information shown on any map in this work do not imply any judgment on the part of The World Bank concerning the legal status of any territory or the endorsement or acceptance of such boundaries.

Rights and Permissions: The material in this work is subject to copyright. Because The World Bank encourages dissemination of its knowledge, this work may be reproduced, in whole or in part, for noncommercial purposes as long as full attribution to this work is given. Any queries on rights and licenses, including subsidiary rights, should be addressed to World Bank Publications, The World Bank Group, 1818 H Street NW, Washington, DC 20433, USA; fax: 202-522-2625; e-mail: pubrights@worldbank.org.

# STRENGTHENING HYDROMET AND EARLY WARNING SERVICES IN AFGHANISTAN: A ROAD MAP

## Acknowledgments

The report is the result of a collaboration between the government of Afghanistan and the World Bank and prepared by the GFDRR/WBG as part of the Afghanistan Disaster Risk Management (DRM) Program. It presents a potential pathway to strengthen the country's hydrometeorological (hydromet) services in general and Early Warning Systems (EWS) and services in particular, reflecting the needs of the user community. The report is based on a technical evaluation and detailed assessment of the needs and capacities of the Afghanistan Meteorological Department (AMD) of the Afghanistan Civil Aviation Authority (ACAA) and the Water Resources Department (WRD) of the Ministry of Energy and Water (MEW). These agencies issue weather and water-related forecasts and are thus considered as the main service providers in the country. Other government agencies that are responsible for the provision of advisory services related to weather, climate, hydrology, disaster management, and agriculture to end-users (down to the community level) in Afghanistan are considered as key stakeholders of AMD and WRD's information and services. Among stakeholders, the most important are the Ministry of Agriculture, Irrigation and Livestock (MAIL), the Afghanistan National Disaster Management Authority (ANDMA) and the Ministry of Rural Rehabilitation and Development (MRRD). This report identifies gaps and challenges in the production and delivery of weather, climate, and hydrological information and services, and it proposes a strategy for improving the country's institutional capacity to save lives and livelihoods and to support social and economic development. The authors consulted government institutions and agencies (including the above-listed) to stakeholders, nongovernmental organizations (NGO), and donors. The report is the result of a collaboration between the government of Afghanistan and the World Bank.

The authors wish to extend their appreciation to and acknowledge the national agencies, ministries, and organizations for their support and assistance in granting access to information, for providing support to the report, and for being available for discussions during the report's assessment. We are particularly grateful to Mr. Mahmood Shah Habibi, Head, ACAA; Mr. Sayed Reza Mousawi, Director, AMD; Mr. FazulHaq Bakhtari, Director, WRD; Mr. Sayed Sharif Shobair, Advisor, MEW; Mr. Noorullah Stanikzai, Deputy Director General, National Statistics and Information Authority (NSIA); and, Mr. Ezatullah Sediqi, Deputy Director General, National Environmental Protection Agency (NEPA).

The World Bank team was led by Makoto Suwa and Haleh Kootval, and included Arati Belle, Abdul Azim Doosti, Ditte Fallesen, Federica Ranghieri, Mohamed Chebaane, Paul Houser, Philip Poyner, and Pedro Restrepo.

## **Foreword**



Afghanistan is highly prone to natural disasters: every year hundreds of people lose their lives and thousands more are affected by hydrometeorological disasters. The frequency and severity of extreme events such as floods, landslides and droughts are projected to increase due to climate change. Such events will undermine our country's development efforts, which have already faced many challenges.

In recent decades, we have experienced several unfortunate events, including the civil war, that have decreased institutional capacity in Afghanistan. The quality of key public services has deteriorated throughout two decades of war, turmoil, and insecurity. Meteorological and hydrological services, which are critical for almost all socioeconomic sectors in Afghanistan, were no exception. Whereas these services had once been among the best in the region, the Government of Afghanistan has had to rebuild their capacity from scratch.

With support from partners, the Afghanistan Civil Aviation Authority's Afghanistan Meteorological Department (AMD) and the Ministry of Energy and Water (MEW) have regained basic capacity during the last couple of years. AMD is now able to issue basic warnings for hydrometeorological disasters such as floods, flash floods, heavy rain, dust storms, heat waves, and cold waves. Likewise, MEW is now equipped with the basic capability to monitor hydrological parameters. Rebuilding services such as these is an ongoing effort and will require systematic and holistic investment to boost the capacity of the Government of Afghanistan to provide these essential services to all of its citizens and key economic sectors.

It is, therefore, my great pleasure to introduce "Strengthening Hydromet and Early Warning Services In Afghanistan: A Road Map," which offers strategic direction to my country on how hydromet and early warning services in Afghanistan can be strengthened and used more effectively. The practical value of this report cannot be overstated, as it comes at a time when weather and climate change consequences, if left unaddressed, will significantly hinder the country's social and economic development.

A robust set of findings and recommendations in this roadmap lays the foundation for the country's future strengthening efforts. It also paves the way for improvements and modernization in both AMD and MEW's Water Resources Department - two key agencies for such efforts in Afghanistan.

I would like to thank the World Bank team who helped prepare this roadmap. I am very excited about this ambitious new stage in the development of effective hydromet and early warning services in Afghanistan, and I look forward to its successful implementation.





**Mahmood Shah Habibi**Head, Afghanistan Civil Aviation Authority

## **Foreword**

Afghanistan is highly vulnerable to hydro-meteorological disasters and is ranked second among low-income countries on the Global Climate Risk Index in terms of the number of fatalities from natural disasters between 1980 and 2015. Droughts affect a significant proportion of the population while floods cause the most economic damage among weather hazards affecting the country.

A changing climate magnifies these risks and the incidence of extreme weather events, such as heat waves, floods, and droughts, creating climate-induced disasters such as Glacial Lake Outburst Floods, avalanches, and rainfall-induced landslides. World Bank studies show that in the case of a lack of action, climate change related impacts can push an additional 62 million people in the South Asia Region into extreme poverty by 2030, with the risk of more than 40 million internal climate migrants by 2050.

The current drought situation in Afghanistan exemplifies this trend – drought conditions over recent years have led to severe crop shortfalls in many regions that have been chronically food insecure and have so far led to the displacement of more than 150,000 people.

Establishing accurate and timely hydromet, early warning and climate information services is urgently needed in Afghanistan to minimize human and economic losses. After many years of civil strife, Afghanistan is making progress towards rebuilding its hydromet and early warning institutions and recognizes the importance of quality public services. In addition to reducing loss of life and damage to assets, the productivity of key economic sectors in the country, such as agriculture, water resources management, transport, and energy depends on the availability and access to quality weather, water, and climate information services

This Strengthening Hydromet and Early Warning Services in Afghanistan: A Road Map utilizes the hydromet value chain as a framework to identify bottlenecks and benchmark relevant best practices to strengthen and modernize hydromet services. It is a particularly timely resource and is noteworthy in bringing together multiple sectoral and service delivery agencies towards a common strategic direction.

Showcasing World Bank experience, this report indicates that although the price tag of modernizing and sustaining National Meteorological and Hydrological Services (NMHs) is considerable, the rewards for the country and its citizens is much higher, with each dollar invested yielding more than US\$4 in avoided losses.

The Road Map presents a pathway of action that the Government of Afghanistan could take to transform its NMHSs into robust, professional agencies capable of delivering the right information to the vulnerable people at the right time.

**Ede Ijjasz-Vasquez**Senior Director, Social,
Urban, Rural and
Resilience Global Practice
The World Bank Group



Shubham Chaudhuri Country Director Afghanistan, South Asia Region, The World Bank

Group

Schandhum

Acknowledgments	ii
Forewords	iii
Abbreviations	xi
Executive Summary	xi
Introduction to Geographical Features and Weather, Climate and Hydrological Hazards	1
2. Weather and Climate Risks	5
3. Socioeconomic Impacts of Hydromet Hazards	11
4. Assessment of User Needs for Weather, Climate, and Hydrological Services	15
5. Institutional and Organizational Analysis	17
5.1 A Brief History of the Afghanistan Meteorological Department	17
5.2 A Brief History of the Water Resources Management Department	19
6. Current Status of AMD, WRD-MEW, and Stakeholders 6.1 Service Delivery Systems	
6.1.1 Public Weather Services System	23
6.1.2 Disaster Management Services System	24
6.1.3 Aviation Services System	25
6.1.4 Water Management and Flood Forecasting Services System	25
6.1.5 Agricultural Services System	26
6.1.6 Climate Services System	28
6.2 Quality Management Systems	28
6.2.1 Institutional Management Systems	28
6.2.2 Operational Management Systems	29
6.3 Capacity Building	30
6.4 Monitoring and Observation Systems	30
6.4.1 Global Data System	31
6.4.2 National Data Systems	31
6 17 Unnar Air Systam	70

(	6.4.4 Radar System	40
(	6.4.5 Use of Remote Sensing Products	40
	6.4.6 Data Management and Archiving Systems: Data Collection System, Quality System, and Storage and Archiving	. 41
	ICT Systems: Telecommunication System (Data Exchange Distribution System, Transmission)	43
6.6	Modeling Systems	44
(	6.6.1 Global and Regional NWP Systems.	44
6.7	Objective and Impact Forecasting and Warning Systems	44
(	6.7.1 Severe Hazard Forecasting Systems	44
(	6.7.2 Very Short- and Short-Range Forecasting Systems	49
(	6.7.3 Medium- and Long-Range Forecasting Systems	50
6.8	Current System	50
	odernization of Meteorological and Hydrological Services and Early rning Systems	53
7.1 V	/alue Chain Approach	53
7.2 [	Development Partners and Cooperation	57
,	7.2.1 Regional Initiatives	. 57
,	7.2.2 International Initiatives	58
8. P	roposed Road Map for Modernization of AMD and WRD-MEW	59
	Delivery of Services	
ě	8.1.1 Strengthening Public Weather, Climate, and Hydrological Services	62
8	8.1.2 Developing a Comprehensive National Drought Monitoring Program	62
8	8.1.3 Development of a National Framework for Climate Services	63
8.2	Institutional Strengthening and Capacity Building	63
8	8.2.1 Institutional Strengthening	63
8	8.2.2 Capacity Building	64
	Modernization of Observation Infrastructure, Data Management Systems, Forecasting	65
8	8.3.1 Meteorological Observation Infrastructure	65
8	8.3.2 Hydrological Observation Infrastructure	66
ě	8.3.3 Data Management, Communication, and ICT System	66
ě	8.3.4 Meteorological Forecasting	66
ě	8.3.5 Hydrological Forecasting and Hydrological Decision Support System	67

9. Road Map Scenarios	<b>71</b>
9.1 Scenario 1: Advanced Modernization	72
9.1.1 Enhancement of the AMD and MEW Service Delivery Process	<i>72</i>
9.1.2 Institutional Strengthening and Capacity Building	<i>73</i>
9.1.3 Modernization of Observation Infrastructure, Data Management Systems, and Forecasting	74
9.2 Scenario 2: Intermediate Modernization	78
9.3 Scenario 3: Technical Assistance for High Priority and Immediate Needs	82
10. Socioeconomic Benefits of Improved Hydrometeorological Services and Early Warning Systems	89
11. Conclusions and a Way Forward	91
Annex 1. Required Training Areas	93
Annex 2. Service Delivery Progress Model	94
Annex 3. Observation and Telecommunication Progress Model	96
Annex 4. Forecasting Progress Model	97
Annex 5. Climate Services Progress Model	98
Annex 6. Existing National Strategies and Plans	99
References	101
List of Figures	
Figure 1. Elevation Map of Afghanistan	1
Figure 2. Major River Basins of Afghanistan	2
Figure 3. Economic Activity and Land Use in Afghanistan	4
Figure 4. Köppen Climate Classification Zones of Afghanistan	5
Figure 5. Average Monthly Temperature and Rainfall, Series 1901–2015	6
Figure 6. Spatial Variability of Mean Annual Precipitation	6
Figure 7. Flash Flood Susceptibility Index	7
Figure 8. Afghanistan 100-Year Avalanche Scenario	8

Figure 9. Agricultural Drought Risk, Current Conditions
Figure 10. Agricultural Drought Risk, 2050 Conditions8
Figure 11. Susceptibility Map for Cover Material Landslides in Rapid Evolution9
Figure 12. Overview of Natural Disasters by Province, 201311
Figure 13. Afghanistan Risk Summary12
Figure 14. Financing for Disaster Risk Reduction in the Context of the Mortality Risk Index, 1991–2010 (volumes, US\$ millions)
Figure 15. Proposed Structure of Afghanistan Meteorological Department18
Figure 16. Historical Trend for Hydrometric Active Stations in Afghanistan (World Bank and Water for Life, 201719
Figure 17. Organizational Structure of the Water Resources Department
Figure 18. Generic System of Systems for a Modern NMHS
Figure 19. System-of-Systems Concept of Operational Flood Forecasting by an NHS22
Figure 20. Avalanche Risk Impact23
Figure 21. Agriculture, Industry, and Services in Afghanistan, 2010/1126
Figure 22. AMD Meteorological Monitoring Network31
Figure 23. Precipitation Monitoring Network32
Figure 24. Location of the 26 AWSs Managed by MEW33
Figure 25. Climate Monitoring Network
Figure 26. Snow Monitoring Network35
Figure 27. Agroclimate Monitoring Network
Figure 28. Hydrological Monitoring Network37
Figure 29. Location of Sediment Analysis Laboratories
Figure 30. Data Availability42
Figure 31. Framework for a Hydromet Data-Sharing Platform
Figure 32. Landslide Locations
Figure 33. Sample Three-Day Forecast Produced by AMD49
Figure 34. AMD System of Systems, Current Capacity51

Figure 35. MEW System of Systems, Current Capacity52
Figure 36. Schematic of Global Observing, Telecommunication, Data Processing, Forecasting and Dissemination System
Figure 37. Hydromet Production Value Chain
Figure 38. Schematic of NMHS Modernization
Figure 39. Data Flow in Hydrometeorological Services
Figure 40. Stages and Elements of Hydrometeorological Service Delivery60
Figure 41. Scenario 1 Capabilities of AMD System of Systems75
Figure 42. Scenario 1 Capabilities of MEW System of Systems77
Figure 43. Capabilities of AMD System of Systems
Figure 44. Scenario 2 Capabilities of MEW System of Systems
Figure 45. Scenario 1 Capabilities of AMD System of Systems
Figure 46. Scenario 3 Capabilities of MEW System of Systems
List of Tables
Table 1. Disaster Risk Management and Weather-Sensitive Socioeconomic Sectors Requiring Hydromet Information
Table 2. Hydromet and EW Products and Services Demanded but Not Available
Table 3. Current Rainfall Monitoring Network by Basin32
Table 4. Climate Monitoring Network by Basin
Table 5. Snow Monitoring Network by Basin
Table 6. Hydrometric Monitoring Network by Basin
Table 7. Primary, Secondary and Tertiary Hazards Cascading from  Hydrometeorological Events
Trydroffleteorological Events43
Table 8. Debris Flow in Afghan Districts

Table 11. Scenario 1 Approximate Capabilities for Each AMD System of Systems (%) 76
Table 12. Scenario 1 Approximate Capabilities for Each WRD-MEW System of Systems (%)
Table 13. Scenario 2 Approximate Capabilities for Each AMD System of Systems (%)
Table 14. Scenario 2 Approximate Capabilities for Each WRD-MEW System of Systems (%)
Table 15. Scenario 1 Approximate Capabilities for AMD System of Systems (%)
Table 16. Scenario 3 Approximate Capabilities for MEW System of Systems (%)87
List of Photos
Photo 1: Manual Recording of Synoptic and METAR Observations at Herat Station
Photo 2: Automatic Hydrologic Station
Photo 3: Modern Forecaster Workstation in Cambodia53
Photo 4. Flood Forecasting Center, Met Office, United Kingdom
Photo 5. Modern Public Weather Service Delivery in Indonesia

## **Abbreviations**

ACAA Afghanistan Civil Aviation Authority

**AMD** Afghanistan Meteorological Department

**ANDMA** Afghanistan National Disaster Management Authority

**ASDC** Afghanistan Spatial Data Center

AWS Automatic Weather Station
CAP Common Alerting Protocol

**CBFEWS** Community-Based Flood Early Warning System

**CDC** Community Development Council

CONOPSConcept of OperationsDEMDigital Elevation ModelDRMDisaster Risk ManagementDSSDecision Support System

**EUMETSAT** European Centre for Medium-Range Weather Forecasts

EUMETSAT European Organization for Meteorological Satellites

**EW** Early Warning

**EWS** Early Warning Systems

**FAO** Food and Agricultural Organization

FEWS Flood Early Warning System

**FEWS NET** Famine Early Warning System Network

**FFGS** Flash Flood Guidance System

**GDP** Gross Domestic Product

**GFCS** Global Framework for Climate Services

**GFDRR** Global Facility for Disaster Reduction and Recovery

**GFS** Global Forecasting System

GIS Geographic Information System
GIoFAS Global Flood Awareness System

**GMS** Global System for Mobile Communication

Global Telecommunication System

**HYMEP** Project for Capacity Enhancement on Hydrometeorological Information

Management (JICA)

ICIMOD International Centre for Integrated Mountain Development

ICT Information and Communication Technology

IMMAPInformation Management and Mine Action ProgramIRDPIrrigation Rehabilitation and Development Project

IT Information Technology

JICA Japan International Cooperation Agency

**LiDAR** Light Detection and Ranging

MAIL Ministry of Agriculture, Irrigation and Livestock

METAR Meteorological Terminal Air Report

MEW Ministry of Energy and Water

MoMP Ministry of Mines and Petroleum

MoPH Ministry of Public Health
MPW Ministry of Public Works

**MoU** Memorandum of Understanding

MRRD Ministry of Rural Rehabilitation and Development

MUDA Ministry of Urban Development Affairs

NATO North Atlantic Treaty Organization

NEPA National Environmental Protection Agency
NFCS National Framework for Climate Services

NGO Nongovernmental Organization
NHS National Hydrological Service

NMHS National Meteorological and Hydrological Service
NOAA National Oceanic and Atmospheric Administration

NWP Numerical Weather PredictionO&M Operations and MaintenanceORS Operation Resolute Support

PIREP Pilot Reports

**PWS** Public Weather Service

**QA/QC** Quality Assurance/Quality Control

**QMS** Quality Management System

**RS** Remote Sensing

**SAsiaFFG** South Asia Flash Flood Guidance System

**SCOWLE** Supreme Council on Water, Land and Environment

**SIGMET** Significant Meteorological Information

SIGWEX Significant Weather
SMS Short Message Service

SOP Standard Operating Procedure
SPECI Aviation Special Weather Report

**SMDMHA** State Ministry of Disaster Management and Humanitarian Affairs

**SWE** Snow Water Equivalent

**TAF** Terminal Aerodrome Forecast

**USAID** United States Agency for International Development

USGS U.S. Geological Service
WBG World Bank Group

WMO World Meteorological Organization

WRD Water Resources Department

## **Executive Summary**

### **Country Context**

Hydrological and meteorological (hydromet) data collection and analysis in Afghanistan started in the late 1940s and mid-1950s, respectively. The hydrometric network expanded rapidly in the 1960s and 1970s, reaching a peak of 150 in 1980, and the meteorological network had a similar trajectory. Two decades of war, however, brought instability and insecurity that reduced public resources, capacities, collaboration, and coordination.

The institutional framework governing weather, climate and hydrological (hydromet) services as well as early warning (EW) and disaster risk management (DRM) services did not escape these setbacks. In 1996, Taliban forces sacked the meteorology office, ruining equipment and destroying over 100 years of weather records. Hydroelectric production nearly ceased as turbines were destroyed, floodgates blown open, and transmission lines brought down. The civil war and its aftermath led to the degradation of traditional observation networks, prevalence of outdated and inefficient technologies, and lack of modern instruments and information and communication technology (ICT).

The absence of forecasts and weather information reversed years of development gains in farming and civil aviation operations. In 1998, an Ariana Afghan Airlines flight in route from Kandahar to Kabul in bad weather crashed into a mountaintop, killing 45 people. From 1998 to 2004, a major drought forced nearly 1 million Afghans from their farms and herds into metropolitan areas, impacting half the agriculture land, killing 3 million livestock, and seriously depleting groundwater resources in Kabul and the Kabul Water Basin.

Today, the country is in the process of rebuilding and reorganizing its institutions to better meet the needs of and deliver services to the Afghan people. The existing regulatory, operational, and institutional framework governing hydromet, EW, and DRM provides a basis for developing and implementing effective and efficient products and services. Two main and interrelated challenges, however, are hindering progress in this area in Afghanistan.

First, Afghanistan needs to develop a comprehensive and inclusive national strategy/plan for DRM, hydromet, and EW services to better understand and appreciate these functions and to clearly delineate existing and future roles and responsibilities. Second, institutional communication and coordination needs to be (reestablished and) solidified along the entire hydromet, EW, and DRM value chain. Coordination of observation networks, forecasting, and EW services is essential to avoid duplication, to build economies of scale, and to ensure an effective supply chain in the production and delivery of services. In terms of observation, insufficient coordination among agencies could lead to two or more stations from different agencies installed, in proximity, to observe the same parameters leading

to a significant waste of scarce resources. Similarly, the absence of proper coordination in terms of hydromet products would inevitably lead to having several but incomplete versions of the same products due to gaps in data/information inputs as well as capacity requirements. It is important to note that if two separate agencies issue simultaneous and uncoordinated products, this will create confusion for the users, with potential to lead to endangering safety of life in case of severe weather-related hazards.

Strategically, the stability of Afghanistan, including that of the government and economy, can be an enabling and at the same time a limiting factor in the pace of AMD's development. A key factor affecting stability is, of course, the security in the country which can restrict the implementation of development plans. Very little can be done within any program designed to develop the capacity of AMD, WRD-MEW, and their key stakeholders to prevent the short-term risk. However, as part of a holistic development picture, the program itself can contribute to stability through improved protection of life against hydrometeorological hazards and thus increase trust of the Afghan population that government is doing all it can to protect citizens, particularly through improved food and water security, as well as improving economic prosperity in important sectors such as aviation and land transport.

## Purpose of the Road Map

The purpose of this analytical work is to assess the principal government ministries, departments, and agencies as stakeholders and implementing partners of hydromet and early warning information and services. The driver of this Road Map is end-user needs and the articulated actions and milestones are its markers of success.

Specifically, the Road Map targets government advisors and decision makers with a technical strategic framework for hydromet and early warning services and the resulting socioeconomic benefits. The expectation is for the main service providers to improve their capability and capacity to: (i) produce, manage, translate, and communicate hydromet data and information to stakeholders and end-users; (ii) assist stakeholders and end-users in accessing, interpreting, and utilizing the generated data and information; (iii) help improve the dissemination of and response to warnings for public safety and economic security; and (iv) inform planning and decision making for cost-effective investments in national climate-resilient development.

It is reasonable to expect that by following the logic of the Road Map, the main service providers would be able to respond to the most pressing and common needs of stakeholders and end-users in support of disaster and climate resilience and sustainable socioeconomic development. The Road Map is not meant to provide detailed design features for the lifetime of modernization efforts. Rather, it lays out a strategic pathway with achievable milestones to narrow and eventually close the gaps between the current status of hydromet and EW service delivery, and the level of services that could be provided in Afghanistan following various levels of investment. It models three investment scenarios, based on realistic fiscal and sociopolitical possibilities, for better delivering hydromet and early warning services.

In preparation of the Road Map, the authors widely consulted the literature base, including: Water4Life Draft Roadmap and Technical Assessment Report (2017); ACAA-AMD Strategic

EXECUTIVE SUMMARY

Plan (2017-21); UK Met Office Review (2012); USAID/WMO Afghanistan Early Warning System Project, Phase 1 (2017); WRD Hydrometeorological Activities and Flood Analyses (2016); WBG/GFDRR Disaster Risk Profile-Afghanistan (2017); and WBG Afghanistan Disaster Risk Management and Resilience Program (2017).

# Proposed Modernization of Hydrometeorological and Early Warning Services

The purpose of modernizing hydromet and early warning services is to reduce the socioeconomic risks of weather, climate, and hydrological events, and thus to protect lives and economic/development gains. The situation in Afghanistan is complex in that there are several hydromet and DRM service providers but no early warning services.

The Afghanistan Meteorology Department (AMD) of the Afghanistan Civil Aviation Authority (ACAA), and the Water Resources Department-Ministry of Electricity and Water (WRD-EW) are the principal service providers. The Ministry of Agriculture, Irrigation and Livestock (MAIL) and the Afghanistan National Disaster Management Authority (ANDMA)¹ are the main stakeholder agencies/implementing partners. Important secondary stakeholders include the National Environmental Protection Agency (NEPA), the Ministry of Public Works (MPW), and the Ministry of Rural Rehabilitation and Development (MRRD). The proposed modernization intends to help these organizations fulfil their obligations to users of hydromet information and services by strengthening institutional and technical capabilities and capacities.

Generally, the government of Afghanistan's capacity to value meteorological and hydrological services is limited.<sup>2</sup> MAIL, MRRD, and NEPA informally recognize hydrology and meteorology as important in achieving their respective policy goals, but their strategic plans do not formally include WRD-MEW and AMD. The motivation of these organizations to have access to meteorological and hydrological information and advice can lead them to initiate projects that provide the information they need to conduct their business. Yet this approach can disrupt the cohesion of what should become a common information picture provided by the NMHS.

A typical NMHS is comprised of a "system of systems" as shown below. This generic illustration of a weather, climate, or hydrological system of systems can be used to identify the current status of any NMHS and to visualize investments required component-by-component in each system to achieve a particular level of improvement. The complexity of each system and its subsystems varies depending on the size, level of development, and resources of an individual NMHS. But the system-of-system's building blocks are interdependent. User requirement is an essential ingredient for the design and implementation of the entire system. The first requirement is, therefore, to have staff with the capacity to understand and operate a particular system. This Road Map employs a system-of-systems approach to

<sup>1</sup> Since this Road Map was undertaken, the government of Afghanistan elevated ANDMA to the State Ministry of Disaster Management and Humanitarian Affairs (SMDMHA). In this report, however, it is referred to as "AMD."

<sup>2</sup> Met Office (2012).

#### Objective and impact Actions, service monitoring, and deling system forecasting and warning systems feedback system Monitoring and observing systems Service delivery systems Public weather and Global NWP systems Global data system Service systems for forecasting systems public Regional NWP systems G2G disaster National data systems management Nowcasting system Service systems for service system Limited area model aovernments Surface obs systems Very-short range forecasting system G2G agriculture Nowcasting system Short-range G2G water and Service systems for power manageme Radar system forecasting system services syste Hydro modeling Medium-range forecasting system G2G and G2B aviati and archiving systems services system casting system ITC systems Fxternal data systems Data comms G2G and G2B climate Technology infusion systems services system Computing hardware and software systems External research and development systems Communication systems Institutional management Internal research and systems development systems Public-private cooperative services Operational management Cloud computing Transition research to to key businesses Capacity building Stakeholder institutions End-user training and outreach education and training training $\Box$

#### **GENERIC SYSTEM OF SYSTEMS FOR A MODERN NMHS**

Note: Dark Teal: production systems; Green: delivery systems; Cyan: enabling systems; Dark Green: capacity building; Broken lines: either external or mix of internal and external systems; Solid lines: internal NMHS systems; G2G: Government to Government; G2B: Government to Business. Source: Rogers and Tsirkunov (2013).

arrive at three scenarios for modernizing the Afghanistan Meteorology Department (AMD) and the Water Resources-Ministry of Electricity and Water (AMD-WRD).

A substantial modernization program for any National Meteorological and Hydrological Services should include three components, namely: (i) enhancement of service delivery system; (ii) institutional strengthening and capacity building; and (iii) modernization of observation, ICT, and forecasting infrastructure.<sup>3</sup> The development of this Road Map is in line with this principle. The activities proposed aim to strengthen the AMD and WRD-MEW's institutional basis: to enhance a legal and regulatory framework and to develop the capacity of staff; to technically modernize the observation, ICT, data management, and hydromet forecasting infrastructure and facilities; and, most importantly, to improve the delivery of hydromet and early warning service and information to the population and weather-dependent sectors.

A high-level overview of the major requirements for each component is presented below. It should be noted that in the case of Afghanistan, this collection of activities will be tailor-made to the specific needs of each institution, and the different components under each

<sup>3</sup> Rogers and Tsirkunov (2013).

EXECUTIVE SUMMARY xvii

category will be adjusted to reflect the actual situation at the time of implementation. It may be decided to add other areas of activity or to remove some areas from the list.

#### **ENHANCING SERVICE DELIVERY**

- Developing and implementing a national Strategy for Service Delivery (SSD) that draws on guidance from the WMO Strategy for Service Delivery and its Implementation Plan;<sup>4</sup>
- Establishing communication channels and developing stronger relationships with hydromet users (including through the institutional mechanism between service providers and users) to specify users' needs and priorities and gather feedback, for improving the visibility, utility, and credibility of the hydromet and EW services;
- Developing EW services, including streamlining the mechanism for issuing and disseminating early warnings among the main agencies responsible for EW service provision;
- Enhancing public weather services (PWS) and hydrological services;
- Improving the accessibility and absorbability of vulnerable communities and other critical users to weather water and climate information through multiple ICT and socially relevant modes, and using local languages and simplified communication formats;
- Developing a national framework for climate services (NFCS) guided by the principles
  of the Global Framework for Climate Services (GFCS);
- Delivering specialized services to critical weather dependent sectors, including but not limited to:
  - agriculture services, including an agriculture advisory service (including drought monitoring);
  - hydrological information services for integrated water resources management;
  - services to economy sectors such as energy, urban, transport;
- · Developing a common standard for service delivery across the main service providers; and
- Enhancing services delivery through improved linkages with globa/regional partners and countries in South and central Asia, including through the South Asia Hydromet Forum engagement.

#### INSTITUTIONAL STRENGTHENING AND CAPACITY BUILDING

- Developing a Concept of Operation (CONOPS) to guide and support the transformation of AMD and WRD-MEW in line with the strategic plans and Road Map;
- Building the capacity of staff of service providers in technical and management aspects
  including modern observing networks; use of modern observation networks; innovative
  tools for weather and hydrological forecasting; application of downscaling methods for
  long-range forecasting and climate prediction;
- Developing a national institutional framework for hydromet and EW services in Afghanistan that clarifies the roles and responsibilities for each of the institutions involved in

<sup>4</sup> World Meteorological Organization (2014).

observation, data management, modeling, forecasting, and service delivery of hydromet events;

- Establishing an institutional mechanism between the hydromet and EW service providers, as well as between these services and the users for sharing, data, information, joint product development, and shared capacity enhancement; and
- Introducing a Quality Management System (QMS) to strengthen the internal management and operational systems of the two main hydromet service providers (AMD and MEW), including human resources planning, project and contract management, and financial and procurement capacity.

## IMPROVING OBSERVING NETWORK, ICT INFRASTRUCTURE AND FORECASTING

- Designing new, if necessary, and rehabilitating existing, meteorological and hydrological observation networks operated by AMD, WRD-MEW, MAIL, and MPW through interagency collaboration; and establishing an operational maintenance program;<sup>5</sup>
- Establishing data management systems;
- · Strengthening the ICT infrastructure;
- Establishing an Early Warning System;
- Introducing modern forecasting tools and methodologies, including Ensemble Prediction Systems (EPS) and probabilistic forecasting for weather and hydrological forecasting to produce accurate forecasts with required lead time and spatial resolution depending on end-user requirements, including those for aviation and agriculture pest and disease;
- · Introducing and operationalizing forecast verification methods;
- Introducing downscaling techniques for long-range forecasts and climate prediction;
- Introducing impact-based forecasting to cover severe hazards (e.g., floods, landslides, avalanches, droughts, and heat and cold waves);
- Strengthening dissemination and communication channels and technologies; and
- Establishing a national flood database.

This Road Map lays out three scenarios for modernization. Each contributes in different degrees based on the time and resources available to a system capable of producing and delivering: (i) timely warnings of extreme and hazardous weather events and their potential impacts; and (ii) forecasts for operations and planning in weather and climate-sensitive economic sectors, particularly agriculture, transport (civil aviation), and water resources management.

**Scenario 1: Advanced Modernization.** Investment to bring the capabilities for providing fit-for-purpose data, forecasts, and warning services for the safety of the public and support to develop the most important socioeconomic sectors (long term: seven years).

<sup>5</sup> The ACCA-AMD Strategic Plan 2017-21 proposes the possible integration of meteorological stations and staff of the other ministries with AMD.

EXECUTIVE SUMMARY

**Scenario 2: Intermediate Modernization.** Investment to achieve a modest improvement in the capabilities to provide weather and hydrological services to meet the needs of the most important user communities. For example, disaster management, agriculture, aviation, and water management (medium term: four years).

**Scenario 3: Technical Assistance.** Provision of technical assistance for low cost-high priority activities to improve basic public services by introducing basic, affordable new technologies into and training the staff of AMD, WRD-MEW, and the main stakeholders/implementers for heightened capacities and capabilities (immediate to short term: two years).

## Socioeconomic Benefits of Improved Hydromet Services and Early Warning Systems

In order for AMD and WRD-MEW to improve the quality, diversity, and coverage of their services, they must secure adequate and sustained funding. It is now a common practice for hydromet service providers to undertake a cost-benefit analysis to secure and optimize the use of investment resources. In all of the cases where such analyses have taken place, it has been demonstrated that the benefits of hydromet services are significantly larger than the capital and operational costs needed to modernize, produce, and deliver them. As public services, AMD and WRD-MEW are expected to deliver socioeconomic benefits to the welfare of Afghanistan society. By comparing the costs and benefits of project options over time, an understanding of the relative value of the planned investments can be generated.

To optimize investment benefits, the AMD and WRD-MEW modernization must focus on delivering services using all possible mechanisms and channels to reach the end-users and ensuring that users can productively apply those services.

Recent assessments have applied different methodologies as described in the authoritative publication, *Valuing Weather and Climate: Economic Assessment of Meteorological and Hydrological Services.* This includes further-refined, sector-specific, and benchmarking approaches.

The overall economic benefits of hydromet modernization in Afghanistan was also assessed, the results of which indicate that strengthening of the hydromet and EW services will yield a benefit-cost ratio ranging from 1.45 to 12.86.

It is clear that any enhancement in the capacity and capability of AMD and WRD-MEW will lead to improvements in the generation of services, and thus will lead to benefits both from reducing risks to life and property and from generating economic development. It is possible that a more specific cost-benefit analysis may, for the detailed design and implementation of projects based on the different scenarios offered in the Road Map, be necessary in the future.

<sup>6</sup> WMO, World Bank/GFDRR and USAID (2015).



# 1. INTRODUCTION TO GEOGRAPHICAL FEATURES AND WEATHER, CLIMATE, AND HYDROLOGICAL HAZARDS

fghanistan is a landlocked country situated in South and Central Asia. Its 647,230 square kilometers (km²) are bordered in South and Southeast by the Islamic Republic of Pakistan (2,430 km), in the west by the Islamic Republic of Iran (936 km), in the north by Tajikistan (1,206 km), Turkmenistan (744 km) and Uzbekistan (137 km) and in the far northeast by China (76 km). The country is divided into 34 provinces and subdivided into 398 districts, and the largest city, Kabul, is also the capital.

Arid and ruggedly mountainous, more than half of Afghanistan's territory is 2,000 meters (m) above sea level. The Hindu Kush Mountains divide the country into the Central Highlands, which are part of the

Himalayas and cover two-thirds of the total territory, the Southwestern Plateau, and the small (under 10 percent of the territory) but fertile Northern Plains. The highest point is Mount Noshaq at 7,485 m above sea level (Figure 1).

Small glaciers and year-round snowfields are common; mountain streams feed the major rivers.

The Amu Darya, Hari, Helmand, and Kabul Rivers give rise to five major river basins (Harirud-Murghab, Helmand, Kabul, North, and Panj-e-Amu) and to smaller rivers, tributaries, streams, and lakes (which are small in size and number). Salt marshes are found on the western border. Except for the Kabul River, which flows

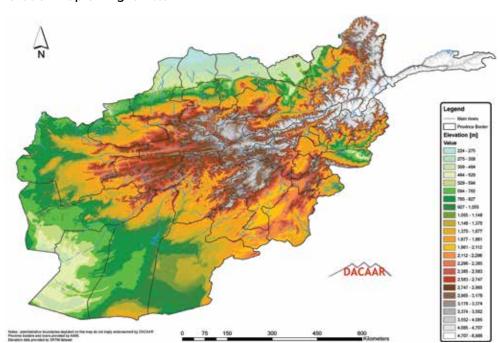


FIGURE 1 • Elevation Map of Afghanistan

Source: www.mappery.com/map-of/Afghanistan-Elevation-Map

Notthern

Notthern

Kabul (Indus)

Legend

River Basins

Amu Darya
Northern

Harirud-Murghab
Helmand
Kabul (Indus)
Non-Drainage Area

FIGURE 2 • Major River Basins of Afghanistan

Source: Favre and Monowar (2004).

east into Indus River and empties into the Indian Ocean, most water bodies flow into inland seas, swamps, or salt flats. (Figure 2). $^7$ 

The most important dams and reservoirs in Afghanistan are the Kajaki Reservoir on the Helmand River, the Arghandab Dam on the Argliandab Tributary of the Helmand River, the Sardeh Dam on the Ghazni River, and the Kelagay Dam on the Darya-ye-Qondoz Tributary of the Amu Darya River.<sup>8</sup>

In Afghanistan, reservoirs are very important to increase water availability, considering seasonal variability of available water resources, whereas river flows depend on annual rainfall and snowmelt that result in a few perennial rivers and many seasonal streambeds carrying water for only a short time. The Hindu Kush snowpack is arguably more important for water resources, agriculture, and livelihoods than direct rainfall, and this is reflected in the relative importance of the two phenomena for flooding and the long-standing requirement for irrigation across many provinces. Changes in seasonal weather, even slightly, can have a substantial

Winter precipitation tends to vary year-to-year as a result of both natural variability and climate change. During the spring, variability of air temperature over the mountains varies the rate of snowmelt, which relates to the propensity for flood and the long-term water availability over the summer. For example, substantially warmer than average temperatures (e.g., those of March 2010) will cause a rapid snowmelt, increased risk of flooding, and damage to dams/ irrigation, and reduce long-term water availability over the summer with negative effects on consistent hydroelectric power generation and agriculture. Colder than average temperatures result in a slower snowmelt, initial problems with downstream water availability, but better long-term conditions over the summer. Water management dovetails with water availability, which is coupled to the weather and climate. The Kajaki Reservoir and Arghandab Dam have served to better regulate flooding after snowmelt in the spring and, arguably, water shortages/drought for the two provinces in the summer with reduced frequency of

impact on the socioeconomic fabric of Afghanistan. The winter snow determines the total snowpack-related water availability for any given year, and drought has a critical influence on this.

<sup>7</sup> http://www.afghanistans.com/Information/RiversLakes.htm

<sup>8</sup> Ibid.

the river failing in its lower reaches, except during extremely dry years.

Due to human interventions, mostly irrigation, the natural flow patterns have been disturbed, resulting in longer dry periods across the region. Irrigation uses over 99 percent of water [about 24,000 million cubic meters (m³)] in Helmand and Kandahar. Agricultural regions are supplied by 300 miles of concrete lined canals which were built to distribute reservoir water. However, on average, the estimated available surface water per capita is 2,480 m<sup>3</sup> a year, comparing favorably with neighboring countries. Nearly 90 percent of all irrigation systems in Afghanistan are traditional schemes, usually canal networks built by farmers themselves and operated communally. While enabling widespread agriculture in an otherwise arid environment, infrastructures such as reservoirs and canals are in poor shape, limited in capacity, and limited in number. Thus, it is difficult to control/store snowmelt for agricultural use and for water control to prevent/ reduce flooding. The canal management system has substantially collapsed, and the irrigation systems are in worse repair. Of the traditional canal structures, 46 percent are damaged and completely silted, this being exacerbated by climate-related desertification across the country and the consequent increased frequency and intensity of dust storms.

There are few surface water bodies in Afghanistan. Groundwater, however, is usually abundant in quaternary aquifers along all major river valleys. In their lower reaches, groundwater is frequently saline or brackish and not usable for drinking water or irrigation, and exacerbated by overconsumption in large agricultural areas. Traditional small-scale irrigation systems are village operated and usually rely on diverting the direction of local streams. Larger informal operations are required for the plains and are typically a united effort between villages, coordinated by each village's water master. This can mean that water access is inequitable, and variable meteorological conditions can exacerbate or even create tension within the rural community.

Traditional irrigation methods (mostly the flooding of fields) are wasteful. Resultant inefficiency again increases the sensitivity of both the local populace and agricultural sector to marked variations in weather and seasonality. The increased implementation of diesel

pump wells, while increasing water availability locally, have reduced the overall water table within catchments and the overall availability of water. Small-scale water management is most relevant in rural communities dominated by small farms owned or rented by individuals. Water is limited due to drought and a falling water table. As the amount of water is critical in determining what crops can be cultivated, it can be a major cause of local, provincial, and regional disputes. Improved access to safe drinking water for the urban and rural population is an important priority that is related to the weather and requires AMD oversight.<sup>9</sup>

Decades of war marred the natural topography and reversed the gains in electric development. In eastern and southeastern Afghanistan, forest covered about 2 million hectares (about 5 million acres), or about 4.5 percent of the country, before the war. The ravages of war, the scarcity of fuel, and the need for firewood for cooking and heating have caused rapid deforestation. Prior to the civil war, less than 10 percent of the country's hydroelectric potential had been developed. After the war began, hydroelectric production dropped off almost completely as turbines were destroyed, floodgates blown open, and transmission lines brought down. By the mid-1990s, private diesel generators were about all that remained of 75 years of electric development.<sup>10</sup>

Nearly 85 percent of Afghanistan's territory is not arable. The small arable fraction, which largely is used for sheep and goat grazing, and the transport infrastructure supporting it, are highly sensitive to weather events, as are several other sectors (Figure 3).

Afghanistan is prone to many hydrometeorological hazards that have adversely affected the lives, property, and livelihoods of the Afghan people for centuries. The most devastating hazards in terms of frequency, destruction, and human loss include floods, flash floods, droughts, landslides, avalanches, and extreme heat and cold. Wars and civil conflicts have increased the vulnerability of the Afghan people to natural disasters.

<sup>9</sup> Met Office (2012).

<sup>10</sup> www.afghanistans.com/Information/Climate.htm

Land Use and Economic Activity

Links 61

Final processor

Control put

FIGURE 3 • Economic Activity and Land Use in Afghanistan

Source: Met Office (2012).

Note: Agricultural activity is highly correlated to river valleys and associated irrigation systems (shown in pink). Right: Aerial photograph over the Helmand River Basin, showing a ribbon of agricultural land mirroring the Arghandab River course and irrigation system amidst arid desert.

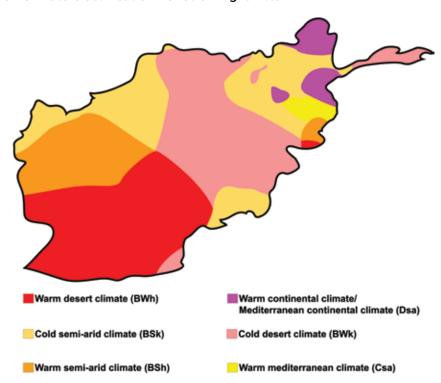
## 2. WEATHER AND CLIMATE RISKS

fghanistan has a typical inland climate, arid and semiarid steppe with hot summers and cold winters. The lower parts of the country have a semiarid or desert climate. Along the border with Iran hot, dry, dusty winds are among the most unpleasant features of the summer weather. Afghanistan has clearly defined seasons: summers are hot, and winters can be very harsh, particularly in the mountains. Summer temperatures as high as 49 degrees Celsius (°C) have been recorded in the northern valleys. Midwinter temperatures as low as -20°C are common in the Hindu Kush region. The climate in the highlands varies with elevation (Figure 4).

Temperatures can range widely in a single day, from freezing conditions at dawn to the upper 30s°C at 12 noon. Since 1960, the average annual number of hot days and nights has increased by almost 7 percent, and the average annual number of cold days and nights has decreased by approximately 3 percent. Mean annual temperature variation is expected to increase by 1.1–2.0°C by 2035.

11 Deltares (2016).

FIGURE 4 • Köppen Climate Classification Zones of Afghanistan



Source: Derived from: Peel et al. (2007).

Temperature Rainfall

FIGURE 5 • Average Monthly Temperature and Rainfall, Series 1901-2015

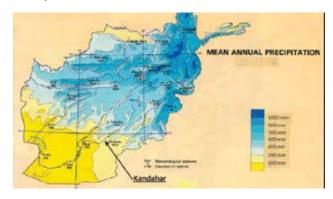
Source: World Bank Group Climate Change Portal. Accessed August 2018. http://sdwebx.worldbank.org/climateportal/

Weather is the most volatile during the winter and spring, and most of the precipitation falls between October and April (Figure 4). The deserts receive less than 100 millimeters (mm) of rain a year, whereas the mountains receive more than 1,000 mm of precipitation, mostly as snow. Frontal winds sweeping in from the west may bring large sandstorms or dust storms, while the strong solar heating of the ground raises large local whirlwinds. Some areas become isolated with the onset of autumn's first snowfall and remain isolated until the spring thaw. In the most severe cases, this can mean up to and beyond six months a year of isolation.

The influence of the Mediterranean Sea reaches all the way to Afghanistan, sending depressions that bring the winter precipitation. The high mountains to the south and east shield Afghanistan from the summer rains brought to India and parts of Pakistan by the southwest monsoon. Almost no rain falls from June to October. Sunshine ranges from six to seven hours a day in winter to as much as twelve to thirteen in summer.<sup>12</sup>

The snow and glaciers in the Hindu Kush and Himalaya Mountains are a major source of freshwater. They provide the basis for livelihoods for an estimated 210 million people, including those in Afghanistan.

FIGURE 6 • Spatial Variability of Mean Annual Precipitation



Source: Met Office (2012).

Afghanistan's relatively dry climate further accentuates the significance of its rivers for people's survival according to the International Centre for Integrated Mountain Development (ICIMOD).

Water availability in Afghanistan is unequally distributed over time and space (Figure 5 and Figure 6). While some areas have an abundance of water, others are drier. Long periods of draught can be followed by intense rainfall with catastrophic consequences. This causes the country to suffer from two rather contrary threats: water shortages, often amounting to serious drought, and water excess, causing frequent destructive floods.<sup>13</sup>

<sup>12</sup> Afghanistan Committee (Accessed August 2018). <u>www.afghanistan.no</u>

<sup>13</sup> Beekma and Fiddes (2014).

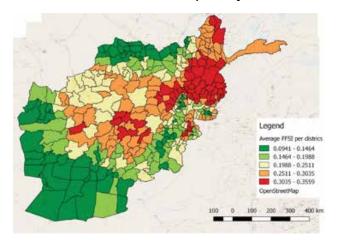
Since 1960, the average rainfall in Afghanistan has declined by an average of 2 percent per month per decade.<sup>14</sup> Given the projections of rainfall and average temperatures, the hydrologic impact is expected to result in a drop of water resource reserves leading to: (i) reduced flows of major rivers due to localized and periodic drought; and (ii) exacerbation of the risk of a shortage of drinking water by 2025.

The main hydrometeorological risks are floods, drought, landslides, and avalanches. The high altitudes, poor soil, harsh climate, and political turmoil amplify the impact of variances in temperature and precipitation, negatively affecting both agricultural productivity and road conditions for access to markets. Afghanistan consistently ranks high on the Global Climate Risk Index, and each year weather-related hazards affect an estimated 500,000.

Floods and flash floods are the most destructive weather-related hazard.<sup>15</sup> Snowpack melt can cause the five major river basins to flood and can damage dams and irrigation channels. This seasonal riverine flooding can be exacerbated by warmer than average temperatures moving across the Hindu Kush in the spring that result in a faster snowmelt. It usually overwhelms infrastructure, including water management systems. In contrast, storms chiefly in the winter and spring produce intense rainfall and relatively localized flash floods that affect individual provinces. The intensity and frequency of the rainfall events and the size of the watershed characterize the type of flood. Afghanistan's mountainous terrain and steep valleys mean many areas are prone to flash flooding, especially in the central and northeast regions. Figure 7 shows the Flash Flood Susceptibility Index per administrative unit (districts), as developed by an independent institute for applied research in the field of water and subsurface, Deltares (green being the lowest and red the highest).

Deltares' analysis of Afghanistan's flood impact yields an estimated annual number of affected persons at over 100,000 and flood damages of US\$53 million. Based on hazard projections of Afghanistan's future climate, Deltares forecasts that future flood risk will increase substantially. More of the population will be

FIGURE 7 • Flash Flood Susceptibility Index



Source: Deltares (2016).

Note: Average per administrative unit (districts), median values.

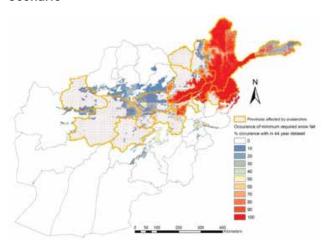
exposed to flooding (200,000–300,000 annually in 2050), and more assets will be at risk of damage (US\$300–US\$700 million annually in 2050). Afghanistan's rate of flood deaths compared to the population's flood exposure is one of the highest in the world. Heavy rains in 2014 caused extensive flooding and trigged landslides in the province of Badakhshan that killed over 350 people. Recurrent floods have not only become violent, but also cause soil erosion. Flooding also impacts the spread of malaria and other waterborne diseases.

Avalanches are Afghanistan's third deadliest natural hazard, after earthquakes and floods. Strong snowfall and the resulting avalanches in Afghanistan's many mountainous regions cause significant loss of life and damage to infrastructure, property, and livestock. Avalanches kill dozens of people each year, and in 2015 severe snowfalls led to avalanches which killed almost 300 people. Fifteen percent of Afghanistan's road network is exposed to avalanches, and roads through mountain passes are frequently closed. Afghanistan's avalanches are challenging to model due to variables of topography, terrain morphology, and snow properties. Accurate avalanche prediction also requires the collection of a continuous time series of weather and climate data, with decades of historical data to compare against, which Afghanistan unfortunately lacks. Avalanches occur in Afghanistan's central and northeastern provinces. Overall, 2,700-35,000 people are at risk of death due to snow avalanches, with 1,100-11,200 at risk of injury. Of Afghanistan's current population,

<sup>14</sup> Deltares (2016).

<sup>15</sup> Met Office (2012).

FIGURE 8 • Afghanistan 100-Year Avalanche Scenario



Source: Deltares (2016).

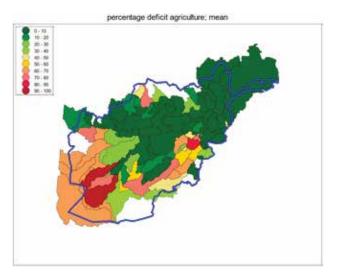
*Note:* Orange: provinces with a record of avalanche events; mapped occurrence of snow water equivalency values with sufficient annual snowfall for a 100-year avalanche scenario.

8 percent is potentially exposed to avalanches under the 100-year avalanche scenario (Figure 8).

Thunderstorms are generally localized events in Afghanistan, affecting the country on the provincial and district scale during the winter and spring (though some do occur infrequently over the summer and autumn). Thunderstorms have the potential to destroy or disrupt key nodes of an electricity supply network.

Drought is a major risk in Afghanistan, and droughts have been recorded in every part of the country. Rainfall is scarce and unpredictable, and a small snowpack resulting from a dry winter can result in low reservoir levels, dry streams, and shortages of potable and irrigation water and can lead to food shortages and socioeconomic problems (the case in 2017/18). Growing urban and rural population will further stress water supply. A drought in 1970/71 affected nearly the entire country and caused displacement of people and food shortages. A major drought from 1999 to 2004 affected millions and forced entire villages to abandon their lands and flee to cities as refugees. Groundwater levels in Kabul and elsewhere in the basin are still recovering. Drought conditions prevailed for almost five years, resulting in the loss of more than 50 percent of the pasture land, affecting approximately 3 million livestock, and necessitating humanitarian assistance for almost 1 million Afghans. The threat of displacement

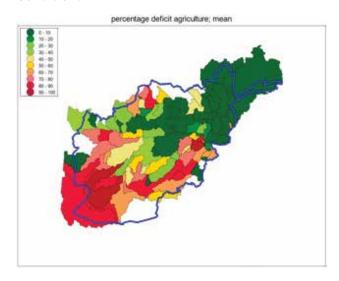
FIGURE 9 • Agricultural Drought Risk, Current Conditions



Source: Deltares (2016).

Note: Expected annual water shortage (%).

FIGURE 10 • Agricultural Drought Risk, 2050 Conditions

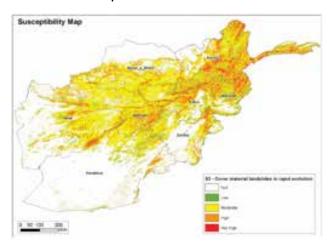


Source: Deltares (2016).

Note: Expected annual water shortage (%).

and migration from the affected areas (mainly in the northern regions) has triggered the fear of a situation similar to the 1999-2004 drought, with the ensuing social problems. The immediate economic impact of droughts is difficult to determine. There is a time lag between meteorological drought and drought losses due to buffers such as reservoirs, farmers' financial reserves, and groundwater reserves (Figure 9 and Figure 10).

FIGURE 11 • Susceptibility Map for Cover Material Landslides in Rapid Evolution



Source: Deltares (2016).

Landslides and mudflows occur frequently in Afghanistan, but many are low-impact events or highly localized and are not comprehensively indexed. Afghanistan experiences three types of landslides: bedrock landslides in slow evolution, bedrock landslides in rapid evolution (often induced by earthquakes), and cover

material landslides in rapid evolution (e.g., debris flows and mudflows). Afghanistan's northeast and central provinces are most at-risk to landslides (Figure 11).

Other hazards include plant diseases and pests (e.g., Baluchistan melon fly, Colorado potato beetle, and Moroccan locust), which are a major source of annual crop losses. About 80 percent of Afghanistan's population relies on agriculture for food and income, and pests are a key contributor to food insecurity.

Average air quality (e.g., particulate matter) in the region is poorer than the global baseline, and the weather can cause significant variability across Afghanistan due to pollution in urban areas and dust storms in rural areas. A 2005/06 study concluded that 60 percent of the population is exposed to elevated concentrations of particulate matter (fine anthropogenic dust), nitrous oxide, and sulphur dioxide, which cause an estimated excess in annual mortality of 2,000 people.<sup>16</sup>

<sup>16</sup> Met Office (2012).



# 3. SOCIOECONOMIC IMPACTS OF HYDROMET HAZARDS

fghanistan is a low-income country with a very high-risk profile. The country's low level of socioeconomic development makes it extremely vulnerable to disaster, with several notable contributing factors. Decades of disasters have undermined the country's coping mechanisms and protective capacity; this increases the likelihood that hazards turn into disasters with large humanitarian and economic consequences. While natural hazards and disasters do not necessarily cause conflict in and of themselves, natural disasters can exacerbate the challenges people already face in fragile states, create new risks, and add stress to an already weakened governance system while fueling grievances. B

The country is highly prone to intense and recurring natural hazards due to its geographical location and years of environmental degradation, resulting in the frequent loss of lives, livelihoods, and property. Since 1980, hydromet-related disasters have affected 9 million people, causing over 20,000 fatalities<sup>19</sup> and making Afghanistan the second-deadliest developing country for hydromet hazards.

Geophysical and weather-related events were responsible for half of all deaths in Afghanistan between 1980 and 2015: for every 1 million inhabitants, 1,150 died.<sup>20</sup> While earthquakes caused the highest loss of life (9,236) from 1970 to 2012, hydromet disasters had significant impacts. Drought impacted approximately two in three Afghans (6.5 million of 9.3 million total population) and flooding caused about two-thirds of all economic damages (US\$396 million of US\$597 million total losses).<sup>21</sup>

Figure 12 illustrates the casualties and losses due to natural disasters by province. Floods are the most

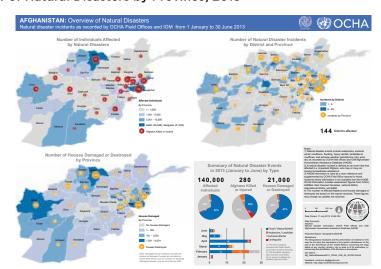


FIGURE 12 • Overview of Natural Disasters by Province, 2013

Source: OCHA HumanitarianResponse.Info. (Accessed August 2018).

<sup>17</sup> Kellett and Caravani (2013).

<sup>18</sup> GFDRR (2017).

<sup>19</sup> GFDRR (2017).

<sup>20</sup> GFDRR (2017).

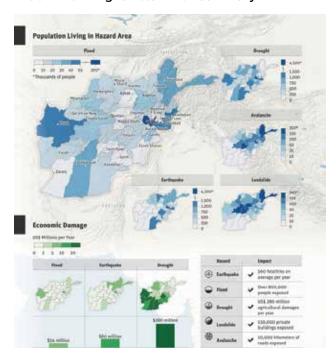
<sup>21</sup> EM-DAT. Accessed August 2018.

frequent natural hazards, historically, causing average annual damages of US\$54 million; large flood episodes can cause over US\$500 million in damages. Earthquakes have caused the highest fatalities historically; since 1980 more than 10,000 people have been killed due to earthquakes. Droughts have affected 6.5 million people since 2000. An extreme drought could cause an estimated US\$3 billion in agricultural losses and lead to severe food shortages across the country. Three million people are exposed to very high or high landslide hazard risk, and 2 million people are exposed to avalanches (Figure 13).

Climate change also poses a threat to Afghanistan's natural resources. The vast majority of Afghans (approximately 80 percent) depend on natural resources for their livelihoods. Climate change and natural disasters, therefore, significantly impact growth prospects. The most obvious is the impacts of floods and droughts on agricultural productivity and the transport network supporting the agriculture sector.

Over the last 20 years, Afghanistan has received only US\$22 million in disaster risk reduction funding, while having one the highest mortality risk ratings in the world (Figure 14). Clearly, aid financing in the country has had its challenges over these two decades, with conflict and a testing environment for aid actors, but surely in the years since 2001 and with the subsequent state-building efforts, more could have been set aside

FIGURE 13 • Afghanistan Risk Summary

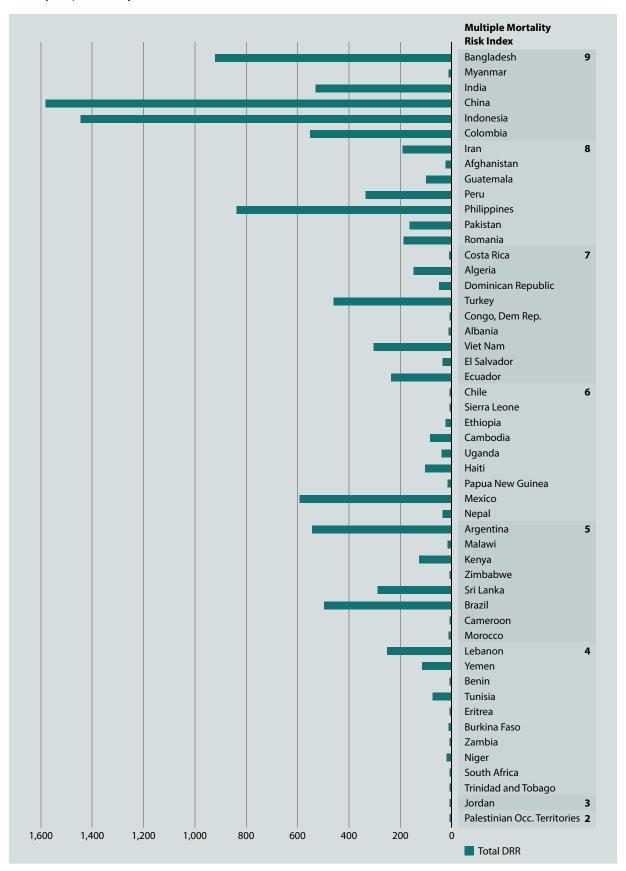



Source: GFDRR (2017).

to reduce disaster risk. In 2010 alone, more than US\$6.7 billion was spent in Afghanistan in total aid just by donors reporting to the OECD Development Assistance Committee.<sup>22</sup>

<sup>22</sup> Kellett and Caravani (2013).

FIGURE 14 • Financing for Disaster Risk Reduction in the Context of the Mortality Risk Index, 1991–2010 (volumes, US\$ millions)





# 4. ASSESSMENT OF USER NEEDS FOR WEATHER, CLIMATE, AND HYDROLOGICAL SERVICES

ational Meteorological and Hydrological Services (NMHSs) are public agencies mandated to provide public meteorological and hydrological information and warning services, although some may also provide commercial services. Similarly, National Hydrological Services (NHSs) are national public agencies mandated to provide basic hydrological information and warning services to the government, the public, and the private sector, in support of protecting lives and livelihoods. NHSs aim to fulfil the state and public need for robust water monitoring, data management and prediction, providing authoritative and actionable information on hydrometeorological trends and extremes. NHSs also deliver socioeconomic benefits through improved water resources management and disaster risk management.

Table 1 captures the socioeconomic sectors whose outputs are sensitive to weather and climate conditions.

The result of a quick hydromet end-user survey shows that the following are the most demanded hydrometeorological (hydromet) data, products, and information. Data include snow, rain, temperature, relative humidity, evaporation, river stage/discharge, and satellite data. Products and information include weather forecasts, climate change projections, flood forecasts, hydromet-related early warnings, drought prediction, flood hazard maps, and extreme temperature prediction. In addition, avalanche forecasts, avalanche hazard maps, landslide forecasts, landslide hazard maps, pest and disease outbreak maps, desertification hazard maps, lightning advisory, forest fire advisory, and some aviation weather services (e.g., Significant Meteorological Information (SIGMET) and Significant Weather (SIGWEX) reports) are demanded but currently not available (Table 2).

## **TABLE 1 • Disaster Risk Management and Weather-Sensitive Socioeconomic Sectors Requiring Hydromet Information**

- 1. Disaster risk management (floods, avalanches, landslides, drought, extreme temperatures, pest and disease outbreaks)
- 2. Water resources management
- 3. Irrigated agriculture
- 4. Rain-fed agriculture
- 5. Climate resilience and adaptation
- 6. Energy planning, development, and management
- 7. Watershed management
- 8. Environment management
- 9. Surface water quality management and water pollution control
- 10. Desertification
- 11. Forestry

- 12. Groundwater management
- 13. Health
- 14. Insurance
- 15. Land transportation
- 16. Aviation
- 17. Construction
- 18. Land use and planning
- 19. Media
- 20. Education
- 21. Mining
- 22. Regional and international cooperation
- 23. Research and development

Source: Water for Life Solutions (2017).

#### TABLE 2 • Hydromet and EW Products and Services Demanded but Not Available<sup>23</sup>

- 1. Early warning system and services
- 2. Flood forecasts
- 3. Flood hazard maps
- 4. Drought forecasts
- 5. Drought hazard maps
- 6. Avalanche forecasts
- 7. Avalanche hazard maps
- 8. Landslide forecasts

- 9. Landslide hazard maps
- 10. Extreme temperature hazard information
- 11. Pest and disease outbreak maps
- 12. Desertification hazard maps
- 13. Lightning advisory
- 14. Forest fire advisory
- 15. SIGMET reports
- 16. SIGWEX charts

Three-quarters of respondents were not satisfied with the current services/data provision. This low level of satisfaction can be attributed largely to two factors:

- The existing hydromet system does not provide the required data to produce user-needed products and services.
- Hydomet agencies have low capacity to generate products and to deliver services.

Most of the hydromet end-users do not fully understand what data and information they need for their

respective application areas, or how to apply such information. Moreover, there is no system/platform for users to communicate their needs to the hydromet agencies (i.e., service providers).

The overall level of user satisfaction with the data and products needs to be significantly improved.

23 Ibid.

## 5. INSTITUTIONAL AND ORGANIZATIONAL ANALYSIS

#### 5.1 A Brief History of the Afghanistan Meteorological Department

Meteorology has been a part of the Afghan government for more than six decades. The Afghanistan Meteorological Authority was established in 1955 under the Ministry of Transport and Civil Aviation. With the creation of the Afghanistan Civil Aviation Authority (ACAA) in 2013, the name was changed to the Afghanistan Meteorological Department (AMD), and it functions as part of the ACAA. AMD is one of the most critical and important departments of ACAA and is responsible for the provision of nationwide meteorological services, including: monitoring weather and collecting data; providing forecasts and early warnings; archiving and providing climate data; providing public weather services; and providing meteorological services for agriculture and transportation (including civil aviation).

The intervening war years, however, delivered setbacks to meteorological services in the country. The Taliban believe weather forecasting is a form of sorcery and ban it; in 1996, Taliban forces sacked the meteorology office, ruining equipment and destroying over 100 years of weather records. The civil war and its aftermath led to degradation of traditional observation networks, prevalence of outdated and inefficient technologies, and lack of modern instruments and ICT. The absence of forecasts and weather information reversed years of development gains in farming and civil aviation operations.

As a result, AMD makes limited use of numerical weather prediction (NWP), which is the forecasting tool widely used by National Meteorological and Hydrological Services (NMHSs) to produce basic public forecasts. It has no technical means to run forecasts with less

than six hours lead time (nowcasting), which are particularly important for quick onset severe hazards such as flash floods. AMD has no ability to produce seasonal outlooks, which are intrinsic to agriculture and water resources management planning and to climate projection. The current number of forecasters is too low and their capability insufficient to provide operational, 24/7 forecasting services, and to develop and test new products. In Afghanistan, at least five observers and a team leader are required to run a 24/7 shift at international airports, while for forecasting and guidance, a team of one manager and at least ten forecasters is required to run two 24/7 shifts at the AMD headquarters.

AMD has 140 staff, 75 of whom work in remote locations in 28 stations. Three of the staff have a master's degree, 28 have a bachelor's degree, 33 have a two-year degree and 37 have a technical school degree. The staff is distributed as follows: 33 forecasters at the forecast division in Kabul, 15 at the executive management, 9 at the research division, 22 at the installation division, 9 at observation network division, and 52 in stations. Four forecasters and six observers in Hamid Karzai International Airport are working parallel with Operation Resolute Support<sup>24</sup> staff to provide aviation meteorology services, but in other international airports NATO-RS Met units cover the needs. By 2021, AMD plans to have 92 observers, 24 forecasters, 14 maintenance and installation technicians, 32 aviation observers, 18 aviation forecasters, 6 IT specialists, and 10 staff for external relations, finance, agrometeorology, and hydrometeorology.

<sup>24</sup> Operation Resolute Support is a NATO-led, noncombat mission to train, advise, and assist the Afghan National Defense and Security Forces (ANDSF). It was launched on January 1, 2015, and currently comprises around 16,000 personnel from 41 NATO allies and partners. NATO-RS operates with one "hub" (Kabul/Bagram) and four "spokes" (Mazar-e-Sharif in the north, Herat in the west, Kandahar in the south, and Laghman in the east). https://rs.nato.int/about-us/mission.aspx

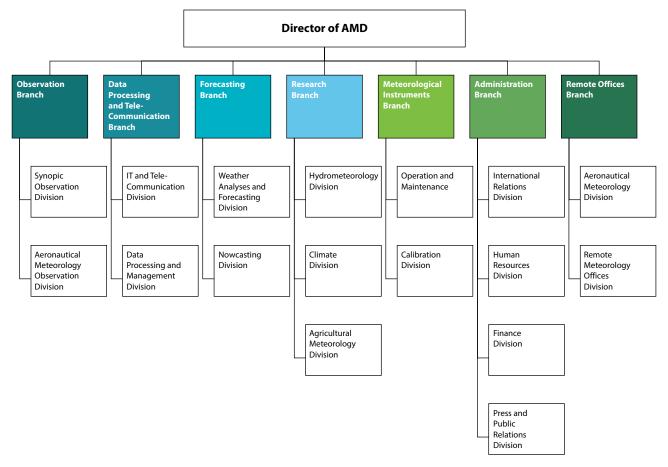


FIGURE 15 • Proposed Structure of Afghanistan Meteorological Department

Source: Government of Afghanistan (2016a).

AMD's current five branches are: Executive Management, Forecasting, Observation Network, Meteorology Research and Installation. The proposed structure of AMD Under the ACAA-AMD Strategic Plan 2017–21, there would be seven branches: Observation, Data Processing and Telecommunication, Forecasting, Research, Meteorological Instruments, Remote Offices and Administration (Figure 15).

There is no legislative act regulating meteorology. According to the ACAA-AMD Strategic Plan 2017-21, AMD is Afghanistan's only recognized, responsible, and authorized agency for the provision of the meteorological operations, services, and information. However, government agencies operate parallel in situ observation networks and disseminate information.

The same Strategic Plan states the Vision of AMD as: "Covering Afghanistan's public weather service needs by establishing a competent meteorology service

aligned with the WMO standards, both for strengthening hydrometeorological disaster resilience of the country and answering the national and international stakeholder needs."

The Mission of AMD is stated as: "Providing nationwide meteorological services; making weather observations; providing forecasts and early warnings; providing climatological data, archive data; communicating these to the public; providing meteorological needs of Afghanistan for agriculture, transportation, civil aviation for decision makers, user communities, and all related sectors."

AMD's mandate is to provide observational data and forecast products to support all activities in the country—among others, transportation (including civil aviation), agriculture, business, urban and rural life, and social and cultural activities. Further, the National Flood Policy and Strategy (2011) designates AMD as the sole agency responsible for flash flood forecasting.

The improvement of AMD meteorological services is mainly supported by a project-based budget. The ACAA budget increased from US\$40 million in 2016 to US\$60 million in 2017 and is expected to increase in the coming years if aviation meteorological services improve. The ACAA budget for 2018 is US\$100 million, dedicated mainly to developing infrastructure (with salaries representing around US\$6 million). No specific data have been provided about the AMD annual budget. Operating and maintenance (O&M) costs pose a major concern for the AMD's sustainability. Aeronautical meteorological services are expected to provide a substantive income for AMD, and potentially could finance O&M expenses. Currently, these are borne by the ACAA national budget.

#### 5.2 A Brief History of the Water Resources Management Department

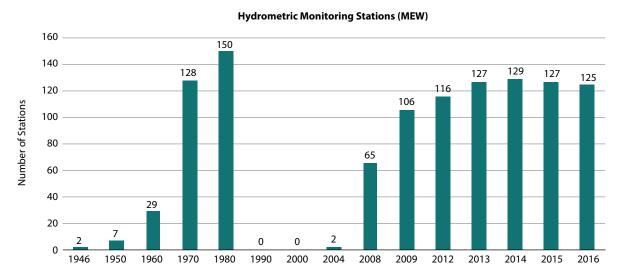
Hydrological data collection and analysis started in Afghanistan in 1946 with the installation of hydrometric stations in Helmand River Basin. The hydrometric network expanded rapidly in the 1960s and 1970s, reaching a peak of 150 in 1980. Network operations stopped between the late 1980s and 2003. With the support of the World Bank Emergency Irrigation

Rehabilitation Project and the subsequent Irrigation Restoration and Development Project, hydrological monitoring has been strengthened since 2008 (Figure 16). Today, water yearbooks of 148 stations are available at the Water Resources Management Department (WRD) of the Ministry of Energy and Water (MEW).

MEW in its present form was established in December 2004, with the splitting of responsibilities previously held by the Ministry of Irrigation, Water Resources and Environment and the merging of energy and water to form the Ministry of Energy and Water. The Water Law of Afghanistan (2009) and Water Resource Management Strategy (2007) define the ministry's roles, responsibilities, and vision and designate it as the country's National Hydrological Service (see Section 6.1.4).

WRD has recruited young university graduates, helping to establish a strong nucleus of well-educated staff for data management, analysis, and modeling. In addition, WRD has sent some of the new recruits for post-graduate degrees in hydrology, water resources, and climate change. According to WRD's organizational chart (Figure 17), there are three divisions: hydrology, meteorology, and flood and drought forecasting. The organizational chart does not show the subunits, if any, in each division. WRD is planning a restructuring in the near future to reflect the evolving business priorities.

FIGURE 16 • Historical Trend for Hydrometric Active Stations in Afghanistan



Source: Water for Life Solutions (2017).

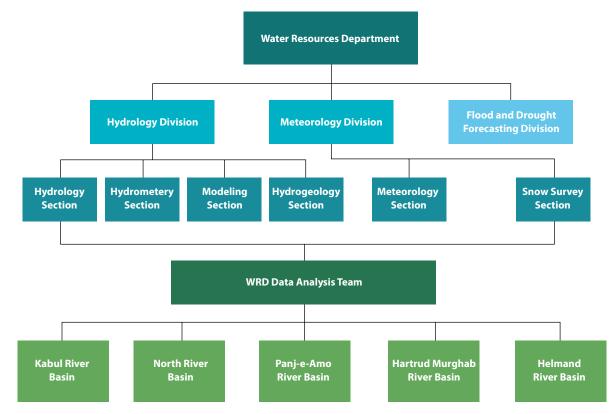


FIGURE 17 • Organizational Structure of the Water Resources Department

Source: Government of Afghanistan (2016b).

Data for the WRD-MEW annual budget is not directly available, but budget information for associated projects is available. In 2011, the World Bank Group approved a US\$97.8 million grant for the Irrigation Rehabilitation and Development Project (IRDP) to support the government of Afghanistan's continuing efforts to rehabilitate irrigation systems across the country, with the aim of increasing agricultural production. The grant had a hydromet component worth US\$8.2 million, mainly for supporting the modernization of observation equipment. In 2016, the World Bank Group approved additional financing and revamped the hydromet component (US\$28.9 million) to focus more on developing and delivering services.

WRD-MEW operates 125 hydrological stations and 56 automatic weather stations (AWSs), of which 30 stations also have snow-monitoring capability. Discussions are ongoing to transfer the 26 non-snow-monitoring AWSs to AMD (and to include WRD technical support during the transfer). Security concerns prevented WRD from installing 47 new hydrological stations, but it is

planning to install 22 of these stations in 2018/19 and the rest as/when the security situation improves.

WRD-MEW has 409 staff distributed among five river basins, mainly composed of technical field observers and guards for the hydrological, AWS, and snow stations. Only four of the 41 hydrologists have an educational background in hydrology; the remaining 37 acquired their skills and knowledge on the job. The same applies to the five climatologists. WRD's main office in Kabul has 57 staff covering 11 job categories, of which 34 are technicians, hydrologists, or managers. The six Water Quality Laboratory employees are only involved in sediment sampling, testing, and analysis. IRDP is currently financing O&M, for which a formal agreement was signed with the equipment vendor. But project-financed O&M poses a challenge for WRD-MEW's sustainability. Improved hydropower generation is expected to provide substantial income for WRD-MEW, and potentially could finance hydromet O&M services and expedite training of their staff to reduce O&M costs.

## 6. CURRENT STATUS OF AMD, WRD-MEW, AND STAKEHOLDERS

odernizing a National Meteorological and Hydrological Service (NMHS) and a National Hydrological Service (NHS) is highly complex and costly. In Afghanistan, the division of responsibilities (i.e., AMD is responsible for flash flood forecasting and WRD-MEW is responsible for all other water-related services and studies and is the NHS) compounds the complexity. Therefore, a structured and long-term plan based on the needs of the public and the end-user community is highly recommended.

The first step in the development of such a plan is to study and analyze the systems comprising the two organizations. A typical NMHS is comprised of a "system of systems" as shown in Figure 18. This generic illustration of a weather, climate, or hydrological system of systems can be used to identify the current status of any NMHS and to visualize investments required component-by-component in each system to achieve a particular level of improvement. The complexity of each system and its subsystems varies depending on the size, level of development, and resources of an individual NMHS.

The system-of-system's building blocks are interdependent. The first requirement is staff with the

forecasting and warning systems feedback systems Monitoring and observing systems Modeling systems Service delivery systems Public weather and Severe hazard Global data system Global NWP systems hydro services system Service systems for G2G disaster National data systems Regional NWP systems Nowcasting system Service systems for service system national and provincial Limited area model Surface obs systems Very short-range G2G agriculture forecasting system service system Nowcasting system Short-range G2G water and Service systems for forecasting system Radar system power managen services system Hydro modeling Medium-rang Data management forecasting system and archiving systems services system forecasting system ITC systems External data systems Data comms G2G and G2B climate systems services system Computing hardware External research and and software systems Quality management systems development systems Communication Institutional management Internal research and systems systems Public-private cooperative services Operational managemen Cloud computing Transition research to systems to key businesses operations systems Capacity building End-user training and Met and hydro institutional Stakeholder institutions

FIGURE 18 • Generic System of Systems for a Modern NMHS

Source: David Rogers (2018).

education and training

Note: Dark Teal: production systems; Green: delivery systems; Cyan: enabling systems; Dark Green: capacity building (internal and external); Broken boxes: either external or mix of internal and external systems; Solid boxes: internal NMHS systems; G2G: Government to Government; G2B: Government to Business.

 $\Box$ 

outreach

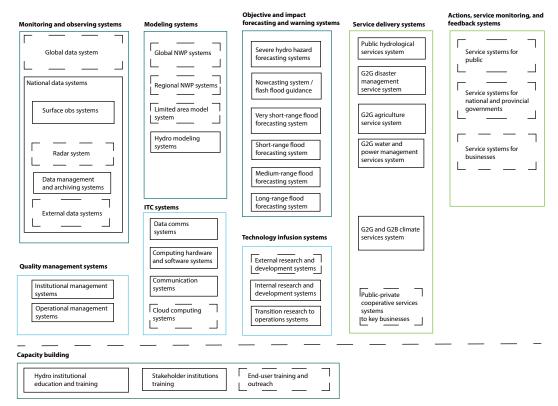


FIGURE 19 • System-of-Systems Concept of Operational Flood Forecasting by an NHS

Source: David Rogers (2018).

capacity to understand and operate a particular system. This Road Map employs a system-of-systems approach to arrive at three possible scenarios for modernizing AMD and WRD-MEW.

The operational system of an NHS for the production of flood forecasts is basically similar to that of a NMHS in that production and delivery systems need to be in place supported by quality management and ICT systems, with a fundamental basic block of capacity building systems. Figure 19 presents the system-ofsystems concept within WRD-MEW. Subtle differences between an NMHS and an NHS responsible for flood forecasting are in the access to certain observations data or modeling capabilities. In most countries where responsibilities for weather and flood forecasting reside in different organizations, access to critical data such as radar data are granted to the agency responsible for flood forecasting. Similarly, meteorological forecasts based on global, regional, and locally run models provide an input to flood forecasting models. These subtleties are illustrated in Figure 20 by the solid or broken lines for various subsystems. In a number of countries, the two agencies work closely together, sometimes colocated in one or the other organization to produce flood forecasts and warnings. In such cases, cross-training of meteorologists and hydrologists in each other's field of expertise is a common practice.

#### 6.1 Service Delivery Systems

A pervasive culture shift is needed for Afghanistan's hydromet and early warning services. To this end, a matrix was devised to evaluate the country's current service delivery capacity. It assesses institutional capacity on four levels: none, low, medium, and high.

There is no institutional capacity to analyze, forecast, and develop warning messages for floods and flash floods, landslides, avalanches, and pest and disease control. There is low to medium capacity to observe, detect, and monitor these hazards, given the current network of observing stations. As for heat and cold waves and drought, institutional abilities range from

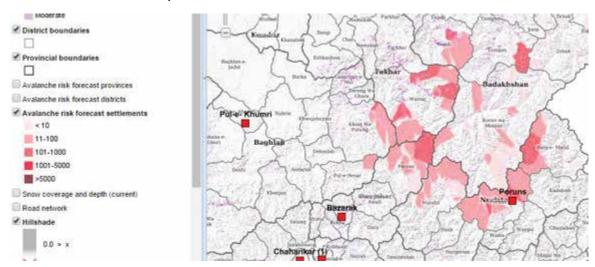


FIGURE 20 • Avalanche Risk Impact

Sources: Afghanistan Spatial Data Center; Water for Life Solutions (2017).

Note: Example of people at risk for avalanche threat in Afghanistan for April 22, 2017, at 11:30 pm local time, based on the (then) current snow conditions.

nonexistent for analysis, forecasting, and developing warning messages to medium for observation, detection, and monitoring. Current capacities for drought were assessed as low for all early warning stages, attributable primarily to FEWS NET<sup>25</sup> and its contribution to periodic updates; this information is publicly available. The FEWS NET information, however, is too general and covers too large of a geographical area to be useful. More location specific and higher resolution information is needed to allow better planning and decision making [by the Afghanistan National Disaster Management Authority (ADMA)].

Community-level efforts in establishing early warning systems and services or assessing disaster risk exist. For example, the ICIMOD's Community-Based Flood Early Warning System (CBFEWS) initiative relies on a group of people to disseminate early warnings in the community. However, it should be assessed to what extent CBFEWS is fully operational in the communities in which it has been set up. Likewise, it is not clear where the warnings will originate, whether from

their own operation, or from other sources. Another initiative, the USAID-funded Afghanistan Spatial Data Center, provides an online portal with the following information: population estimates at the village level for flood and avalanche risk; Global System for Mobile Communication (GSM) coverage; accessibility to the nearest hospitals; and parameters for flood and flash flood risks, snow cover and depth, and earthquakes.

Figure 20 presents an example of the product the Afghanistan Spatial Data Center (ASDC) portal provides, in this case, the number of people who were at risk for avalanche threat in April 2017.

The portal requires registration, and the forecasts are based on uncalibrated models, which make the results less reliable. Nevertheless, the website is an excellent EWS model.

#### **6.1.1 PUBLIC WEATHER SERVICES SYSTEM**

The provision of public weather services (PWS) by AMD is modest. AMD's new website (<a href="http://www.amd.gov.af/">http://www.amd.gov.af/</a>) is the most widely used source of PWS information. It gives the user community access to a three-day forecast for a number of cities and severe weather warnings for provinces. While the Common Alerting Protocol (CAP) has been installed at AMD, it

<sup>25</sup> The Famine Early Warning Systems Network (FEWS NET) is a leading provider of early warning and analysis on food insecurity. It was created by USAID in 1985 in partnership with NASA, National Oceanic and Atmospheric Administration (NOAA), USDA, and USGS, along with Chemonics International Inc. and Kimetrica, and currently provides evidence-based analysis for 34 countries including Afghanistan.

is not yet operational for all hazards and all mediaalerting functions (i.e., radio, television, website, Short Message Service [SMS], mobile phones, sirens and loudspeakers).

AMD has developed a presence on social media and created a Facebook account, which has proved popular and has a feedback function. SMS messages are rarely used. No weather applications are developed for mobile and smart phone platforms. Similarly, AMD conducts no outreach or public education activities. AMD does not translate/interpret the forecasts into a form to assist daily decision making by users, and no information is produced on the possible impacts of hazards. Assistance and guidance in developing PWS is required, including training in dissemination and communication, user consultation, and user feedback.

AMD's five-year strategic plan envisions providing Afghanistan's PWS needs by establishing a competent meteorological service aligned with the World Meteorological Organization's (WMO) standards, both for strengthening hydrometeorological disaster resilience of the country and responding to national and international stakeholder needs. Through this strategic plan, AMD aims to provide nationwide meteorological services, forecasts, and early warnings, and to communicate these to the public to meet the meteorological needs of Afghan user communities.

### 6.1.2 DISASTER MANAGEMENT SERVICES SYSTEM

Early warning services do not exist in Afghanistan. The ministries, departments and agencies have vestiges of the required expertise, but institutional roles and responsibilities have not been mapped to develop a basic whole-of-government capacity. The needs of the public for services are not well-understood by the service providers and the end-users themselves have little or no knowledge of (and thus capacity to demand for) a modern hydromet and early warning system. Thus, an urgent component is building the capacity and capabilities of the end-user community. By developing the understanding of hydromet data and products, the end-user community can benefit from hydromet services for disaster risk reduction. Reducing the risks of disasters can improve the productivity of socioeconomic sectors and raise wellbeing.

ANDMA has drafted (and is awaiting approval of) a strategic framework to implement activities, and especially those related to early warnings. ANDMA and AMD also are developing an early warning communication scheme, whereby AMD issues warnings that are communicated with the ANDMA central office in Kabul. The information cascades to the High Commission of Disaster Management and provincial offices, local authorities and small public groups, the local radio and phone operators and finally to the end-users who are instructed to take precautions.

The proposed scheme is sound and should serve as a template for all other disaster warnings, particularly for floods, flash floods and avalanches. However, it is essential to thoroughly test and validate the scheme before operationalization, particularly the last step, where the end-users are notified to ensure that they have received and understand the messages and know what precautions to take. The warnings must be received quickly enough to allow the end-users sufficient time to take the required actions to save their lives and property.

Adopting CAP allows agencies to issue alerts and warnings without worrying about the details of the ultimate dissemination mechanism used by the mandated EWS agency in Afghanistan. CAP has been installed at AMD (not operational yet); it still has to be installed at ANDMA and WRD-MEW.

Engaging local organizations (e.g., religious leaders and civil society) and building on existing structures can help ensure "last mile connectivity." For example, there are more than 35,000 Community Development Councils across the country that can disseminate early warning for disaster mitigation. The Councils also offer an important advantage by providing face-toface communication, which is especially valuable in issuing instructions of where to seek shelter during disasters. Possible options for last-mile connectivity techniques include broadcast radio and TV and SMS messages to cellular phones. That may work as long as the cellular network has coverage over the areas where people may be working in the fields, and the particular hazard has not affected the cell phone or electricity supply. The use of sirens or loudspeakers, located in strategic points, provides additional alerting methods.

Afghanistan should streamline the dissemination of early warnings to ensure that all agencies communicate in a timely manner with the lead early warning agency and that warning messages reach users without alteration. Each agency should have its own service delivery system for data and information products. Although multiple dissemination channels are recommended, it would be advisable to route all agencies' warning messages through a single delivery mechanism. In complement, each institution should have its own method of dissemination (e.g., posting the warnings—and any additional explanations-on its website). That way, the public becomes active consumers of the warnings, knowing where to look for and how to use the information. This is the current practice at AMD and, as stated above, the AMD website is the most used public service.

#### **6.1.3 AVIATION SERVICES SYSTEM**

The aviation reports generated by Operation Resolute Support (ORS) for the Meteorological Terminal Air Report (METAR), Aviation Special Weather Report (SPECI) and Terminal Aerodrome Forecast (TAF) meet international standards. These reports are not available for all civilian airports in Afghanistan, tamping down their user satisfaction to 25 percent. Five sites (Kabul, Kandahar, Herat, Mazar-i-Sharif, and Jalalabad) produce globally available METAR observations taken by ORS. AMD field meteorologists at the various airports are approaching the point where they can produce METAR and SPECI reports, despite their limited technical and financial resources.

AMD has indicated that their aviation stations need rehabilitation or upgrading. Its five-year strategic plan calls for the installation of seven aviation AWSs and for the training of 32 aviation observers to augment observations at the four international airports (Kabul, Herat, Kandahar, and Mazar-i-Sharif). The planned handover of responsibilities from ORS to AMD at the end of 2016 did not occur and has been postponed, despite training efforts that resulted in AMD forecasters producing an unsupervised TAF for Kabul International Airport. AMD requires additional training on basic topics (e.g., properly coding weather observations) before the turnover can take place.

AMD needs capacity building in general, with appropriate hardware and software to improve their current

meteorological aviation reports, to expand service to other locations, and to be able to produce other reports such as the TAFs for additional sites, Pilot Reports (PIREP) and en route aviation advisories such as Significant Meteorological Information (SIGMET).

### 6.1.4 WATER MANAGEMENT AND FLOOD FORECASTING SERVICES SYSTEM

A National Hydrological Service (NHS) is an institution whose core business is the provision of information to decision makers about the water (or hydrological) cycle and the status and trends of a country's water resources. Most typically, this focuses on assessing water resources, including drought monitoring and outlooks and flood forecasting and warnings. In most countries, NHS functions are dispersed among related water agencies.<sup>26</sup> Typically, the agencies have distinct functions but can have overlapping capabilities (e.g., modeling, researching, and developing hydrological methodologies). Such information may be required, among others, for the following purposes:

- Assessing the status of a country's water resources (i.e., quantity, quality, and distribution in time and space), the potential for water-related development and the resource's ability to meet actual or foreseeable demand;
- Planning, designing, and operating water projects;
- Assessing the environmental, economic, and social impacts of existing and proposed water resources management practices and planning sound management strategies;
- Providing security for people and property against water-related hazards, particularly floods and droughts;
- Allocating water among competing users, both within the country and across borders; and
- Meeting regulatory requirements.<sup>27</sup>

In Afghanistan, WRD-MEW (<a href="http://wrd-mew.gov.af/">http://wrd-mew.gov.af/</a> index.php) is the designated National Hydrological Service (NHS) and operates in accordance with the Water Law of Afghanistan (2009), which enforces

<sup>26</sup> WMO (2006).

<sup>27</sup> WMO and UNESCO (1991).

the principles of Article 9 of the Constitution for the purpose of conservation, equitable distribution, and the efficient and sustainable use of water resources, to strengthen the national economy and secure the rights of the water users. The law regulates ownership, fees, rights, permits, and usage with respect to water and covers both surface and groundwater for domestic and agricultural use. The law dictates that the planning, management, and development of water resources is the responsibility of MEW in cooperation with other relevant line ministries and institutions. Further, MEW is responsible for water infrastructure; management and planning for the transboundary waters; collection, analysis and evaluation of hydrological data for surface water; water balance monitoring and modeling; snow and glacier survey and analysis; and forecasting and warning for floods and droughts.

Other ministries and agencies also have mandates under the 2009 Water Law of Afghanistan. The Ministry of Mines and Petroleum is responsible for assessing and protecting groundwater. The National Environmental Protection Agency is responsible for protecting and controlling surface water. Water use for agriculture and irrigation is the responsibility of the Ministry of Agriculture, Irrigation and Livestock, while the provision of drinking water supply and sewage treatment systems is the responsibility of the Ministry of Rural Rehabilitation and Development.

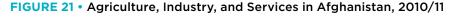
The Water Resource Management Sector Strategy (2007) lays out a vision to manage Afghanistan's water resources to reduce poverty, increase sustainable economic and social development, improve the

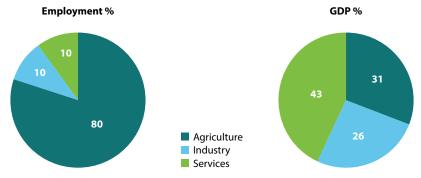
quality of life for all Afghans, and ensure an adequate supply of water for future generations. Of the seven strategic goals, protection from effects of droughts and floods is one. For flood mitigation management, the strategy indicates nonstructural measures such as establishing flood warning and preparedness; while for drought management, the strategy specifies the need to develop extensive expertise in weather forecasting techniques in addition to the construction of water storage reservoirs. Two of the strategy's objectives are the installation and operation of a hydrometric network with proper data collection and processing and the effective dissemination of information to users for basin water allocation/distribution planning. Another objective outlines the need for operational information systems to predict droughts and to forecast floods and functional flood management systems in all river basins.

#### 6.1.5 AGRICULTURAL SERVICES SYSTEM

Afghanistan is the origins of many agricultural products (e.g., varieties of cereal, breeds of sheep and goats, and forest products). Agriculture dominates the Afghan economy, contributing an estimated 31 percent of GDP (2010/11) and providing employment and livelihoods for about 80 percent of the population (Figure 21). However, 25 years of war and civil conflict and prolonged droughts have seriously affected Afghanistan's agriculture sector.

Developing the agriculture sector is critical for economic growth. The National Agricultural Development Framework is a comprehensive development





Revenue streams (%): 31% wheat, 1% wage, 1% renting, 4% livestock

Source: Met Office (2012).

blueprint for the agriculture sector. It identifies priorities for investment, emphasizing commercial, market-orientated agriculture. Income generation in the high-value perennial horticulture sector is essential to solve macroeconomic problems and to build rural prosperity and reduce poverty.

The framework projects perennial horticulture to account for one-third of all agricultural growth. Perennial crops often require a more educated and controlled approach to sustainably contribute to the economy, and this is especially valid given Afghanistan's short- and long-term weather conditions. Close coordination and integration among AMD, MAIL, and MRRD can enhance effective management of natural resources, research, and extension services (advice) and communicate key agricultural messages through farmer associations.

A simplified agricultural cycle in Afghanistan includes two wheat cycles. Northern Afghanistan is highly dependent on rain-fed crops whereas southern Afghanistan is highly dependent on snowmelt-fed irrigation and, in turn, the winter rainfall/snowfall over the Hindu Kush. The country has favorable weather conditions for certain high-value crops. While water resource management programs, including dams, have improved the annual access to and regularity of water supply, they have limited effectiveness against moderate to substantial meteorological droughts, particularly in the southwest.

Afghanistan can experience extensive subzero conditions across the country during winter months. The intermittent winter frosts (typically overnight) in the west and southwest regions can significantly impact wheat and preclude more diverse horticulture to fuel economic growth. In spring, late frosts mainly affect fruit production, while rising temperatures can cause flooding that increases the damage and loss vulnerability of crops. An approach to such variable conditions that incorporates advice from AMD is necessary.

Agricultural production is inextricably tied to climate, making agriculture the most climate-sensitive of all economic sectors. Some provinces are considered especially vulnerable because of a dependence on rain-fed agriculture, widespread poverty, and limited resources to invest in adaptation and risk reduction. The risks of climate change for the agricultural sector in Afghanistan are immediate and important because

most of the rural population depends directly or indirectly on agriculture for their livelihoods.

The impact of weather on the success of the Agricultural Development Framework and on long-term economic growth and food security through agriculture is substantial. In the winter of 2004/05 (after a considerable drought), the above-normal, well-distributed precipitation and cold temperatures led to snow accumulations and significant winter snowpack. These conditions contributed to a robust wheat harvest in 2005 and ended a prolonged drought. The 2005 wheat harvest of 4.3 million tons was up 43.4 percent from 2004's poor harvest of 2.3 million tons. Improved pest management also contributed to the bumper 2005 wheat crop.

It is essential to curb water consumption in agriculture while simultaneously increasing food production. This requires a global and sustainable management of the water cycle locally and regionally, which requires an understanding of weather and seasonality through the ability to monitor and estimate changes. Crop harvests vary dramatically from year-to-year depending on the weather with variable mean annual precipitation.

Rangelands are essential for Kuchi pastoralists (estimated to comprise 20 percent of the rural population) and for a large part of the settled population who derive their income from rearing animals and employment in the livestock industry. Over the last 30 years, drought effects have substantially reduced the livestock population in Afghanistan: there were 30 million sheep/goat and 4 million cattle before the 1999-2004 drought and 16 million sheep/goat and 3.7 million after it. Blue tongue disease is prevalent across much of Afghanistan; its spread is largely due to weather patterns carrying the disease vectors from one area to another. Changes in vegetation and its productivity as well as seasonal variability in rain, snow, and the vegetation period have forced nomadic agriculture to higher rangelands, thus increasing pressure on the alpine ecosystems. A developed Afghan meteorological service can monitor weather/seasonal impacts on livestock and deliver warnings through MAIL.

Crop production is highly dependent on weather conditions and annual precipitation but has been gradually rising over time. Agricultural output, especially of cereals, has increased significantly in recent years but

growth is still highly variable from year to year. A large proportion of the population remains food insecure, especially in years of poor harvest or high prices. Food security worsened in 2008. The World Food Programme estimated that, in 2008, 35 percent of households were not meeting their daily calorific requirements, 5 percent more than in 2005. While overall growth has been strong, there is so far no real evidence that the rate of growth in agriculture is accelerating. It remains dependent on annual weather variations. In more recent years, further development of irrigation has led to the greatest increase in wheat yield compared to those agricultural areas that are chiefly rain fed.

Agriculturally relevant weather forecasts can yield immediate benefits and facilitate the adaptation of farming practices to the local context. Farmers can benefit from better local hydrometeorological information and services, particularly for short-term temperature and precipitation forecasts. In addition, tailored meteorological advice through MAIL and its extension agent scheme can contribute to food security through preemptive agricultural action—for example, a better choice of crops before a drought period and irrigation management.<sup>28</sup>

#### **6.1.6 CLIMATE SERVICES SYSTEM**

Afghanistan's natural topography produces very large spatial variation in temperature and precipitation. These large variations underscore the need to develop and improve climate services for different users. Since its establishment in the 1950s AMD was a capable service—from its onset it began maintaining climate records. Unfortunately, the tumultuous conflicts of the 1990s destroyed many of AMD's capabilities, including institutional knowledge, vital climatic records, and skill sets. Climate records have been partially restored with support from WMO, but more comprehensive climate information is required for planning purposes in many sectors, including agriculture, water resources management, and disaster management, and for assessing climate variations and change. It is necessary to develop and set up a national framework for climate services in line with the principles of the Global Framework for Climate Services to facilitate planning in the relevant sectors to improve food security and health outcomes and to enhance water resource management.

#### 6.2 Quality Management Systems

A quality management system (QMS) is defined as the organizational structures, procedures, processes, and resources needed to develop and successfully manage the organization's delivery of products and services.<sup>29</sup> Although some quality control of data is done by the observers and by the METCAP system, no standard and systematic control is performed and no QMS exists at AMD. WRD-MEW has developed a quality control and data processing system for improving hydromet data quality through the use of the AQUARIUS system. The introduction of a QMS in AMD can support the continual enhancement of its products and services focusing on quality control, quality assurance, and quality improvement. QMS is implemented by most NMHSs in the provision of services to the aviation sector in compliance with the requirements of the International Civil Aviation Organization (ICAO). The implementation of QMS as part of the strategy to modernize the AMD can positively impact the quality of services and management practices as well as the user/stakeholder perception.

#### **6.2.1 INSTITUTIONAL MANAGEMENT SYSTEMS**

According to the existing laws and strategic plans, the institutional responsibilities for some of the disaster risk management (DRM) and hydrometrelated areas (e.g., data collection and exchange and early warning services) are not clear. Realizing the need for a policy framework for sharing hydromet data and information, a draft Policy Framework on Hydrometeorological Data Sharing has been prepared by WRD-MEW under Supreme Council of Land, Water and Environment (SCoLWE). The main purpose of this policy is to formulate an appropriate mechanism for properly accessing and sharing of hydrometeorological and hydrogeological data. The policy will provide the groundwork for cooperation and coordination between data producing organizations and data users. It also will facilitate ease of access to data and information for national, regional, and international institutions. It has been proposed to widen the scope of this policy to also include meteorological data produced by AMD and to adopt it as a national policy for data sharing.

Based on the organizational charts of WRD-MEW and AMD there is an overlap in meteorological monitoring, hydrometeorological services, and flood-forecasting services. According to its strategy, AMD is mandated by law to provide meteorological services, including flash flood forecasting and aviation meteorological services to the relevant sectors, as well as to the general public. WRD-MEW is responsible for other types of flood forecasting in addition to hydrological monitoring. In addition, there is no clear understanding among AMD, WRD-MEW, and MAIL on their respective roles in rainfall and climate monitoring. The AMD proposed organizational structure includes responsibilities such as flash flood forecasting, hydrometeorology, and agro-climatology that overlap with the current responsibilities of WRD-MEW and MAIL. Defining and streamlining the institutional responsibilities of AMD, WRD-MEW, MAIL, ANDMA, and other relevant stakeholders entails the establishment of a national institutional framework for hydromet and EWS in Afghanistan that defines the roles and responsibilities for each institution from observation, data management, modeling, and forecasting to early warning and service delivery.

The modernization of AMD and WRD-MEW as the two main service providers in Afghanistan should have a twofold aim. First, the provision of weather, climate, and hydrological services, including national observing systems, forecasting systems, warning systems, and national climate services. Second, future institutional development and the sustainability of any proposed modernization projects, considering the new requirements for weather, climate, and hydrological services. An implementation plan supported by realistic resource allocation involving all relevant ministries and departments, stakeholders, and end-users should also be developed. Currently, there is no user-driven, long-term national strategy for weather, climate, and hydrological services. The absence of such a strategy is reflected in the ad hoc approach and proliferation of independent observational networks and incomplete coordination of activities related to weather, climate, and hydrology. Improving the legal and regulatory framework, in line with other countries' NMHSs, will confirm and strengthen AMD's responsibility and mandate for issuing warnings of meteorological (including flash floods) hazards. Regulation will also codify the responsibilities of other government agencies and organizations, which are affected by meteorological

and hydrological hazards, ensuring more timely and effective responses that will help mitigate weather-related disasters.

#### **6.2.2 OPERATIONAL MANAGEMENT SYSTEMS**

The operational management status of AMD, WRD-MEW, and their main stakeholders (MAIL and ANDMA) needs to be significantly strengthened in terms of hiring and retaining qualified staff, improving capacity building and professional development programs, offering appropriate salaries and incentives, mainstreaming gender and providing effective services. It is encouraging that WRD has taken steps in this direction. Overall, however, the current meteorological and hydrological services in Afghanistan have limited capacity and capability to provide quantitative information to guide timely decision making.

The situation in Afghanistan is not unlike that in most developing countries that report inadequate staff numbers and capacity in meteorology and hydrology. This requires urgent attention, especially to establish and maintain an appropriate cadre of professionals in these fields. In almost all cases in the developing world, the necessary institutions for meteorological and hydrological monitoring have been established, but the professional depth and breadth of training and staffing varies. The staff salaries of NMHSs and NHSs tend to be low and noncompetitive, such that skilled and qualified staff often leave for better paying opportunities. It is also essential that these organizations ensure the continuity of skills and timely replacement of retiring highly specialized staff. Modernization efforts need to find ways to address these challenges. While many NMHSs and NHSs are receiving funding to upgrade their technology, they struggle to ensure sufficient human capacity to fully utilize new systems. In some countries, these organizations and the academic sector are not sufficiently engaged or there might not even be local universities offering education in disciplines relevant to meteorological and hydrological services. In both cases, the local talent pool remains constrained.

The present capability of AMD allows it to generate weather forecasts for a few locations for three days. There are no hydrological forecasts issued by MEW. This does not respond to the needs of stakeholders who require information for short-term operations as

well as medium to long-term planning. Meteorological and hydrological capacity in Afghanistan is being developed on a project basis within different government organizations. The analysis of the AMD, MEW, and stakeholder (MAIL and ANDMA) operational systems reveals low capacity, including: limited accessibility of data and information to meet user needs; lack of electronic historical data; limited IT and data transmission infrastructure for the majority of data providers; limited capacity in data analysis, quality control, interpretation, modeling, forecasting, and product development; insufficient human resources both in number and skills; lack of integration of meteorological, hydrological, and DRM services; lack of weather and hydromet hazard forecasting services; low capacity in EWS and appropriate DRM despite the availability of some service delivery means (e.g., CDCs, radio, and telephone); inadequate hydromet service delivery system; and absence of effective communications and engagements between the users and producers of hydromet data and products.

#### 6.3 Capacity Building

Building capacity through training activities and cooperation with other WMO members to improve the sustainability of the modernization of AMD and WRD-MEW is indispensable. For AMD to be effective, continued capacity development and access to new skills beyond those currently delivered by WMO for new and existing staff are essential. Capacity building is the foundation block of any NMHS as shown in Figure 17 of this Road Map.

A major challenge for AMD, WRD-MEW, and partners is to create a professional meteorological and hydrological workforce. The conflicts of the past decades and limited access to training opportunities, coupled with rapid advances in hydrology, meteorology, information technology, and meteorological and hydrological modeling have largely left the AMD and WRD-MEW staff behind. A steady supply of meteorologists, hydrologists, engineers, and related specialists with university degrees to be further trained using tailored training programs and developing their abilities to perform at the required skill levels is needed to replace retiring staff. It is essential to provide in-house courses to ensure that as many of the staff as possible become familiar

with new meteorological and hydrological tools and software in their own working environment, as well as training at the regional or even international training facilities. Areas where training is required at AMD and MEW are included in Annex 1 to this Road Map. This list may be further expanded as deemed necessary. As discussed above, the role of local universities in creating a talent pool for the country is critical. In this regard, hydromet-related programs at Kabul Polytechnic University and Kabul University need to be further strengthened.

Educating end-users in the application of hydrometeorological products for decision making is also essential. User interviews and survey results have demonstrated the limitation in the users' ability to understand, interpret, and use products and tools to benefit from hydromet and early warning data and information provided by the weather, climate, and hydrological services. User education should be implemented to overcome this gap. Educating the general public to better understand warnings and probability forecasts in order to have more adequate preparation and awareness is equally important as part of the last mile service provision, especially for flooding, which is a major hydrometeorological threat in Afghanistan. User education should include workshops, the distribution of flyers, publications and public service videos, and posting educational materials on the AMD and WRD-MEW websites.

## 6.4 Monitoring and Observation Systems

Meteorological and hydrological observations constitute the first step in producing high-quality weather and flood forecasts with proper lead time, as well as providing baseline data for water resources management, drought forecasting, and a long-term climate trend. Depending on their purpose, stations record temperature, precipitation, pressure, humidity, evaporation, wind speed, solar radiation, soil moisture, snow cover depth, and density, and hydrological regime parameters (water levels, discharges, and reservoir storages) as well as agromet parameters (soil temperature and soil moisture). Monitoring and observation systems consist of observation stations as well as data transmission, telecommunication networks, and data processing and storage systems, that is, data management systems.

#### **6.4.1 GLOBAL DATA SYSTEM**

AMD has access to observation data from certain global centers such as ECMWF and NWS/NOAA through the METCAP+ system, which was developed by the Turkish State Meteorological Service. AMD also has access to satellite data via the EUMETCast system of Meteosat-8. WRD-MEW has access to some global data.

#### **6.4.2 NATIONAL DATA SYSTEMS**

In addition to AMD, several other government organizations, notably WRD-MEW, MAIL, and MPW, collect various observation data through their own networks. The status of the data collected by each organization is described below.

#### **Surface Meteorological Observations Network**

Meteorological Stations (AMD): The meteorological observation network has varied significantly since the establishment of AMD in 1955. Between 1979 and 1990, AMD had one of the most robust networks of surface meteorological observations in the region. At one point, there were as many as 70 synoptic (SYNOP) stations, 200 climate stations, 3 aeronautical (METAR) stations, and 32 agriculture (AGROMET) stations. In 1996, most of the meteorological data and infrastructure of AMD were destroyed. WMO recovered some of the data in 1998. The surface monitoring network operated by AMD includes 28 synoptic stations, but the equipment is mostly manual and outdated producing incomplete and unreliable data (Figure 22).

AMD is in the process of restructuring and upgrading its operations and building the capacity of its technical and management staff with support of the USAID-WMO EWS Project. The establishment of five AWS and three manual synoptic stations by the end of 2017 was postponed to 2018. AMD provides SYNOP observations to the Global Telecommunication System (GTS) from six AWSs at Mazar-i-Sharif, Kunduz, North-Salang, Herat, Bamiyan, and Kabul International Airport. Data from five other stations are provided to GTS on an irregular basis. The six AWSs are managed on a five-year contractual basis, while the manual stations are maintained by AMD. According to the AMD five-year strategic plan, Afghanistan requires around 50 SYNOP stations to adequately monitor the weather elements across the country. In addition to

FIGURE 22 • AMD Meteorological Monitoring Network



Source: Water for Life Solutions (2017).

the rehabilitation and expansion of its network, AMD has made provisions in its five-year strategic plan for assessing six AWSs currently operated by MEW and MAIL, transforming them to SYNOP stations and integrating them into the national AMD meteorological observation network.

The AMD five-year plan envisages the addition of more than 30 rainfall monitoring sites as part of the expansion of their SYNOP station network and their aviation observation network.

Photo 1: Manual Recording of Synoptic and METAR Observations at Herat Station



Source: WMO (2016a).

As described above, Kabul, Kandahar, Herat, Mazar-i-Sharif, and Jalalabad produce METAR observations taken by ORS. These observations are available globally.

AMD still requires additional basic training, such as properly coding weather observations. AMD needs capacity building in general, with appropriate hardware and software to improve their current meteorological aviation reports, to expand aviation services to other locations in accordance with Afghanistan's Civil Aviation Master Plan,<sup>30</sup> and to be able to produce reports such as TAFs for additional sites, Pilot Reports (PIREP) and en route aviation advisories such as Significant Meteorological Information (SIGMET).

Rain Gauges (AMD, MAIL, and MEW): The current rainfall monitoring network comprises 312 active rainfall stations (Table 3). They all include the MEW hydromet, climatological, and snow monitoring sites;

**TABLE 3 • Current Rainfall Monitoring Network** by Basin

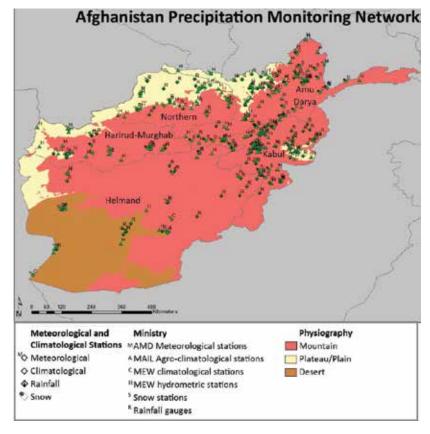
River Basin Name	Basin Area (km²)	Number of Stations	
Panj-e-Amu	96,599	86	
Harirud-Murghab	77,595	33	
Helmand	327,801	56	
Kabul (Indus)	72,685	92	
Northern	70,914	45	
Total	645,594	312	

Source: Water for Life Solutions (2017).

AMD meteorological stations and MAIL agrometeorological stations collect rainfall data. AMD operates 24 rain gauges, mainly manually, at their current meteorological stations.

Figure 23 shows the locations of existing rain gauges. Gaps are found particularly in the Helmand River Basin, the northeastern part of the Panj-e-Amu River Basin and southeastern area of the Kabul Basin. Some of

FIGURE 23 • Precipitation Monitoring Network



Source: Water for Life Solutions (2017).

<sup>30</sup> Met Office (2012).

these gaps are due to difficulties of access and/or security issues.

Climate Stations (MAIL and MEW): The climate observing network in Afghanistan includes 26 AWSs and 30 snow monitoring stations operated by MEW and nine automatic agroclimate stations operated by MAIL (Figure 24).

As indicted earlier 26 AWS operated by MEW will be transferred to AMD. Figure 25 shows the climate network in Afghanistan.

The 26 climate stations established between 2010 and 2016 by MEW are built around a portable automatic weather station system. These stations provide observation data on: air temperature, relative humidity, dew point, sun hours, solar radiation, precipitation, wind speed, wind direction, gust speed, gust direction, and air pressure. A breakdown of the number of stations currently located in each of the basins is provided in Table 4. Some of the climate observing network sites could be upgraded to SYNOP sites. AMD is planning to assess six climate stations currently operated by MAIL and MEW for upgrade to SYNOP sites.

Snow Monitoring Stations (MEW): The 30 snow monitoring stations operated and maintained by MEW are also portable automatic weather stations. The snow stations collect the same data parameters as MEW's

climate station, but they are also equipped with an additional snow depth sensor. The current station coverage indicates that some parts of Afghanistan are well covered with snow observational sites, while other regions such as the northeast and west central higher elevation areas are sparsely covered (Figure 26).

Table 5 provides a breakdown of the snow stations for each basin. These stations were established between 2011 and 2016. In addition, AMD's current and planned SYNOP and METAR reporting stations are capable of reporting snow depths. The advantage offered by the MEW snow stations is that they are located in ideal sites to provide water resource information. By their nature, snow stations are located at higher elevation, which is bound to cause issues about site installation, maintenance, and security.

MEW has the largest rainfall monitoring network with around 180 automatic rain gauges. There is a lack of capacity to operate and maintain automatic climate stations. Both MEW and MAIL are still relying on the weather station providers to operate and maintain their respective stations.

Agrometeorological Stations (MAIL): MAIL has nine agrometeorological stations, which provide data for 12 parameters: air temperature, relative humidity, pressure, wind speed/wind direction (including gusts), solar radiation, precipitation (hourly, daily, and/or

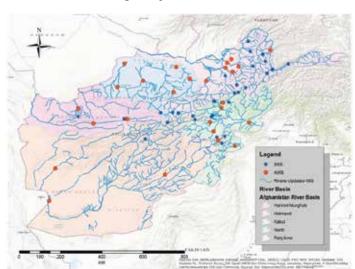


FIGURE 24 • Location of the 26 AWSs Managed by MEW

Source: Government of Afghanistan (2016b).

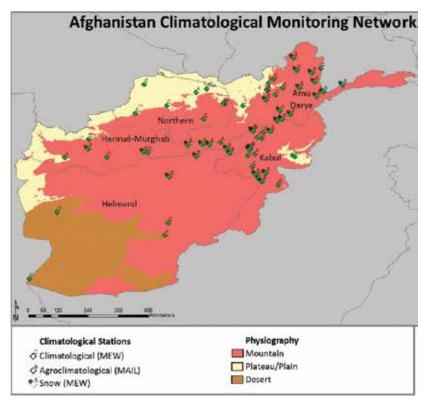


FIGURE 25 • Climate Monitoring Network

Source: Water for Life Solutions (2017).

**TABLE 4 • Climate Monitoring Network by Basin** 

River Basin Name	Basin Area (km²)	Number of Stations
Panj-e-Amu	96,599	22
Harirud-Murghab	77,595	6
Helmand	327,801	10
Kabul (Indus)	72,685	17
Northern	70,914	10
Total	645,594	65

Source: Water for Life Solutions (2017).

accumulated), soil moisture, soil temperature, leaf wetness and evaporation. They also calculate parameters of the hours of sun, dew point and evapotranspiration. Figure 27 shows agroclimate data gaps, particularly in the Northeast and Northwest of Um Darya Basin, Northern River Basin and Helmand Basin.

MAIL also operates nine automatic agroclimate stations and 108 automatic rain gauges, including nine at the agroclimate stations and 99 at the rainfall stations.

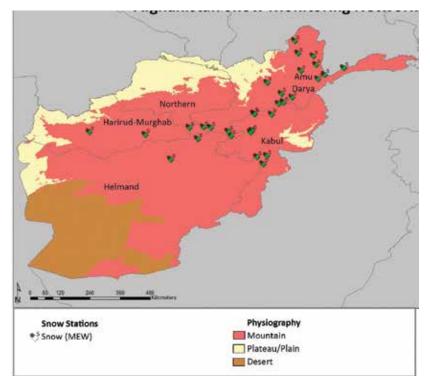
Standards for site selection and installation of the climate stations are not harmonized among AMD, MEW, and MAIL. In addition, the complexity of the technology of the automatic stations and the lack of maintenance are among the main reasons for the malfunctioning of the climate stations.

Forty stations monitor the growth of about 30 cultivated plant species and agromet conditions for meadows and pastures. They also provide agromet parameters, including soil moisture. It is unclear whether farmers use this information. The Ministry of Agriculture and research and academic bodies use this information mostly for monitoring the growing conditions of crops. Basic evapotranspiration measurements are made at five stations.

#### **Surface Hydrological Observations Network**

In general, many developing countries report having insufficient staff and financial resources to operate and maintain their national hydrological observation

FIGURE 26 • Snow Monitoring Network



Source: Water for Life Solutions (2017).

**TABLE 5 • Snow Monitoring Network by Basin** 

River Basin Name	Basin Area (km²)	Number of Stations
Panj-e-Amu River Basin	96,599	13
Harirud-Murghab	77,595	2
Helmand	327,801	5
Kabul (Indus)	72,685	8
Northern River Basin	70,914	2
Total	645,594	30

Source: Water for Life Solutions (2017).

network.<sup>31</sup> Automatic stations require continual investment, and they need to be refreshed every 10 to 15 years. Hazard events such as floods, lightning strikes, and vandalism can damage a station beyond repair, but even limited damages to simple, inexpensive items such as staff gauges are often not repaired. In many cases,

The hydrological observation network in Afghanistan comprises the following types of monitoring stations and sites:

- Hydrometric stations for river stage/discharge or reservoir/lake level;
- Water quality monitoring and sediment monitoring sites, which are usually located at streamflow gauging locations;
- Groundwater level and quality observation wells; and
- Groundwater quality monitoring sites.

straightforward tasks such as routine maintenance are neglected while data records and validations are lost. The ongoing maintenance of hydrological networks and the establishment and maintenance of a hydrological information system to enable access to data and information are also necessary operational parts of fully functional NHSs. These issues are familiar in the context of Afghanistan.

<sup>31</sup> World Bank/GFDRR (2018).

Afghanistan Agro-climatological Monitoring Network Harirud-Murghab Climatological Stations Physiography Agro-climatological Mountain Plateau/Plain Desert Water for Life Solutions LLC, 2016

FIGURE 27 • Agroclimate Monitoring Network

Source: Water for Life Solutions (2017).

Surface Water Level/Discharge: With the support of World Bank Irrigation Restoration and Development Project (IRDP), WRD-MEW has been strengthening hydrological services since 2008. IRPD support includes the restructuring of the WRD and the installation and operation of 125 hydrological stations. In many countries, the potential use of data for real-time water resources management is not realized due to a lack of telemetry (automated monitoring and communication) and data processing and management systems. In some countries, telemetry systems are in use at a limited number of stations. Other countries have no telemetered stations at all.

The automatic hydrological stations in Afghanistan collect water level, precipitation, air temperature, and relative humidity. These parameters were observed every 15 minutes through data loggers and downloaded through a telemetry system using Iridium satellite.

The contract for this service was not extended and the telemetry has remained disconnected since 2016. Reconnection is being considered with revised data download frequency. Meteorological stations collect data for precipitation, temperature and relative humidity, wind speed and direction, pressure, solar radiation, and snow depth (in snow survey stations only) and logged the data every 30 minutes. The data from 56 meteorological stations were also transferred in near-real time (every 30 minutes) to a central server using the Iridium satellite telemetry system until December 2016. Currently, 54 meteorological stations are functional while two stations were destroyed. The telemetry system is also under consideration in 45 selected hydrological stations.

Because the IRDP Additional Financing shifts to valueadded hydrological services (e.g., flood forecasting and early warning, risk management, climate change

Afghanistan Hydrological Monitoring Network **Hydrological Stations** Physiography △ Hydrometric Mountain Plateau/Plain Desert

FIGURE 28 • Hydrological Monitoring Network

Water for Life Solutions LLC, 2016

Source: Water for Life Solutions (2017).

impact studies, and snow and glacier monitoring), there is a need to assess the adequacy and quality of the data collected.

Figure 28 illustrates the spatial distribution of the hydrological network for each of the five basins: overall many parts of the country are adequately gauged. The ungauged areas center in the Helmand River Basin, the northeastern part of the Panj-e-Amu River Basin, parts of the North River Basin and Harirud-Murghab Basin and the southeastern area of the Kabul Basin. These monitoring gaps are mainly due to difficulties of access and/or security issues. The main criteria to select hydrological stations are: (i) strategic importance of historical and new locations; (ii) experience and knowledge of national and international experts; (iii) uniform coverage in the river basins and sub-basins using old maps and Google Earth Images; and (iv) security situation.

MEW has equipment for 47 new hydrological stations that has not been installed because of security concerns. WRD is planning to install 18 of these stations in 2018/19, and the rest will be installed as and when the security situation improves in the respective locations.

Discharge measurements are made through cable way, bridge boom, wading, and float system. Water level measurements are taken through automatic hydrological stations and staff gauges. Forty-three bank-operated cable ways are installed in the hydrological stations, and work is in progress for 30 more bank-operated cableways.

In 2010, MEW acquired 12 hydro-acoustic instruments (QLiners) for streamflow measurements. In addition to increased accuracy, the QLiners offer direct measurement of discharge, rating curves updates, and

#### Photo 2: Automatic Hydrologic Station

#### Automatic Hydrologic Station (AHS) This station records every 15 min automatically all the parameters. The field staff download the data manually through USB, Computer & PC Pocket/month Type I Stations Water Level (Stall gauge and Bubble 2. Air temperature 3. Relative Humidit 4. Precipitation Type I plus 5. Water turbidire 6-Water temperati 7- Water conductivis Type 3 Stations Type I station with Water Level observations by A.Relative bounds AHS 025-1741 4 - Precipitation 5. Water turbidity

DATA Collection

Source: Government of Afghanistan (2016b).

7-Water conductivity

6.Wate temp

**TABLE 6 • Hydrometric Monitoring Network** by Basin

River Basin Name	Basin Area (km²)	Number of Stations
Amu Darya	96,599	39
Harirud-Murghab	77,595	14
Helmand	327,801	17
Kabul (Indus)	72,685	37
Northern	70,914	18
Total	645,594	125

Source: Water for Life Solutions (2017).

tremendous time savings. Unfortunately, the equipment provider could not complete the training of the MEW staff and the QLiners have not been used. As a result, MEW is currently using manual current meters for discharge measurements.

Based on the information gathered through the hydromet and EWS questionnaire, rating curves are updated only once a year. This is not sufficient for hydrometric cross sections that have unstable riverbeds. The U.S. Geological Service (USGS) advises that the initial measurements be made with the necessary frequency to define the station rating and then to revisit it at periodic intervals 10 to 12 times per year.<sup>32</sup>

Surface Water Quality Monitoring: Water in the rivers across Afghanistan are used for many purposes, including for drinking water and other domestic purposes, industry, and agriculture. Deterioration of the water quality in rivers affects human health, hydropower generation, livelihoods, the environment, and the economy in general. Increased sediment and nutrient loading in rivers adversely affect the river water quality. The water quality in rivers is correlated to river flows, and the relationship varies spatially and temporally. Climate change further aggravates the problem: prolonged dry spells and high-intensity rainfall contribute to floods, soil erosion, excessive sediment loads in rivers and sedimentation of reservoirs, reduced groundwater recharge, and reduced base-flow in rivers. This contributes to further deteriorate the water quality by increasing the pollution concentration. Protection of surface water from pollution and monitoring its quality is the responsibility of NEPA with cooperation from the MAIL, MEW, Ministry of Urban Development Affairs (MUDA), MRRD, Ministry of Public Health (MoPH), and Ministry of Mines and Petroleum (MoMP). There is no active national routine water quality monitoring program in Afghanistan. MEW only has sensors in 12 hydrological stations to measure conductivity, tributary, and water temperature. A lack of wastewater treatment means that raw wastewater is discharged in river courses and is a major source of surface water contamination. Routine water quality monitoring is needed to address water quality deterioration and to protect sources of domestic water supply, in addition to meeting the need for surface water quality data of 12 area users.

Sediment Load Monitoring: Soil erosion and siltation of dams and irrigation canals are major issues in Afghanistan. MEW conducts sediment monitoring in all hydrometric monitoring sites. Six sediment analysis laboratories have been established by MEW in Kabul, Nangarhar, Kunduz, Balkh, Kunduz, and Kandahar (Figure 29) to analyze the sediment data (only suspended sediment) collected. Current meters, Acoustic Doppler Current Profilers (ADCPs), suspended sediment samplers, equipment for sediment labs, and other accessories are used for data collection and analysis. Given the direct impact of soil erosion on the life of dams and irrigation canals, additional sediment monitoring sites and laboratories are needed in the remaining areas of the country that experience soil erosion.

Afghanistan Water Silt Lab Offices

| Sun | Sun

FIGURE 29 • Location of Sediment Analysis Laboratories

Source: WRD (2012).

Groundwater Level and Quality Monitoring: The MEW/ Hydrogeological Department (HGD) has no routine groundwater monitoring. No groundwater observation wells were reported by MEW/HGD. MEW/HGD also has no routine groundwater quality monitoring. However, water quality sampling campaigns are carried out sporadically in specific areas by projects such as the one undertaken in 2004 in Kabul.<sup>33</sup> In addition to the threat of raw wastewater discharge to rivers, septic tank seepages are a threat to groundwater quality. The results of the sector users' questionnaire show that groundwater quality data is needed by 15 socioeconomic areas. This highlights the need for groundwater quality monitoring.

Water Quality Laboratories: MEW has no water quality laboratories in Afghanistan. Given the high demand for both surface water and groundwater quality, and the responsibility of MEW in surface and groundwater monitoring, it is necessary to establish water quality laboratories at MEW.

The above hydrological issues point out that floods are a major natural hazard affecting life, livelihood, and the economy in Afghanistan. In addition, any deterioration of water quality may result in further aggravation of hardships experienced by the population. Climate change may also make the issues more complicated.

#### 6.4.3 UPPER-AIR SYSTEM

There are no functioning upper-air monitoring stations in Afghanistan. AMD has identified this as a deficiency and has proposed the installation of four upper-air observing stations in its strategic plan. Operating and maintaining these stations will obviously require training and financial resources. The plan recognizes that the desired spatial resolution of upper-air observations is 250 kilometers, which would require a total of 10–11 sites. Since the plan calls for four sites, an additional six to seven sites should be envisaged beyond 2021. A potential opportunity is the Aircraft Meteorological Data Relay (AMDAR) system; it facilitates the fully automated collection and transmission of weather observations from commercial aircraft as well as some military and private aircraft.

In terms of requirements, it would be necessary to equip the aircraft with the required software for reporting and to establish a means of receiving and processing the data for local use and putting it on the GTS facilitated by an existing data processing center (e.g., NOAA or

<sup>33</sup> Houben and Tünnermeier (2005).

EUMETNET). The associated ongoing communications cost might be in the order of US\$10,00-US\$20,000 per year to get the data from the aircraft to the ground and then to the data processing center.

#### **6.4.4 RADAR SYSTEM**

There are no weather radars in Afghanistan other than those used by Operation Resolute Support. The AMD strategic plan identified this as insufficient and proposed the installation of one weather radar by 2020. Although radars can be of great help in agriculture and transport, their cost, operation, and maintenance pose a serious challenge for the AMD under the existing constraints. The mountainous terrain of Afghanistan poses serious beam blockage issues. Furthermore, depending on the intended use of the radar, it may be of limited use outside of the local area of the radar itself. Taking all these issues into consideration, the return on investment may be too small to be warranted at this time. But this can be revisited in the future, following other essential capacity and infrastructure improvements, as well as improvement in the security situation.

#### **6.4.5 USE OF REMOTE SENSING PRODUCTS**

Large parts of Afghanistan do not have insufficient in-situ hydromet observing stations to support the reliable provision of EW and hydromet services. This is especially true in the mountainous and semiarid Helmand Province, the mountainous Amu Dayra Province and the Northern Plateau. These sparsely observed regions are where satellite data can be particularly useful as a complementary data source to in-situ systems and should be well integrated into the country's hydromet observing network to ensure maximum benefit and cost-effectiveness.

The current security concerns and geographic features in Afghanistan lend themselves for using remote sensing systems for data collection. Indeed, such systems may be the only source of information in some areas of Afghanistan, due to either the limited or lacking in-situ systems or the prevailing security

issues or hazards. Most stations tend to be located in more secure areas around Afghanistan's major cities due to the difficult security issues in the region. Integrating remote sensing data with those obtained from in-situ stations can be accomplished by using the latter as a validation or calibration point; by providing complementary maps of areas that are not observed by in-situ stations; or by blending the in-situ data with the remote sensing data using models or data assimilation techniques.

There is limited capacity in Afghanistan to systematically access, process, and integrate remote sensing products into hydromet services and EW systems, and no formal requirements have been identified for remote sensing products and services. The development of capacity in this area, however, will allow the use of remote sensing data to produce precipitation, floods, landslides, avalanches, extreme temperature, soil moisture, evapotranspiration, and land cover maps of Afghanistan in support of agriculture, and to support weather and hydrological forecasting and EW services. The section below provides an inventory and description of currently available and planned remote sensing hydromet and EW products and services provided by AMD, MEW, MAIL, and MPW, as well as ongoing projects and initiatives.

AMD has installed a meteorological satellite data reception station providing it with the capability of receiving satellite images and products from Meteosat-8. One of Meteosat-8's products, EUMETCast, provides information on severe weather and convective detection. EUMETCast data are available and used for weather forecasting at AMD and are shared between AMD and other national stakeholders. In the absence of weather radars operated by AMD, useful rainfall data can be obtained from the weather satellite.

MEW uses remote sensing to estimate seasonal water availability from snowpack. It is planned to use the snowpack information for flood forecasting and for enhancing in-situ hydromet monitoring. ICIMOD has supported capacity building activities for WRD staff on the use of remote sensing systems and Geographic Information System (GIS) in calculating water balance.

It is also partnering with WRD to undertake a snow and glacial study using remote sensing techniques.

MAIL has very high resolution land use imagery and is actively using remote sensing data to produce crop maps. However, they have very few remote sensing products related to precipitation, soil moisture, and evapotranspiration. MAIL has been successful in producing snow maps using satellite visible imagery. There are many ongoing capacity building and training initiatives underway at MAIL; however, these initiatives are limited with respect to processing and analyzing remote sensing data. There are ongoing plans with India to establish a satellite receiving station as well as to further improve MAIL's climate observing ground network.

#### 6.4.6 DATA MANAGEMENT AND ARCHIVING SYSTEMS: DATA COLLECTION SYSTEM, QUALITY SYSTEM, AND STORAGE AND ARCHIVING

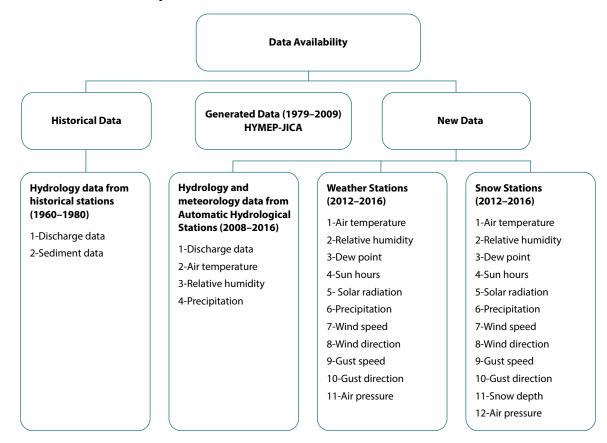
Meteorological and hydrological information, products, or services are only as good as the underlying data and information on which they are based. This necessitates good systems to manage meteorological and hydrological data as a priority, even in resourceconstrained environments. The hydromet services of many low- and middle-income countries do not have access to modern information systems. Their data are often held in paper archives or simple spreadsheets. Quality assurance and quality control (QA/AC) of data are another issue in many countries. Modern data management systems embed a data quality management framework, but many NMHSs do not regularly control the data quality. As observed in many developing countries, limitations of data collection and management also present a barrier to data sharing among different government departments, even if the protocols for such exchange exist.

The above situation is familiar in Afghanistan, which needs to develop an effective systematic means for sharing hydromet data and products as well as for sharing warnings or other products among the agencies. In addition, the main hydromet service providers need a comprehensive, reliable, and accessible database, as well as proper means for data processing, validation, and communication. AMD, WRD-MEW, and MAIL all have plans and ongoing activities for improving data processing, data QA/QC, and data management. Until 2017, AMD lacked any form of data management system including QA/QC. All AMD data are recorded on paper, and WMO is supporting the rescue in a digital database of historical data dating from the 1940s. There is potential for support from WMO to AMD in building capacity for processing, QA/QC and management of the data from the upgraded and new stations. As mentioned in Section 5.4.1, AMD has access to data from certain global centers such as ECMWF and NWS/NOAA through the METCAP+ system, as well as satellite data via the EUMETCast system of Meteosat-8. Some quality control is done by METCAP+ as well as the observers themselves, but these are not based on a rigorous quality management regime.

Hydrological data is managed by WRD-MEW. Hydrological data gathered from the five basins observing stations are transferred via a flash disk into the relevant PCs at the database room (there are five PCs for the five basins). This obviously means that data are not transmitted in real time for processing at the database room. Missing hydrological data from 1979 to 2009 are being filled through JICA HYMEP (Figure 30).

MEW has been supported by JICA HYMEP since 2013 to build capacity on hydrometeorological information management by establishing data processing and quality control, data storage, access and dissemination systems, and procedures. The meteorology section of MEW collects meteorological data from 26 meteorological and 30 snow observing stations. HYMEP already has done the quality control and archiving of data for 15 stations and the process is ongoing for the remaining stations. HYMEP also is supporting the development of a framework and procedures for data sharing within MEW and with other institutions such as AMD, MAIL, ANDMA, MRRD, and the National Environmental Protection Agency (Figure 31).

FIGURE 30 • Data Availability



Source: Government of Afghanistan (2016b).

The MAIL rain gauge network sends data once a day by phone, while monthly rain data sets are sent by regular mail. All data are stored in Microsoft Access and Excel. In terms of data quality, data from MAIL's manually observed stations are not measured according to standards. MAIL has a data portal that includes historical and estimated agromet information from the 1950s to 2016, land cover data for 1972, 1993, and 2011 and a variety of satellite images from 2005 to 2015. MAIL produces weekly, monthly, and seasonal agroclimate bulletins. The GIS/ Agromet-EW Unit is heading a Geospatial Working Group to establish a national data center for crop forecasting and drought early warning. It is expected that the above plans and ongoing efforts will yield a more common, useful and cost-effective benefit if they are properly coordinated among AMD, MEW, and MAIL.

AMD, MEW, and MAIL have ongoing activities for using hydrometeorological data to develop products for their own use. WMO supported AMD in developing capacity (Phase 1 of the AMD Strategic Plan, which ended in December 2017) to analyze weather, interpret NWP products, and prepare Flash Flood Guidance System (FFGS) bulletins. Once launched, Phase 2 will potentially focus on supporting AMD to secure access to aeronautical products and expand its capabilities for provision of improved weather forecasts and initiation of flood forecasting in collaboration with MEW and MAIL. The eventual goal of AMD is to establish efficient end-to-end early warning system and services for hydromet hazards. MEW uses snow, streamflow, and satellite data to produce water availability forecasts.

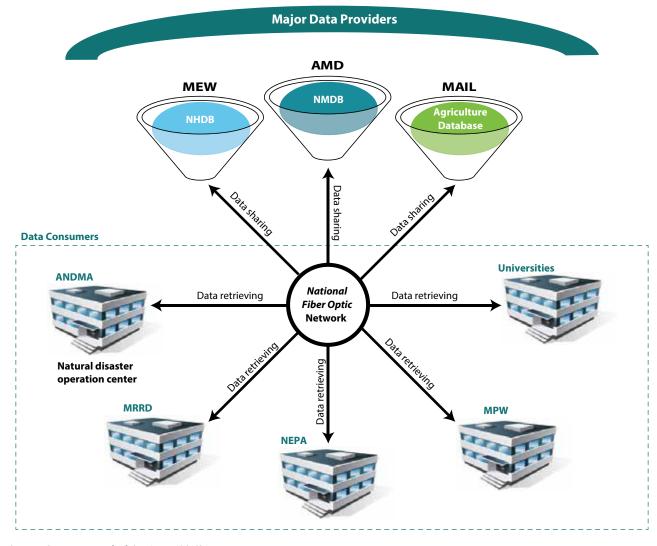


FIGURE 31 • Framework for a Hydromet Data-Sharing Platform

Source: Government of Afghanistan (2016b).

## 6.5 ICT Systems: Telecommunication Sy

#### Telecommunication System (Data Exchange and Distribution System, Transmission)

AMD does not have a satellite or a cable connection for data transfers; data flow from AMD's stations to the center takes place daily or six per hour by radio transmitter or phone. Internet bandwidth speed is very limited at 8 Mbps for the purpose of downloading products from global and regional centers. In 2017, WMO supported AMD to install a new IT infrastructure

and to procure new computers and printers for the forecasters and observers to establish a forecasting center. Currently, there is only one IT specialist at AMD managing the AMD website.

The MEW data management infrastructure is well developed and working properly. MEW has advanced computer systems for data management, as well as an effective data communication network (satellite and 3G connections).

MAIL's AWS data are sent via satellite connection. Data are transferred to the data center with satellite networks, phone, 3G connection, and cable DSL.

#### 6.6 Modeling Systems

#### 6.6.1 GLOBAL AND REGIONAL NWP SYSTEMS

AMD relied strictly on model data provided by ORS until recently, with ORS sending daily satellite images and model (ALADIN) outlooks from ORS's Meteorological Unit by e-mail to support AMD. The ongoing development and upgrading of AMD's communications infrastructure should allow access to NWP models (e.g., from ECMWF, the UK Met Office, and the Global Forecasting System (GFS) of the U.S. NWS). AMD issues public weather forecasts based on data accessed via METCAP+, which includes the GFS model with a coarse spatial resolution (22 km) freely available from the Internet and a cloud model from ECMWF. AMD would benefit from access to ECMWF data and products in graphical format at an annual cost of €3,500 (US\$2,870), which is the standard cost for image products. Although the ECMWF graphical products provide a significant tool to improve hydromet forecasting, the ultimate goal in forecasting should be access to digital data (e.g., from ECMWF 9-kilometer resolution). A software license is required, and extensive training in handling (use and manipulation) of the digital data from ECMWF is essential. The current staff underwent a 40-day training course in forecasting in Turkey that provided basic and general information on meteorological forecasting. AMD would also benefit from access to observational and NWP data from neighboring countries' NHMS (e.g., Pakistan Meteorological Department, India Meteorological Department, and Iran Meteorological Organization).

WRD uses the Hydrologic Engineering Center (HEC) Hydrologic Modeling System to analyze flood runoff. The system is designed to simulate the complete hydrologic processes of dendritic watershed systems. WRD also uses the HEC Statistical Software Package for flood probability and frequency. This software allows users to perform statistical analyses of hydrologic data. No models are used by WRD to produce flood forecasts. The implementation of forecast models is a high priority requirement to allow proper flood forecasting.

## 6.7 Objective and Impact Forecasting and Warning Systems

## 6.7.1 SEVERE HAZARD FORECASTING SYSTEMS

Many of the hazards affecting Afghanistan originate from hydromet events such as heavy precipitation prolonged dry spells or extreme temperatures. These are primary hazards which lead to secondary and tertiary hazards. For example, floods and flash floods follow weather events, either heavy rain, fast snowmelt from heat waves in the early spring, or a combination of both snowmelt or rain on snow. Landslides and avalanches may be other consequences of heavy precipitation. While droughts could result in heat waves and water scarcity, both droughts and frosts will result in damage or loss of crops and important impacts on human and animal health. Pest and disease outbreaks may be triggered by drought or excess precipitation. The distinction of hazards in such a cascading manner is the first step in progressing from weather forecasts and warnings to multi-hazard, impact-based forecasts and warnings (Table 7).

Successful impact-based forecasting requires collaboration with others who have the additional expertise, resources, and knowledge and data. Forecasting severe hazards will require a well-established weather forecasting system on different time scales.

#### **Hydrological Forecasts**

A considerable amount of the loss and damage could be avoided if the people to be affected are warned in advance. The absence of such a warning system using modern forecasting and dissemination systems is a major issue to be addressed in Afghanistan. In producing hydrological forecasts, close collaboration between NMHSs and NHSs is essential. Hydrological services are dependent on meteorological data in the form of quantified estimates of observed and forecasted precipitation and temperature, as well as such

TABLE 7 • Primary, Secondary and Tertiary Hazards Cascading from Hydrometeorological Events

Event	Primary Hazard	Secondary Hazard	Tertiary Hazard
Thunderstorm	<ul><li> Heavy rainfall</li><li> Strong winds</li><li> Lightning</li></ul>	<ul><li> Flash floods</li><li> River floods</li><li> Landslides</li></ul>	<ul> <li>Damage to dams and structures, embankment, irrigation and drainage facilities, pumping facilities</li> <li>Submerging fields</li> <li>Loss of infrastructure systems and services (shelter, energy, transport, schools, hospitals, communications)</li> <li>Widespread economic losses</li> <li>Infectious disease</li> <li>Insect and pest problems</li> <li>Sand and silt deposition</li> <li>Waterborne diseases</li> <li>High sediment runoff into reservoirs</li> </ul>
Drought	High temperatures     Heat waves     Less rainfall	Water scarcity     Low flow     Less inflow     Crop damage     Forest and surface fires	<ul> <li>High evaporation loss in reservoirs</li> <li>Shortage of storage water in reservoirs</li> <li>Insufficient diversion in channels</li> <li>Salt-affected soil</li> <li>Food shortages</li> <li>Energy shortages</li> <li>Pumping system difficulties</li> <li>Air pollution/haze</li> <li>Smog/dust</li> </ul>
Extreme Temperature	Heat waves     Heat-related complications with livestock and animals	<ul><li>Heat stroke</li><li>Widespread fires</li><li>Urban fires</li><li>Biological hazards</li><li>Stress on vegetation</li><li>Water insecurity</li></ul>	<ul> <li>Socioeconomic impacts</li> <li>Hydropower shortage</li> <li>Changes in groundwater level</li> <li>Waterborne diseases</li> <li>Food shortages</li> </ul>

environmental variables as dew point, wind speed and direction, and solar radiation. Too often these data and products are provided to NHSs as inputs for hydrologic modeling as an afterthought, without consideration of required data formats, timeliness, and delivery methods. NHSs are forced to improvise with data and weather forecast delivery that is generally inadequate for their needs. These considerations are particularly important in Afghanistan due to the separation of responsibilities for flood forecasting between AMD and WRD-MEW.

Floods and flash floods are a major source of death and property loss in Afghanistan. Over a thousand (1,038) flood events occurred between 2012 and 2015, resulting in the deaths of 204 people, with 212 injured, 34 missing, and nearly 297,000 affected.<sup>34</sup> Information on economic loss was not available, with the exception of losses from seven nonconsecutive years between 1978 and 2014 amounting to US\$549 million (Deltares, 2016). Figure 7 in Chapter 2 presents the Flash Flood

Susceptibility Index by administrative regions. It clearly shows that a large part of the country is exposed at a considerably high risk to flash floods.

Specifically, the mountainous northeast part of the country and some of the central provinces are particularly vulnerable to floods and flash floods. Flash floods are triggered by high rainfall intensities that exceed the infiltration intensity and result in a high amount of surface runoff. In comparison to floods, here the saturation of soil and the amount of free soil storage capacity play a less important role. Urban floods are induced by the same characteristics as flash floods with the difference that infiltration of paved areas is close to zero and smaller rainfall intensities will result in high surface runoff. Soils with moisture below saturation levels still may lead to flash floods in response to precipitation events. Therefore, although extreme precipitation will result in flash floods, heavy precipitation may or may not cause flash floods, depending on the soil condition. WMO with funding from USAID has planned the development of a Flash Floods Guidance System (FFGS). Once implemented, the system

<sup>34</sup> Deltares (2016).

will offer two new features: (i) river routing that uses runoff, soil moisture, and other FFGS parameters and combines them with the channel geometry and profiles to estimate discharges at the critical points along the river (i.e., a river routing module can be expanded to inundation mapping, reservoir management, and water resources management); and (ii) landslide/mudflow.

AMD is responsible for weather observations and forecasting (including flash floods), while WRD-MEW is responsible for flood forecasting. However, forecasting flash floods under currently available techniques, such as the Global Flash Flood Guidance (GFFG) System, requires an assessment of the current capacity of the soil to absorb additional moisture, and WRD-MEW, being responsible for flow forecasting, is the agency in the best position to assess the capacity available for soil moisture. It should however be noted that flash floods cannot be forecasted in the same way as floods. These events depend on convective cells, which are more random than large synoptic rainfall events. Early warning for flash floods requires storm tracking by weather radar. Often the affected region can be anticipated, but a localization of such events with an area of 1-30 km<sup>2</sup> in time is not possible. Close collaboration between AMD and WRD-MEW is key to successfully forecast flash floods.

Reliable hydrological forecasts require weather forecasts on various timescales: up to 14 days for rain-induced flood forecasts, several weeks for snowmelt-induced floods, two to four weeks for reservoir management, and monthly and seasonal for droughts. In addition, river levels and discharge, precipitation, snow conditions (snow cover area and snow-water equivalent), temperature, and other meteorological observations are all necessary inputs for hydrological forecasting models. WRD-MEW collects river and snow observations, while AMD, WRD-MEW, and MAIL collect meteorological and climate observation data.

With support from WMO, AMD issued its first flood early warning for the country's south and southeast regions in August 2017, using data from EUMETCast and METCAP but not FFGS (which had not yet been implemented). Afghanistan is part of the WMO's South Asia Flash Flood Guidance System, but the project has not been implemented.<sup>35</sup> With the aid of Meteosat-8's EUMETCast, information on severe

weather and convective conditions is available to AMD. Once implemented, the FFGS will be operated by an agreed leading agency.

WRD-MEW has plans for establishing a Flood Forecasting and Early Warning System (FFEWS) to issue hydrological forecasts (both river and flash floods). Those warnings would be issued to the relevant river basin authorities and ANDMA. MEW is initiating the establishment of these services under the newly established Flood and Drought Forecasting Division. This division predicts annual surface water resources in one watershed based on the estimation of the snow water equivalent (SWE). FEWS NET produces maps with SWE observations and posts those maps on the Internet, which are then printed and scanned by MEW before being converted into a GIS layer to produce an estimate of SWE in the basin. Finally, using GIS and a regression approach, SWE is converted to estimated surface water resources available at several sections of the watershed. However, the procedure of scanning the image is time consuming and MEW could receive the original digital SWE estimate from the USGS simply by requesting it. Likewise, MAIL could use water supply forecasts for irrigation management on all irrigated lands. MEW issues a water supply outlook for a single river at a single point. Effective coordination between MAIL, MEW, and AMD could ensure that MAIL receives a water supply outlook that considers the supply of water from snow melt (MEW-WRD), the expected precipitation and temperatures for the growing season (AMD) and water usage along the river reach (MAIL). This would allow MEW to issue reliable forecasts across the country.

As WRD-MEW has taken the initiative to produce an outlook of water supply for irrigation purposes in one watershed, as well as a training program for its hydrologists, there is a reasonable degree of confidence that with proper training and a forecasting infrastructure setup, WRD-MEW will be capable of operating a hydrological forecast service for Afghanistan. WRD-MEW would cover, in addition to water supply for irrigation, flood forecasts. However, interagency collaboration is critical.

#### Landslides

There are several types of landslides and several trigger mechanisms. Only certain types of landslides are amenable to instrumentation and observation,

and these include slowly evolving (bedrock or soil) landslides, or landslides that occur in high risk mountainous areas after forest fires that may lead to debris flows (commonly known as mudflows). Earthquakes or slope saturation by water infiltration resulting from precipitation, snowmelt, changes in reservoir elevation, or groundwater levels can trigger rapidly evolving landslides, such as bedrock slides. In conclusion, among the different classes of landslides, only those triggered by water infiltration are suitable for forecasting.

The current debris-flow warning demonstration system in Southern California (U.S.) is a joint USGS and NOAA effort. NOAA's system is based on techniques derived from the Flash Flood Guidance (FFG) approach and requires observation of past debris flows to calibrate the system. In operation, the system has demonstrated that providing reliable debris-flow forecasts still has a long way to go. USGS is currently developing new mechanistic models based more on the physical characteristics of the terrain and properties of the precipitation events and soil moisture status rather than on more empirical approaches used in the FFG.

In Afghanistan, due to the low forest cover over most of the country, debris flows occur in non-burned areas. The location of the debris flow is highly dependent on very small-scale features of the terrain and the precipitation event. Fine-scale information on soils is difficult to obtain, and high resolution precipitation imagery requires radar observations. Those are not available in Afghanistan; however, satellite-based precipitation observations in near-real time can help develop this forecast in the future. The Multi-Hazard Risk Assessment report identified 219 debris flows in 11 districts in Afghanistan (Table 8).

Even though precipitation is the main driver of debrisflow generation, prior soil moisture also plays a role. Therefore, in addition to the standard weather stations, there is a need for monitoring soil moisture at different depths. It is virtually impossible to select a priori where debris flows will occur in Afghanistan (Figure 32).

Debris flows, unlike floods and avalanches, permanently change the affected terrain, so setting up observation networks on past debris-flow sites may not yield valuable information. Further, debris-flow landslides may stop moving before reaching the bottom of the slope. This implies that the location of a debris-flow

**TABLE 8 • Debris Flow in Afghan Districts** 

District	Number of Locations
Bamyan	31
Lal Wa Saranjal	4
Pashtun Kot	21
Darah Suf-e-Bala	59
Chah Ab	12
Argah Khwa	1
Faiz-Abad	26
Khash	3
Argo	25
Yamgan	31
Qaysar	6
Total	219

Source: Deltares (2016).

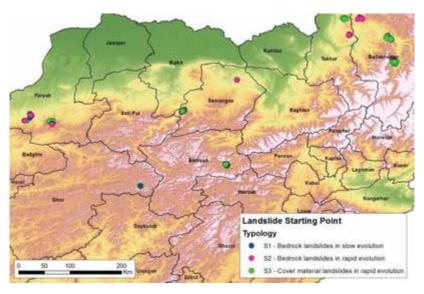
landslide depends not only on the local geological and morphological conditions of the terrain, but also on very localized factors causing heavy infiltration of water into the soil.

While it is feasible to forecast floods using basin precipitation estimates, forecasting debris flows, and to a lesser extent flash floods, requires high-resolution precipitation estimates, which are only achievable from radar or satellite observations. The localized nature of debris-flow generation requires a high-spatial resolution observation network for precipitation, like that obtained from weather radars. But debris flows occur in mountainous areas, and it is precisely in those areas where ground-based radar observations tend to have problems from the blocking effect of the mountains. Hopefully, real-time precipitation observations from satellites will improve in the coming years and provide the required high-resolution spatial imagery.

Any type of landslide forecasting capability requires coordination among AMD (weather observations and forecasting, remote sensing), MEW (water infiltration, snow observations, runoff forecasts), MAIL (land use, land cover), Afghan Geological Survey (geologic conditions, lithology, soil cover) and MPW (road infrastructure).

Afghanistan currently does not have a capability for landslide forecasting. Although the science of landslide forecasting is still under development, an appropriate strategy for landslide problems exists. This involves the

FIGURE 32 • Landslide Locations



Source: Deltares (2016).

use of a digital terrain model and a GIS-based analysis of soil conditions and slope conditions in relationship to the storage capacity of upper soil layers and the depth of surface runoff that could be expected. In this way, the most endangered sites could be identified. A terrain analysis could be done from time to time using LiDAR to monitor the changes in landslide risk. The existing debris-flow demonstration systems worldwide (NOAA-USGS Debris Flow Task Force, 2005) have not been deployed in Afghanistan.

#### **Avalanches**

Avalanches are a major source of deaths and property damage in Afghanistan, though of negligible impact on transportation infrastructure. The main factors in avalanche generation include snow depth and profile, fresh snowfall, and wind speed and direction.

WRD-MEW collects data for snow depth and glaciers from five river basins. Remote sensing is used to monitor snow cover with support from ICIMOD. Their purpose, however, is directed toward water supply forecasts and not necessarily toward avalanche forecasting or early warning. Deltares (2016) notes that the current 30 snow stations available in Afghanistan are insufficient for nationwide avalanche assessment. The report provides a list of data relevant to snow avalanche hazards and risk mapping and modeling, including topographic, meteorological, cadastral, and statistical datasets.

There is no avalanche forecast service in Afghanistan. Likewise, there appears to be no snow observation stations dedicated for the prediction of avalanches, with the exception of two stations provided to MPW by ORS on the Salang Pass. To develop an effective avalanche forecasting service in Afghanistan, the number of stations need to be increased to cover all high-risk areas (high probability of occurrence and a high cost in terms of lives or property losses). The new stations should measure the parameters specific to snow avalanche triggering as mentioned above. Given that avalanches tend to recur in the same geographical area, it is possible to prioritize needed locations for new stations.

#### **Droughts**

USAID, USGS, NOAA, NASA, the U.S. Department of Agriculture (USDA), and two private organizations (Kimetrica and Chemonics) work with local governments and NGOs to assess the risks of food shortages in Afghanistan through FEWS NET. The Standard Precipitation Index (SPI), the Palmer Drought Severity Index (PDSI) and the U.S. Drought Monitor (USDM) are used. The fourth drought index that may be suitable for Afghanistan is the Normalized Deficit Vegetation Index (NDVI), which is based on satellite observations and assessment of vegetation health. FEWS NET produces both observations and forecasts and relies heavily on satellite-based observations, which makes

it particularly suited for Afghanistan, given the sparsity of ground-based observations in the country. These products, however, do not provide the necessary resolution for the relevant institutions to plan mitigating actions ahead of drought. Observations are provided by NASA (SWE), NOAA (rainfall, temperature) and the USGS (NDVI). It is essential to build the technical capacity of the AMD staff so they can use and build on this information. An important requirement for AMD is developing monthly and seasonal long-range weather forecasting by applying the Regional Climate Downscaling (RCD) methods to provide detailed and accurate representation of localized extreme climate events, and training of staff in downscaling of climate models techniques.

Collaboration among AMD (with the development of RCD), MEW, and MAIL should enable the development of an effective drought forecasting service, covering the meteorological, agricultural, and hydrological droughts. The three agencies together can capture the information needed for the forecast, but no one single agency can do so by itself.

### 6.7.2 VERY SHORT- AND SHORT-RANGE FORECASTING SYSTEMS

Other than a plain language, three-day forecast produced in Dari (Figure 33), until quite recently AMD had no weather forecasting system specifically developed

FIGURE 33 • Sample Three-Day Forecast Produced by AMD



METEOROLOGICAL APPEARANCE			
According to recer	According to recent evaluations		
Northeast and Eas	Northeast and Eastern part of Afghanistan will be affected by rain.		
WARNING:			
Cloud Cover and Wind Speed and Direction in Afghanistan:			
Kabul	KABUL	Will be sunny. Wind speed is between 3-6 knot from NNW direction.	
Central Zone	Ghazni Bamyan	Will be sunny. Wind speed is 4–6 knot from NW. Will be sunny. Wind speed will be 3–4 knot from NNW direction.	
North Zone	Maimana Mazar-e-Sharif	Will be sunny. Wind speed will be 4–5 knot from W. Will be partly sunny. Wind speed is 15 knot from WSW direction.	
North East Zone	Faizabad Kunduz	Will be sunny. Wind speed will be between 6-7 knot from W. Will be cloudy. Wind speed is between 5-6 knot from SW direction.	
West Zone	Cheghcheran Herat	Will be sunny. Wind speed is between 5-6 knot from NE direction. Is expected to be sunny. Wind speed is 15-21 knot from NE direction.	
South West Zone	Lashkargah Farah Kandahar	Will be sunny. Wind speed is between 4–5 knot from S direction. Will be sunny. Wind speed is between 16–18 knot from N. Will be sunny. Wind speed is between 7–8 knot from NNE direction.	
East Zone	Gardiz JalalAbad	Will be sunny. Wind speed will be 8 knot from N. Will be sunny. Wind speed is between 13–15 knot from WNW direction.	

Source: AMD (2018).

for Afghanistan. Those plain language forecasts have now been expanded upon slightly for select cities (see <a href="http://www.amd.gov.af/">http://www.amd.gov.af/</a>).

India is keen to play a key part in AMD's development. AMD has signed an agreement with the India Meteorological Department (IMD), National Center for Medium Range Weather Forecast (NCMRWF), Regional Integrated Multi-Hazard Early Warning System (RIMES) and Ministry of Earth Science for a five-year special program designed for AMD rehabilitation including equipment and training of AMD staff. In turn, India requires AMD to distribute synoptic meteorological observation data to IMD to assimilate within its meteorological network.<sup>36</sup>

As part of its future development, AMD should have a communications infrastructure that supports transmitting weather forecasts to stakeholders such as ANDMA, MEW, MAIL, and MPW.

## 6.7.3 MEDIUM- AND LONG-RANGE FORECASTING SYSTEMS

Medium-range forecasts cover up to 10 days ahead. Long-range forecasts (LRF) are monthly and seasonal forecasts that are required for planning purposes in different sectors. LRFs are available on several websites. The ECMWF website includes EUROSIP products, which are multi-model seasonal forecasts from the ECMWF, Met Office, Météo-France, U.S. National Oceanic and Atmospheric Agency National Centers for Environmental Prediction (NOAA/NCEP) and Japan Meteorological Agency (JMA). The WMO Lead Center for Long-Range Forecast Multi-Model Ensemble (<a href="https://www.wmolc.org/">https://www.wmolc.org/</a>) provides access to the 12 Global Producing Centers for long-range forecasts. A global climate model (GCM) can provide reliable prediction information on scales of around 1,000 km  $\times$  1,000 km, covering what could be a vastly differing landscape (e.g., from very mountainous to

flat coastal plains) with varying potential for droughts, floods, or other extreme events.

While GCMs can provide projections of how the climate of the earth may change in the future, the impacts of a changing climate and the adaptation strategies required to deal with them occur on regional and national scales. This is where Regional Climate Downscaling (RCD) provides projections with much more detail and more accurate representation of localized extreme events. This supports more detailed impact and adaptation assessments and planning. There is a lack of capability in medium- and long-range forecasting in Afghanistan to provide users such as the agriculture, energy, health, and transport sectors as well as disaster management with forecasts and outlooks necessary for planning and operation purposes.

#### 6.8 Current System

Figure 17 in this Road Map presented the system-of-system concept in the structure and functioning of a modern NMHS. Figure 34 reflects an analysis of AMD's current system of systems in producing and delivering hydromet products. It is assumed that AMD has access to the meteorological data collected by WRD-MEW and MAIL, hence the green area in the "external data systems." The approximate capabilities for each system are indicated as percentages in Table 9 relative to a full capacity (100 percent), for example in accessing and using global NWP systems or providing a full suite of PWS to all users. This figure highlights gaps in the present AMD system and provides insight into areas that require investment for improved service delivery.

A similar system of systems for hydrological and flood forecasting services shows the status of the MEW production and service delivery systems and the associated enabling environments of capacity building and technical capabilities (Figure 35). The approximate capabilities for each system are indicated in Table 10.

<sup>36</sup> Met Office (2012).

Actions, service monitoring, and forecasting and warning systems feedback systems Monitoring and observing systems Modeling systems Service delivery systems Public weather services system Severe hazard Global NWP systems forecasting systems Service systems for Global data system public G2G-disaster management Regional NWP systems Nowcasting system National data systems service system Service systems for national and provincial Limited area model Surface obs systems Very short-range forecasting system system G2G agriculture service system Upper air systems Nowcasting model Short-range forecasting system system G2G water and Service system energy management Radar system businesses Hydro modeling Medium-range systems forecasting system Data management and archiving systems G2G and G2B aviation Long-range services system forecasting system ITC systems External data systems Data comms G2G and G2B climate services system Technology infusion systems Computing hardware and software systems External research and Quality management systems | development systems | Communication systems Institutional management Public-private cooperative services systems development systems Operational management Cloud-computing Transition research to systems operations systems to key businesses Capacity building Met/hvdro institutional Stakeholder institutions End-user training and outreach

FIGURE 34 • AMD System of Systems, Current Capacity

Note: White: lack of capability in a particular system, Green: existing capability in a particular system, Gray Line: where no capability and no activity exist in the system (courtesy David Rogers 2018).

TABLE 9 • AMD System of Systems, Approximate Current Capacity (%)

Monitoring and Observing Systems	Modeling Systems	Objective and Impact Forecasting and Warning Systems	Service Delivery Systems	Quality Management Systems	ICT Systems	Capacity Building
Global data 30%	Global NWP 20%	Severe hazard forecasting	Public weather services	Institutional management	Data communication 10%	Met/hydro institutional education and training
National data: Surface obs.	Regional NWP	Very short-range forecasting	30% Agricultural service 30%	Operational management	Computing hardware and software	20%
Data management and archiving 10%		Short-range forecasting 30%	Water and power management service		Communications 10%	
External data 50%						

Actions, service monitoring, and feedback systems forecasting and warning systems Monitoring and observing systems Modeling systems Service delivery systems Public hydrological services system Severe hydro hazard Global NWP systems Service systems for Global data system Nowcasting system/ flash flood guidance G2G disaster Regional NWP systems management service system National data systems Service systems for Limited area model Surface obs systems national and provincial Very short-range-flood forecasting system system G2G agriculture service system Hydro modeling systems Short-range flood forecasting system G2G water and Service systems for power management services system Radar system businesses Medium-range flood forecasting system Data management and archiving systems Long-range flood ITC systems forecasting system External data systems Data comms G2G and G2B climate services system Technology infusion systems Computing hardware and software systems External research and Quality management systems | development systems | Communication Institutional management Public-private cooperative services systems development systems Operational management Cloud computing Transition research to to key businesses systems operations systems Capacity building End-user training and Hydro institutional education and training Stakeholder institutions outreach

FIGURE 35 • MEW System of Systems, Current Capacity

Note: White: lack of capability in a particular system, Green: existing capability in a particular system, Gray Line: where no capability and no activity exist in the system. (courtesy David Rogers 2018).

TABLE 10 • MEW System of Systems, Approximate Current Capacity (%)

Monitoring and Observing Systems	Modeling Systems	Objective and Impact Forecasting and Warning Systems	Service Delivery Systems	Quality Management Systems	ICT Systems	Capacity Building
Global data system 30%	Hydro modeling 20%		Public hydrological services 20-30%	Institutional management 35%	Data communication 40%	Met/hydro institutional education and training 50%
National data: surface obs.		Seasonal (medium-range) forecasting	Agricultural service 20-30%	Operational management 40%	Computing hardware and software 30%	
Data management and archiving 40%			Water and power management service 20-30%		Communications 40%	
External data 40%			Disaster management service 20-30%			

## 7. MODERNIZATION OF METEOROLOGICAL AND HYDROLOGICAL SERVICES AND EARLY WARNING SYSTEMS

#### 7.1 Value Chain Approach

Stakeholder requests for improved AMD and WRD-MEW forecast and warning services clearly reflect the need to modernize the two departments' infrastructures beyond just the observation and data-gathering systems. Fit-for-purpose services are the priority of all users (Photo 3). For both AMD and WRD-MEW identification of the users of their services and users' needs is a first step in the modernization of these organizations. A well-planned and organized NMHS should play a key role in early warning systems and services

Photo 3: Modern Forecaster Workstation in Cambodia

(EWS). Producing and disseminating warnings that are targeted to the impacted areas and populations are the main mandate of any NMHS. The introduction of impact-based forecasting and warning services is the way of future NMHS operations in collaboration with relevant government organizations and especially the NHS and ANDMA. The public will need to be educated and the emergency management authorities will need to be trained on the potential impacts of severe hydrometeorological events to take protective actions.

Given all the arguments in its favor, modernizing a NMHS has proved to be a complex, time-consuming





Source: Rogers and Tsirkunov (2013)

and expensive task in many countries, including developed economies. The modernization of the U.S. National Weather Service took over 10 years and cost US\$4.5 billion.<sup>37</sup> A detailed account of the modernization of the Japan Meteorological Agency (JMA)<sup>38</sup> provides a wealth of experience and guidance for countries intending to embark on such a modernization. To this end, before proposing modernization activities for the AMD and WRD-MEW, it would be reasonable to present a brief description of the main elements of a well-functioning NMHS.

The operation of a NMHS in any country is based on observations and data collection; data processing; telecommunications; preparation of forecasts, warnings, and climate advisories; and dissemination of forecasts and other specialized information through the media and other channels to users (Figure 36). No country is alone in undertaking these tasks; the combination of many networks, centers, and hubs on global, regional, and national scales form the intricately interconnected world of global hydrometeorology. The

FIGURE 36 • Schematic of Global Observing, Telecommunication, Data Processing, Forecasting and Dissemination System



Source: Rogers and Tsirkunov (2013).

Note: Compilation of different systems of observation, telecommunication, data processing, forecasting, and dissemination based on the WMO World Weather Watch System.

three components of observations, telecommunications, and data processing and forecasting together comprise the WMO World Weather Watch Program.

The Global Observing System, although extremely complex, is perhaps one of the most ambitious and successful instances of international collaboration in the last 100 years. The system consists of a multitude of individual observing systems owned and operated by many national and international agencies. The Global Telecommunication System (GTS) is the communications and data management component that allows the World Weather Watch to collect and distribute information critical to its processes. The GTS is implemented and operated by the NMHSs of WMO members and by intergovernmental organizations, such as ECMWF and the EUMETSAT. The GTS also supports other programs, facilitating the flow of data and processed products to meet WMO members' requirements in a timely, reliable and cost-effective way. It ensures that all members have full access to meteorological and related data, forecasts, and alerts. The Global Observing System evolved into the WMO Integrated Global Observing System (WIGOS) and the GTS expanded into the WMO Information System (WIS).

The Global Data Processing and Forecasting System (GDPFS) encompasses all forecasting systems operated by WMO members. It enables members to make use of the advances in NWP by providing a framework for sharing data related to operational hydrology, meteorology, and oceanography. The main support for the exchange and delivery of these data is the WIS.

The value of the products and services of NMHSs is manifested in the way they are used by the recipients. The generation of meteorological and hydrological value can be depicted in a "value chain"<sup>39</sup> linking the production and delivery of services to user decisions and the outcomes and values resulting from those decisions (Figure 37). Potential value is added at each link of the chain (moving from left to right in Figure 37) as services are received by users and incorporated into or considered in decisions. Value adding processes involve tailoring services to more specialized applications and decisions (i.e., making the information more relevant and trustworthy) or expanding the reach of an information product to ever-greater audiences (e.g.,

<sup>37</sup> Ibid.

<sup>38</sup> World Bank (2017).

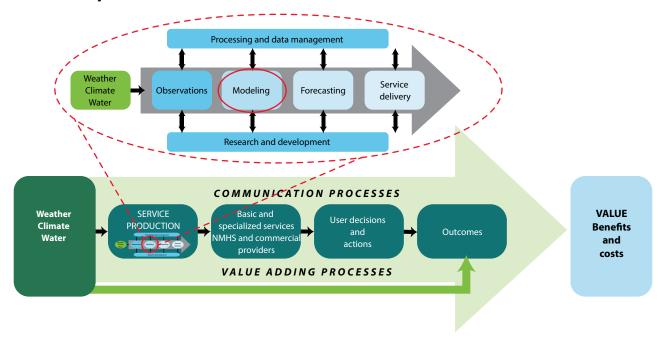


FIGURE 37 • Hydromet Production Value Chain

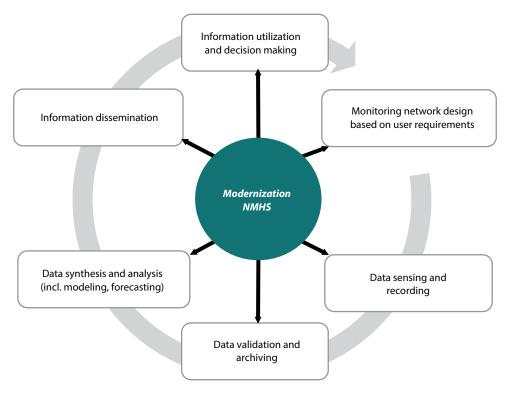
Source: WMO, World Bank/GFDRR, USAID (2015).

public, decision makers, and clients). In a modernized, well-functioning NMHS, every link in this chain is strong, helping to deliver value to the society at the end of the chain. In contrast, in a less developed NMHS, the chain often stops at observation or forecasting without a robust modeling and service delivery capability, and a broken link somewhere in the value chain would result in producing suboptimal, and in worst case, no value at all to the society.

Modernizing NMHSs cannot be piecemeal, however it could be implemented in a phased approach stretched over a number of years as long as the initial plan takes into consideration every component of every system and the level of improvement needed. In the end of the implementation of the plan, the process should be transformative, ensuring NMHSs can deliver the services stakeholders expect. <sup>40</sup> As part of its modernization, significant improvement of interrelated elements of meteorological and hydrological monitoring networks, forecasting, and service delivery is necessary. This includes new technologies for data sensing and recording, data validation and archiving, and modern scientific-based tools for forecasting, dissemination, and communication of products and services (Figure 38).

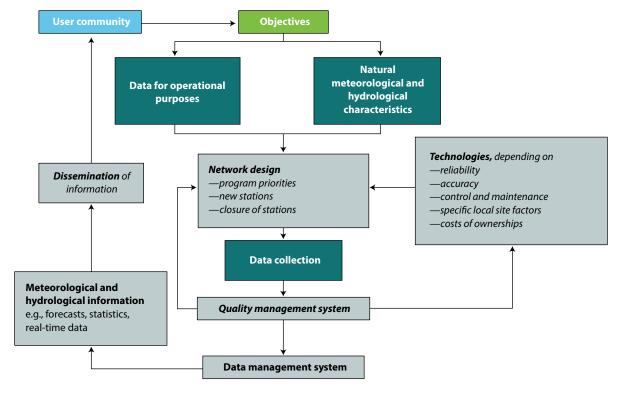
Such improvement requires the integration of five essential elements in the monitoring program of an NMHS,<sup>41</sup> as follows: quality management system (QMS), network design, technology, training, and data management. Network design has to be an ongoing process based on user needs, with new stations being established and existing stations being discontinued as program priorities and funding evolve. Selecting the best technology for data sensing at a given location is a very complex task. There are many technologies available and for each combination of these technologies, there are numerous vendors and products available. Network operators must consider additional factors such as reliability, reporting accuracy, costs, operation and maintenance requirements, durability, and site specifications. Data management ensures the proper storing, validating, analyzing, and reporting of vast amounts of data and establishes the validity of the data by providing evidence of compliance with the QMS. Finally, no investment in technology can compensate deficits in human capacities for which continuous training is essential. Figure 39 gives an overview of the flow of data and information in modern hydrometeorological services.

FIGURE 38 • Schematic of NMHS Modernization



Source: Courtesy Andreas Schumann 2017.

FIGURE 39 • Data Flow in Hydrometeorological Services



Source: Courtesy Andreas Schumann (2017).

The socioeconomic benefits of modernization will be manifested in managing risk and aiding decision making in (i) weather-related disasters and (ii) economic development. This is especially the case for floods, which have the biggest impact on the poor and vulnerable populations. Improving the forecasting and early warning of hydrometeorological hazards will contribute to building resilience for communities and sectors at risk. A substantial modernization program for any NMHS should typically include three components,<sup>42</sup> namely: (i) enhancement of service delivery systems; (ii) institutional strengthening and capacity building; and (iii) modernization of observation, ICT, and forecasting infrastructure. The activities proposed in the subsequent sections are in line with this principle. They aim to strengthen the AMD and WRD-MEW's institutional basis: to enhance a legal and regulatory framework and to develop the capacity of staff; to technically modernize the observation, ICT, data management, and hydromet forecasting infrastructure and facilities; and, most importantly, to improve the delivery of hydromet and EWS to the Afghan people and weather-dependent sectors.

# 7.2 Development Partners and Cooperation

There are a number of ongoing initiatives that aim at strengthening early warning systems and hydromet services in Afghanistan. It is therefore crucial that planned initiatives will build upon the activities and achievements of ongoing projects such as those being implemented through USAID/WMO, World Bank Irrigation Restoration and Development Project (IRDP), USAID/FEWS NET, USAID/NASA SERVIR, USAID/Information Management and Mine Action Program (IMMAP) and JICA HYMEP.

Any new project for modernizing AMD would benefit from consolidating the achievements so far of the USAID/WMO project to strengthen early warnings of hydromet hazards and by taking into consideration the AMD's five-year strategic plan (2017–21). Similarly, there is significant opportunity for coordinating and consolidation of resources with the ongoing World Bank IRDP, which is considering the effective use of regional

and global products to ensure cost-effective system development and area coverage. In addition, there is enough information to allow MEW to potentially issue long-range forecasts on drought. Both the USAID/ NASA SERVIR project and USAID/IMMAP offer many opportunities for MAIL and MEW as well as AMD to use, coordinate, and share geospatial information and satellite data essential to enhance each institution's observation network. The database proposed by JICA HYMEP should serve as a good working model to expand into a national hydromet database and link in ANDMA and MRRD for EW and dissemination purposes. The scope of the database should be expanded to receive data/information from AMD, MEW, MAIL, and MPW, as well the following portals: SERVIR, Afghanistan Spatial Data Center, and FEWS NET data. A more detailed description of the existing regional and international initiatives is provided below.

#### 7.2.1 REGIONAL INITIATIVES

- FEWS NET applies satellite-based observations to develop precipitation maps, soil moisture maps, and regional forecasts, which makes it particularly suited for Afghanistan, given the sparsity of ground-based observations in the country. FEWS NET provides information to potentially allow Afghanistan agencies to issue long-range forecasts on drought. Satellite data is valuable for MAIL in providing a view of crop and water conditions across the entire country at a single glance. MAIL has been supported by Food and Agriculture Organization (FAO), FEWS NET, and SERVIR to develop agricultural drought early warning, agro-crop models for crop forecasting and pest and disease early warning. MEW has been using FEWS NET maps for its seasonal runoff forecast on a single basin, as well as the FEWS NET project SWE maps to forecast water availability. FEWS NET makes available digital maps of the snow properties (SWE and snow cover area), which are directly readable by GIS. While FEWS NET provides a large-scale overview of the drought situation, more detailed and higher resolution information is needed to more effectively aid in planning and decision-making purposes and for issuing accurate warnings.
- SERVIR and ICIMOD empower decision makers with tools, products, and services to act locally on climate-sensitive issues such as hydromet-related disasters, agriculture, water, ecosystems, and land use. The availability of remote sensing products from

<sup>42</sup> Rogers and Tsirkunov (2013).

FEWS NET, SERVIR, and ICIMOD are greatly accelerating the use of such products for hydromet and EW services in Afghanistan. These products should be used in conjunction with climate downscaling techniques to produce more detailed information on smaller scales to increase their usefulness.

 In addition, JICA HYMEP is supporting MEW in developing other products such as runoff analysis, flow duration curves, flood and rainfall frequency analysis, basin average rainfall, and basin water balance. The World Bank IRDP is planning to support MEW in developing hydromet information products for river basin planning, dam development and operation, flood risk management, and irrigation planning.

#### 7.2.2 INTERNATIONAL INITIATIVES

There are a number of ongoing international initiatives for remote sensing that offer potential benefits for Afghanistan's hydromet and EW systems and services:

- The United Nations Platform for Space-based information for Disaster Management and Emergency Response (UN-SPIDER) was established in 2006 to provide information for humanitarian aid and emergency response, with a particular focus on assisting developing countries to gain access to satellite data for emergency preparedness and response needs.
- The FAO Global Information and Early Warning System (GIEWS), established in the wake of the world food crisis of the early 1970s, provides information on food production and food security and consists of a worldwide network including 115 governments, 61 nongovernmental organizations (NGOs) and numerous trades, research, and media organizations.

The Global Disaster Alerts and Coordination System (GDACS), developed by the Joint Research Centre of the European Commission and used jointly by the European Commissions and the United Nations Office for the Coordination of Humanitarian Affairs (OCHA) is a fully automatic 24/7 alert system which gathers data about natural severe events (earthquakes, tsunamis, tropical storms, floods, and volcanoes). GDACS collects near-real time hazard information and combines this with demographic and socioeconomic data to perform an analysis of the expected impact. This is based on the magnitude of the event and possible risk for the population. The result of this risk analysis is distributed by the GDACS website and alerts are sent via e-mail, fax and SMS to subscribers in the disaster relief community and all other persons that are interested in this information.

Additional initiatives include UNOSAT, DLR-ZKI, SERTIT, the Dartmouth Flood Observatory, the Global Monitoring for Environment and Security (GMES) of the European Commission and the European Space Agency (ESA), PREVIEW (Prevention, Information and Early Warning pre-operational services to support the management of risks), LIMES (Land and Sea Integrated Monitoring for Environment and Security), GMOSS (Global Monitoring for Security and Stability), SAFER (Services and Applications For Emergency Response), and G-MOSAIC (GMES services for Management of Operations, Situation Awareness and Intelligence for regional Crises).

Clearly, guidance is required for officials in Afghanistan to identify relevant information and application for specific needs of the country.

# 8. PROPOSED ROAD MAP FOR MODERNIZATION OF AMD AND WRD-MEW

ecognizing that cultural change in institutions takes time, the proposed Road Map represents the first step in a planned long-term engagement on hydromet modernization. The resulting project needs to lay a strong foundation that can be developed over time. This is especially true since in general, in various government ministries in Afghanistan, there is insufficient understanding of the role that AMD and WRD-MEW can play in many areas of the development of the country.<sup>43</sup> An iterative approach to integrating projects, including inter-ministry mentoring, will help raise the confidence levels of other sectors that MEW and AMD can take care of meteorological and hydrological data production, storage, management, and use. This may also help the government recognize that some water and agricultural management funding should, in proportion, be channeled to build the National Meteorological and Hydrological Services.

A modernization program for any NMHS should include the three interrelated groups of activities or components: (i) enhancement of service delivery system; (ii) institutional strengthening and capacity building; and (iii) modernization of observation, ICT, and forecasting infrastructure. These components are described in some detail in the case of AMD and WRD-MEW.

#### 8.1 Delivery of Services

AMD and WRD-MEW should evolve from data providers to demand- and user-driven, knowledge-based organizations that emphasize service provision across many socioeconomic sectors, while strengthening their capacity for technical and scientific activities.

Such institutional modernization generally requires decades, far beyond the normal life cycle of individual development projects. Time is required to allow proper capacity building for the staff of these organizations to take ownership of the investments in new equipment and technologies and how best to use this new knowledge.

Some of the challenges that exist in most countries relate to the gap between providers and users of hydrometeorological services leading to miscommunications and misunderstandings between the two sides. To close this gap, it is essential to create and deepen the understanding of who the users are, what they need, and how NMHSs can meet those needs. It is critical that the design and updating of monitoring networks be coordinated with the user community, so as to achieve an integrated network that supports users' requirements for services. Assessing demands and priorities with current and potential users is not easy. It is encouraging to note that some effort has been made in Afghanistan to identify the various users and their requirements for hydrometeorological information. In many countries, decision makers assume existing meteorological and hydrological records are sufficient to resolve most of the present problems. Under a changing climate, however, it is no longer possible to assume the future record will follow the historical record. An integrated national policy for meteorological and hydrological services is essential to deliver these services in a better and more user-targeted manner.

The objective under this component of the Road Map is to enhance the AMD and WRD-MEW service delivery systems by developing a national Strategy for Service Delivery (SSD); enhancing public weather and hydrological services; strengthening end-to-end early warning systems and services, including impact-based forecast and warning services; developing agriculture

and climate advisory services; and creating a National Framework for Climate Services. This provides for the implementation of a systematic upgrade of the weather, climate, and hydrological-related end-to-end services provided to all agencies, communities, and individuals. The WMO Strategy for Service Delivery and its Implementation Plan (the Strategy) provide in-depth and step-by-step guidance to enhance and develop service delivery. The Strategy describes a continuous cycle of four stages that define the framework for service delivery and identifies six elements that detail the activities required for high-quality service delivery (Figure 40).

Annex 2 shows the Service Delivery Progress Model as illustrated in the Strategy. It should be noted that this model is applicable to all types of services provided by NMHSs.

Such a shift to user-based products and service delivery requires a mechanism to facilitate communication and understanding between the meteorological and hydrological service providers and the user sectors. Establishing a hydrometeorological user group is a useful tool for this purpose. The user group needs

to develop and implement a strategy for service delivery with the engagement of service providers, stakeholders, and users. The strategy should outline user needs; priorities for needed products and services; design and generation of those products and services; dissemination of products and delivery of services; evaluation of the impact of the new products and services on the country; and improvement of products and services.<sup>45</sup> Since user needs change periodically, existing and potential new key users should be surveyed on a regular basis. It is widely accepted that it is no longer sufficient for NMHSs to employ good science and provide accurate forecasts; they also need to engage the public and more specialized users through educating and informing them in how to make the best use of scientific endeavors. It is essential that a user database be maintained and updated. The products and services required by the users should become part of WRD-MEW and AMD and its stakeholders' strategic planning.

The existing cooperation between AMD and WRD-MEW is an excellent starting point and may be used to identify the products and services that could be provided in a collaborative approach by both

44 WMO (2014).

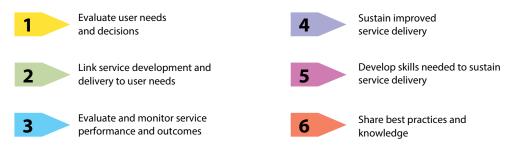
45 Ibid.

FIGURE 40 • Stages and Elements of Hydrometeorological Service Delivery

The four stages of a continuous, cyclic process for developing and delivering services are:



The six elements necessary for moving toward a more service-oriented culture are:



Source: WMO (2014).

organizations based on users' needs. A successful example of such an approach is the UK Met Office Flood Forecast Centre (FFC) at their Exeter Headquarters. In April 2009, the Environmental Agency and the UK Met Office established a joint operations center for flood warnings and related extreme weather events. This development was a response to serious flooding events in the country in 2007, which raised concerns over high-level coordination. Both organizations undertook to combine their expertise to find a better means of providing the most complete assessment of operational flood risk, from the developing weather conditions through to the actual flooding event itself. The combined expertise of the Environment Agency and the Met Office is used to forecast river, tidal, and coastal flooding, as well as extreme rainfall that may lead to surface flooding. The FFC provides the following services:

- Extreme rainfall alert services:
- National flood guidance statements; and
- Web service.

The FFC provides daily routine weather forecasts for the Environment Agency and a daily flood guidance statement for the main civil responders. When heavy rainfall is either forecast or occurring, the center also provides a range of precipitation forecasts for the Environment Agency and also extreme rainfall alerts to the civil contingency responders.

Photo 4. Flood Forecasting Center, Met Office, United Kingdom



Source: Haleh Kootval (2018).

Although there is no fixed optimum pattern to follow in the establishment of a national flood forecasting center, the following capacities must be available:

- Hydrological forecasters and modelers;
- Meteorological forecasters (in case of the meteorological and water management being separated, the meteorologists involved should have specific understanding of hydrological requirements);
- IT and operational technical communication;
- Communications with the media, public, and the government;
- Management and administration; and
- Research and development.

It is now recognized that the importance of flood forecasting and warning as a process in managing flood risk and impact requires a full-time and structured organizational approach. It is no longer something that can be added on as a temporary contingency operation within an organization fulfilling other primary roles, for example public works or municipalities.

A collaborative partnership between AMD and WRD-MEW, based on user requirements might result in the *hydrological partner (WRD-MEW)* providing services, including:<sup>46</sup>

- Water-related data and observations obtained from hydrological observing network;
- Water-related information such as a comprehensive assessment of national water resources, the statistics of flood events or maps of spatial/ temporal trends;
- A monitoring service designed to provide very specific data or information at a particular location for a particular user (e.g., to indicate when the remaining discharge, influenced by water extractions, falls below a specified minimum value);
- Knowledge and understanding of water-related phenomena and water resources;
- Advice on decision making, where information is developed into recommendations for response to certain conditions (e.g., an evolving drought); and

Setting up a model- and database-driven methodology to estimate water balances since reliable estimates of water balance are a service required by many users and should be developed through joint interdisciplinary efforts of experts in geoinformatics, hydrology, meteorology, and water management. This requires an exchange of information between sectors and capacity building of staff.

Similarly, the *meteorological partner (AMD)* might provide services, including:

- Weather-related data and observations from meteorological observing network that provides specific data at a particular location on agreed atmospheric elements based on established practices by WMO;
- Weather forecasts at various timescales (nowcasting, very short-, short-, medium-, and long-range based on available capacity) based on user needs and severe weather warnings; and
- Advice on the impact of the weather conditions (both severe and routine conditions) on different stakeholders and decision-making guidance for users.

## 8.1.1 STRENGTHENING PUBLIC WEATHER, CLIMATE, AND HYDROLOGICAL SERVICES

The public weather service (PWS) is the main channel used by NMHSs for liaising with the public, the media, and the sectors impacted by weather and climate. It is the principal interface between the technical provider of weather and related products and the users. It interprets and translates technical meteorological forecasts and other information into socially and economically relevant and understandable information and provides this information to the public at large and various sectors for decision making. In most countries all forecasts and warnings are disseminated from the NMHS via various channels including the media, the web, and increasingly the social media. This information includes both weather and hydrological forecasts. Under a PWS program, standard operating procedures should be developed and implemented by AMD and WRD-MEW in partnership with key stakeholders for producing and communicating fit-for-purpose services. This is especially important in the case of warnings to ensure that such information is consistent among

#### Photo 5. Modern Public Weather Service Delivery in Indonesia



Source: Haleh Kootval (2018).

partners and stakeholders, permitting clear decision making and timely action. Implementing PWS and hydrological services effectively at AMD and WRD-MEW would ensure that all users receive timely information on all timescales available. Implementing formal and regular feedback mechanisms should also be part of the successful delivery of public and hydrological services.

The wide dissemination of hydrometeorological data, forecasts, and warnings to all users is a key element of modern delivery of public and hydrological services. An essential tool is the AMD and WRD-MEW websites for access to important meteorological and hydrological information needed by the user community. The websites should be managed on an operational basis and kept up to date. Consideration should be given to developing color-coded information and pictograms, which are often the most effective way of communicating warnings.

# 8.1.2 DEVELOPING A COMPREHENSIVE NATIONAL DROUGHT MONITORING PROGRAM

More comprehensive agriculture and climate advisory services, including a drought monitoring program, need to be developed. This includes coordination of information and knowledge between meteorology and hydrology and establishes the drought magnitude

and impact information required by most users in Afghanistan. The drought monitoring program, while initiated by the meteorology and hydrology service providers (AMD and WRD-MEW), should also include MAIL and ANDMA. Their requirements are essential in defining drought forecasts and information linked with decision making.

## 8.1.3 DEVELOPMENT OF A NATIONAL FRAMEWORK FOR CLIMATE SERVICES

A National Framework for Climate Services (NFCS) is defined as a coordinating mechanism enabling the development and delivery of climate services required at national and local levels. There is need in each country for a NFCS, guided by the Global Framework for Climate Services (GFCS), involving practicalities and specifics for the actual delivery of services at the national level and for coordination with regional and global components of the GFCS. The most important aspect of the national framework is effective coordination at the national level to ensure the climate services are authoritative, credible, and dependable, and used to inform better decision making by the end-users. The NFCS would involve the key national institutions collecting and compiling climate observations and other climate-related datasets as well as institutions undertaking relevant research and providing tailored information, products, and expert advice. Most countries have created a national framework for climate services in support of the provision of essential climate information and services to most social and economic sectors. In Afghanistan, the major activity under such a framework would potentially include support to disaster risk management (DRM), agriculture, water management, energy, and public health.

# 8.2 Institutional Strengthening and Capacity Building

#### **8.2.1 INSTITUTIONAL STRENGTHENING**

In most developing countries strategic policies that ensure effective integration of water resources and disaster risk management are needed. Integration is especially critical in water stressed regions that are susceptible to drought and prolonged water shortages. Such integration is often lacking at the national policy level. Long-range water resources planning that is fully integrated with DRM is necessary. DRM in isolation from broader water resources concerns cannot be effective in actions for mitigating the loss of life and livelihoods. The risks of droughts, floods, and climate change, which pose threats to the security and well-being of citizens, require shorter lead-time DRM and longer range water resources planning and management.<sup>47</sup>

In the case of Afghanistan, it seems advisable that AMD and WRD-MEW focus operationally on working level links with ANDMA, MAIL, and MRRD and between themselves. In this case, there needs to be formal clarity on the roles and responsibilities of each institution. Critically, an agency must be formally mandated to lead the coordination of relevant activities and set agreed standards. This should be either AMD or WRD-MEW, depending on the national context and policies.

An ACAA-endorsed stakeholder working group on meteorology will encourage buy-in from the onset of development and can evolve over the medium term of at least five years into an owner's council. It will encourage ministries to present meteorological requirements to AMD and jointly agree on priorities while trusting AMD with the operational implementation of their own sector-specific meteorological projects that will, when coordinated together, build a central capability. Funding and ownership usually go hand in hand, however, as with any other National Meteorological Service, AMD's relevance to numerous sectors and resultant multi-sector funding should be managed carefully. This may be achieved by an arrangement whereby stakeholders through agreement within the owner's council, provide proportionate funding toward the operation of AMD.<sup>48</sup> Similarly, the establishment by MEW of a national hydrological services user group involving all stakeholders could facilitate the collection of hydrological requirements and agreement on priorities. An alternative could be a joint hydromet user group to include both meteorological and hydrological service providers as well as stakeholders and users, as proposed earlier in this Road Map.

The main objectives of NMHSs are: to provide information on weather, climate, and hydrological conditions

<sup>47</sup> World Bank Group (2018).

<sup>48</sup> Met Office (2012).

for safety in the air, on land, and at sea; to mitigate natural disasters; to provide services to weather-sensitive economic sectors; and to support national development.<sup>49</sup> A modern NMHS performs these functions by acquiring:

- Comprehensive, high-quality and robust observational networks;
- Efficient data collection and management and rapid information exchange;
- State-of-the-art ICT and computing facilities;
- Sophisticated data analytics schemes and powerful simulation and forecasting models;
- Improved understanding of meteorological and hydrological phenomena through ongoing scientific research;
- Expertise in delivering forecast and warning services based on impacts of hydrometeorological phenomena, in partnership with relevant government organizations;
- Effective tailoring of services to user needs;
- Effective dissemination systems using multiple channels to assure the widest dissemination of warnings, forecasts, and advisory information;
- Efficient public and private service delivery arrangements;
- Effective communication of the science and practice of meteorology and hydrology, including limitations, uncertainties, and applicability of the science and related technologies;
- Capacity building across the entire NMHS and for the users and stakeholders; and
- Improved methodologies and algorithms for use of meteorological, hydrological, and related information in decision making.

Modern NMHSs focus on understanding the user value chain to better understand users, the decisions they must make, and how information related to weather, climate, and hydrology is applied to minimize risk and to benefit the society as a whole (see Section 7.1, Value Chain). As a result of improved service delivery, users will gain confidence in the capability of the NMHS.

This will lead to improved relations and increased demand for services. In addition, better services to government agencies and departments will result in greater recognition of NMHSs as providers of vital services supporting the economy and society. This will enable the NMHS to build a more convincing case for investment to sustain and further improve the range and quality of services.

A powerful tool for modern NMHSs to maximize the return on investment by ensuring optimum use of resources is a Concept of Operations (CONOPS). The CONOPS provides a conceptual overview of the system and subsystems in an NMHS to achieve the capabilities listed above. The CONOPS is intended to support the evolution of a fully integrated, modernized, and functional NMHS, which provides the level of services required by its users and stakeholders. Figure 19 in this Road Map illustrates the system of systems of an NMHS supported by CONOPS.

At the moment, the AMD and WRD-MEW activities mainly focus on observation and data collection. As a result of the past conflicts and ongoing limitations elaborated elsewhere in this Road Map, these organizations have fallen behind even in collecting critical quality assured data, while producing forecasts, delivering services, and making the technological and scientific progress needed to use best practices and standards in delivering services to a set of users based on their diverse demands have not developed. The step from data collection to information production demands a strengthening of the rest of the system of systems in an integrated manner as shown in Figure 19 (i.e., modeling, forecasting, and service delivery systems supported by the ICT, QMS, capacity building, and technology infusion systems). The institutional strengthening component of the Road Map will aim to invest in the improvement of institutional arrangements at the AMD and MEW for enhancing their performance in line with international best practices.

#### **8.2.2 CAPACITY BUILDING**

Building capacity to improve the sustainability of the modernization of WRD-MEW and AMD is indispensable and a foundation block for other systems and functions as shown in Figure 19 of this Road Map. For a strong and effective WRD-MEW and AMD, continuous access to new skills for all staff through

<sup>49</sup> WMO, World Bank/GFDRR and USAID (2015).

provision of short- and long-term training courses at home and abroad and on-the-job training is essential. A major challenge for WRD-MEW, AMD is to create a strong professional meteorological and hydrological workforce for the benefit of their main stakeholders and other users. A steady supply of meteorologists, hydrologists, and related specialists at the B.Sc., M.Sc., and higher educational level with the abilities to perform at the required skill levels is required. In this regard, strengthening the hydromet programs at Kabul University and Kabul Polytechnic University, which are the main sources for human resources at AMD and WRD-MEW at present and probably in the foreseeable future is critical.

Educating stakeholders/end-users in the application of hydrometeorological products for decision making is equally essential. The end-users' inability to understand and interpret weather and climate products for decision making in economic sectors is a limiting factor, and user education should be implemented to overcome this gap. Educating the public to better understand warnings, probability forecasts, preparation, and awareness is very important in the last mile delivery and use of information, especially for flooding, which is a major hydrometeorological threat in Afghanistan. User education should include workshops, open days to encourage visits by the public, school visits, the distribution of flyers, publications, and public service videos, and posting educational materials on the relevant organizations' websites and the public domain.

#### 8.3 Modernization of Observation Infrastructure, Data Management Systems, and Forecasting

This component aims to upgrade and expand the meteorological, agrometeorological, and hydrological observations networks and ensure that these networks are well functioning and are interoperable; modernize data management, communications, and ICT systems; improve weather and hydrological forecasting processes and numerical prediction systems; and refurbish offices and facilities. It should be noted that while the following sections provide a description of the ideal cases for different systems, the particular situation of

Afghanistan should be carefully considered to derive the optimum benefit from what is actually possible in the country. In addition, modernization of each system should be broken down to manageable packages for phased implementation.

## 8.3.1 METEOROLOGICAL OBSERVATION INFRASTRUCTURE

The increasing risks of floods and droughts because of climate change will require better forecasts and response. While it is understood that very large expenditure on a Doppler radar network or considerable numbers of automatic weather stations (AWSs) is not possible in the current situation due to budgetary and security constraints, modernization should focus on rehabilitation of the existing synoptic network and eventual establishment of an upper air observing station; it also will introduce a certain degree of automation of observations to improve nowcasting and very short-range forecasts. Having said that, it is necessary to point out that a ground-based observation network only provides moderate value for money from a weather and climate perspective. Access to satellite technology can now provide a far better analysis of snowpack and water resource relevant for many sectors, except for the aviation that necessitates comprehensive ground-based observation systems at large airports. A ground-based observational network can become high value when assimilated into a common information layer through NWP that then offers a richer, more useable, sector specific output for forecasters, or when used as ground truth to calibrate radar data. Therefore, single (or even multiple) ground observation from an area of interest does not represent the full picture for, say, water management, without being used as part of a common information layer. Hence, all meteorological ground observations gathered within individual sector projects would be made far more effective for Afghanistan as a whole through a coordinating meteorological authority.<sup>50</sup> Therefore, a careful assessment of the future needs for data may result in the consideration of a reorganization of the network, which should consider the requirements of the users and constraints due to security issues. A revision of operational procedures should be undertaken to consider the different needs for data at different

<sup>50</sup> Met Office (2012).

locations. Regular preventative maintenance procedures to be carried out by trained personnel should be established once the existing equipment has been rehabilitated or replaced.

### 8.3.2 HYDROLOGICAL OBSERVATION INFRASTRUCTURE

While the number of gauging stations is still limited, WRD-MEW is in the position to start developing basic products and services using data from the existing gauges. In order to do so, more real-time hydrological data are needed for water management activities and forecasting of floods and droughts. The extent and speed of network expansion should be proportional to WRD-MEW capacity in operating and maintaining stations, which can be assessed through operational status of existing automatic stations. The real-time information is critical for the fast-responding watersheds (with areas less than 200 square kilometers) and for flash flood forecasting. The hydrometric network equipment needs to be upgraded to include floatoperated shaft encoders, data loggers, and sustainable date transmission mechanisms to ensure that the early warning systems can function properly. A revision of the operating procedures is necessary to consider the needs at different locations. The need for operational data at the existing stream gauge sites and for data loggers should be assessed.

Modernization of the hydrological observing network will allow the rehabilitation and technical re-equipping of the hydrological and sediment network, including the field communication network, and the provision of special equipment for hydrological measurements (e.g., Acoustic Doppler Current Profilers (ADPC), boats, current meters, laboratory equipment, and stream gauges equipped with data transmission). Regular preventative and operational maintenance programs for all equipment need to be in place after modernizing the network.

Strengthening the status of data logging and transmission will allow the provision of reliable end-to-end data communication, the delivery of forecast and warning services to users and the implementation of operational deterministic flood models. WMO's recommended guidelines on establishing operating and maintenance (O&M) programs of NMHSs should be taken into consideration. In a modernized hydrological

observing system all new stream gauge installations should also include recording rain gauges in the contributing watersheds. Real-time access to these rainfall data should be established and telemetry added to ensure that the data are automatic and operational at all times to trigger flash flood warnings.

## 8.3.3 DATA MANAGEMENT, COMMUNICATION, AND ICT SYSTEM

A readily accessible, historical, digital database of hydrological and meteorological parameters is urgently needed to develop a range of warning and forecast services related to extreme weather and flood events that impact many sectors of Afghanistan's economy. The modernization and expansion of the AMD and WRD-MEW observation network and improvement in forecasting and service delivery will require significant improvements in ICT capacity. Communications equipment and computers, harmonized database management systems for weather, climate, and hydrological data, including servers, software, web access, and social media, and AMD remote sensing and GIS, including the satellite downlink system, will be needed to establish a modern software/hardware environment. Such an environment will provide efficient and timely collection of data from the observational network and will speed up reception and processing of information products from leading international meteorological centers enabling higher resolution products and more information to be available to AMD forecasters.

#### **8.3.4 METEOROLOGICAL FORECASTING**

Numerical Weather Prediction (NWP) coupled to an extensive in-situ and remote-sensing observational network (satellite, radar, upper air, and ground) underpins the information layer of an NMHS and foundation of modern forecasting. It is a cost and resource intensive business because at its fully developed mode, it requires multimillion-dollar super-computer infrastructure (with associated research and technical support). It is arguable whether Afghanistan would need to develop such a high degree of capability in the foreseeable future as many developed NMHSs are opening up their information provision to assist less developed countries. In addition, different model outputs from various global and regional centers are accessible to

nearly all countries. It is vital that the best possible training be provided in developing countries to extract optimum benefit from all the available and accessible tools as part of their modernization strategies.

Current forecasting at the AMD is based on output from METCAP+, a visualization tool designed to be a complete working environment for the operational forecaster. The results of blending the in-situ, remotesensing and model data are to produce three-day forecasts for a few cities in Afghanistan. No objective verification of forecasts is performed, although some verification of forecast precipitation and temperature is performed against observations for 15 cities. No nowcasts, and medium- or long-range forecasts are produced. As part of the longer term modernization plans for AMD, it is necessary to establish a comprehensive process for operational weather forecasting as is practiced in a well-functioning developing national forecast center. Such a modernization process will allow access to NWP digital data and products (short-, medium-, extended- and long-range forecasts) from a global center (e.g., ECMWF) and move from deterministic to ensemble prediction systems (EPS) for production of probabilistic forecasts; the required software for data handling (license); NWP dynamic downscaling (including data assimilation), production of regional and site-specific forecasts and uninterrupted broadband Internet. While access to the ECMWF Global Model digital data (9 km resolution) will represent a great step forward for AMD, it should be noted that the required license costs €42,000 (approx. US\$51,400) per year. Other tools for the modernization of forecasting will include forecaster workstation software products, implementation of real-time forecast process monitoring and verification, NWP post-processing, nowcasting and impact-based forecasting techniques. Training is required both in the use and interpretation of these products and tools, as well as in the overall forecasting process supported by standard operating procedures (SOP).

In addition to the short-range forecasts, there is a need to develop (monthly and seasonal) long-range forecasts (LRF). The AMD should be able to access LRFs, for example on the ECMWF website, and on the WMO Lead Center for Long-Range Forecast Multi-Model Ensemble (at <a href="https://www.wmolc.org/">https://www.wmolc.org/</a>) which provides access to LRFs from 12 Global Producing Centers. The AMD should eventually develop expertise also in Regional

Climate Downscaling (RCD) techniques, which will allow it to provide high resolution climate information on a more regional and national scale and with much greater detail and more accurate representation of localized extreme events.

## 8.3.5 HYDROLOGICAL FORECASTING AND HYDROLOGICAL DECISION SUPPORT SYSTEM

Flood forecasting and warning as a focused activity in the hydrometeorological sector is a relatively recent development. This may be an evidence of the growing seriousness of flood impacts, both as a result of greater financial investment and increased population. Flood forecasting requires an understanding of both meteorological and hydrological behavior for the particular conditions of the country in question. While the ultimate responsibility lies with the appropriate government agencies at a national level, the information needs to be made available at more localized levels, such as a river basin or a center of population. To form an effective real-time forecasting system, the basic structures need to be linked together in an organized manner. The main components of a modern and well-functioning national flood forecasting and warning system include:51

- Establishment of a network of automatic or manual hydrometric stations linked to a central control by some form of telemetry to collect real-time data for the prediction of flood severity;
- Provision of rainfall forecasts (quantity and timing) for which NWP models are necessary;
- Flood forecasting model software linked to the observing network and operating in real time;
- Preparation of forecast information and warning messages, including expected impact;
- Dissemination and communication of such messages including what action should be taken;
- Interpretation of the forecast and flood observations to determine impacts on communities and infrastructure;
- Response to the warnings by the agencies and communities involved; and
- Review of the warning system and improvement as necessary after the flood events.

<sup>51</sup> WMO (2011).

Many rivers normally pass over flood-affected areas and therefore river management will contribute to managing the flood risk. A Decision Support System (DSS) which integrates all the key basins and provides the basin scale rainfall forecasts, and hydrological forecast at selected locations, will be useful for various purposes including flood forecasting, irrigation management, and reservoir operations. Inflow forecasting with enough lead time enables the engineers, operators, and decision makers to manage the reservoir operations in an effective manner and ensure minimum impact resulting from extreme flows downstream of the reservoir and save water for drier times of the year. Such forecasting will require advanced technology such as digital elevation modeling developed using Light Detection and Ranging (LiDAR) and the effective use of available tools such as GIS. The solutions used in developing DSS should accommodate water quality monitoring especially during low flows to ensure public health. In addition, the set of solutions would require reservoir operation to minimize flood damages and also to keep the river levels within an acceptable level.

The generic steps to develop such DSS are:

- Selecting priority river basins based on recent observations of flood damages;
- Monitoring of water quality and river flow while strengthening the monitoring network and water quality testing facilities;
- Developing digital elevation models (DEM) for the priority basins using LiDAR/Drone/technology and GIS;
- Identifying vulnerable areas and properties including houses using GIS/GPS technology;
- Preparing and issuing timely rainfall forecasts from the NMHS; and
- Establishing and operating in collaboration with the DRM and NMHS/NHS a flood warning system to inform down to the household level. DRM and NMHS/NHS (through their public weather channels) will ensure timely dissemination of the information to the public.

Facilities required for such DSS includes modernizing the operation center/control room in the NMHS/NHS with necessary equipment, obtaining the facilities to measure water quality at the NHS, installing water quality monitoring equipment coupled to current river flow measuring stations on a priority basis, training and capacity building of the staff for the above tasks, and improving the communication system for effective sharing of data.

Introduction of hydrological forecasting in Afghanistan is crucial to respond to requirements from many users. WRD-MEW needs to introduce capacities in hydrological modeling as a precondition of developing water management strategies; establishing flood and drought risk management; and extending water management systems and optimizing their operation. It will be necessary to evaluate hydrological simulation models for usability in the Afghanistan context and to select and acquire adequate models. The existing statistical tools for forecasts which may be employed in Afghanistan will continue to be in use in the near future, but these tools have weaknesses. Deterministic snow models can be used as an alternative to statistical models with the help of high-resolution satellite data (e.g., snow cover, snow depth and water equivalent in snow). By introducing new hydrological models and software packages for short- and long-term flow forecasting (which have been tested in other mountainous countries) and by enhancing technical capacities for modeling, a higher level of quality of forecasts can be ensured. Other simulation models for water resources systems should be tested for setting up water balances and planning for water resources allocations, river basin water management, and prognoses of future conditions. An important task will be evaluating the effects of climate change in rainfall and streamflow by deterministic models driven with plausible climate change scenarios. Selection of a modeling system should include the availability of training, documentation, technical support, and calibration.

Deterministic real-time hydrological models for the flood-prone river basins can produce a flood hydrograph that provides users with much more information than the statistical relationships. In addition, with the increasing accuracy and reliability of meteorological models and quantitative precipitation forecasts (QPF), a 24-hour, seven-days-a-week flood watch alerting advisory could be added. A Doppler radar would be essential to specify the location of storm cells, to estimate the spatial differences in rainfall intensities, and to provide input data for flash flood alert systems. Flood early warning, to be effective, should provide adequate

lead time for institutions and communities at risk to undertake preparatory and mitigating actions. Currently, flood warning capacity in Afghanistan is limited and inadequate for preserving livelihoods, or for making early decisions for flood preparedness and mitigation.

A DSS in Afghanistan will be based on a probabilistic flood forecasting system that couples an atmospheric model capable of providing probabilistic forecasts (very short to long timescales, e.g., ECMWF) to provide high resolution rainfall forecasts (AMD), hydrological/ hydraulic models (MEW), data on vulnerability of people and assets (ANDMA or other government ministries), telemetry observation system networks (MEW, AMD), and a joint mechanism for production and dissemination of flood forecast and bulletins (MEW, AMD and ANDMA). Capacity building in all the partner organizations to develop, install, and run this system is key in the success of the system. Capacity to access the full suite of ECMWF data is required. Sufficient Internet bandwidth, a shared server to store these data, and sufficient computing resources to run the hydrological/hydraulic modeling system as an ensemble is necessary. With the inclusion of the Flash Flood Guidance System (FFGS) and the Global Flood

Awareness System (GloFAS) of ECMWF, the capabilities of the national ensemble flood forecasting will be extended to create a comprehensive ensemble flood forecasting for Afghanistan.

In summary, the modernization of hydrological forecasting should provide new hydrological tools and information as follows:

- Seasonal forecasts, based on remote sensing data and snow modeling, including technical facilities such as servers, software licenses, training, quality management, dissemination of products;
- River and flash flood warning and alert systems, including technical facilities such as new sensors (e.g., water level recording based on radar precipitation stations with data automatic transfer), weather radar data, data transmission systems, visualization interfaces with servers and hydrological models, software licenses, training, quality management, and dissemination of results); and
- Operational water balances for the main river basins, including data from the main water users and water management facilities.



he steps outlined in this Road Map to modernize the AMD and WRD-MEW are based on extensive discussions with the AMD, WRD-MEW, and their key stakeholders. These discussions reveal gaps between the requirements of the user community and the capabilities of these organizations to respond to those needs. These steps are meant to guide the transformation of the AMD and MEW to a fit-for-purpose organization whose standards of provision of products and services and the delivery of those services will be raised, to the extent possible within the context of Afghanistan, to respond to user requirements. Clearly, AMD and WRD-MEW strive to provide products of quality, diversity, and coverage to users and the Afghan population. However, in doing so, they face many challenges in: (i) securing adequate and sustained funding while delivering high quality and useful products and services; (ii) having sufficiently trained technical staff; (iii) having access to appropriate technical assistance and guidance; and (iv) ensuring that their capacity could keep pace with and meet the ever-growing demand for their services.

AMD and WRD-MEW are in urgent need of clearly demonstrating to the government funding authorities the importance of the underpinning observation and data processing infrastructure, and access to modern forecasting tools and technologies which are essential for providing services and advisory guidance to the Afghan population. Furthermore, AMD and WRD-MEW should in a more rigorous and better understood fashion argue the case for the social and economic benefits of the services they provide.

To compete for and optimally use scarce public resources, AMD and WRD-MEW are increasingly required to justify their continuing operation and the investment of public funds to support their basic infrastructure and suite of services and to demonstrate how their products and services are benefiting the country in the face of natural disasters (e.g., droughts

and floods) and economic difficulties. To demonstrate the benefits to users, however, AMD and WRD-MEW must first be able to provide fit-for-purpose services to the satisfaction of those users, which they cannot do unless there is a substantial upgrading of their infrastructure and services. This is a cycle whereby the gap in available resources and ability to serve their mandates keeps widening for AMD and WRD-MEW.

A major guidance of this Road Map and the scenarios it presents is for AMD and WRD-MEW to have a more systematic basis to set strategic and forward-looking priorities that are based on available (and potential future) funding to improve their service delivery. Future challenges may include the impacts of climate change with resulting increases in floods and droughts, as well as the emergence of new technologies and economic evolution in the country.

The consultations with stakeholders have clearly indicated requirements for more accurate, timely, location-specific, well-articulated, and useable information. This has been the basis of the different scenarios proposed in this Road Map. Certain steps can be taken quickly and with considerably limited investments and effort to enhance the utility of weather-, climate-, and hydrology-related information for users. Examples include further training of AMD and WRD-MEW technical staff to access, understand, and use readily available products and guidance from various centers for improved forecast and warning services; and modifying the formats of products, using simpler language and avoiding jargon or changing the time of the product dissemination based on feedback from user surveys. Other changes may require a series of actions over medium or long timescales and require more substantial investments. One example is introducing capacities for hydrological modeling.

As described in Section 7 of this Road Map, the modernization of AMD and WRD-MEW is being guided by three main components: (i) enhancement of service

delivery; (ii) institutional strengthening and capacity building; and (iii) modernization of observation infrastructure, data management systems, and forecasting.

The development of a Concept of Operations (CONOPS) will be essential to guide and support the transformation of the AMD and WRD-MEW. The CONOPS is based on the principle of a system of systems (Figure 19) and proposes various alternatives, depending on the level of financial and human resources and other constraints, for the transformation of each individual system. Based on their stated requirements, the users of AMD and WRD-MEW services should be provided with the best possible products and services, and to achieve that objective, it is necessary to launch a full modernization program. This will form Scenario 1 in the Road Map and aims to bring AMD and WRD-MEW up to the level of well-functioning developing countries' capabilities for providing data, forecasts, and warning services to meet the needs of a spectrum of users. The alternatives however, should be considered for each system if there are not sufficient resources to provide this full modernization. It will be necessary to prioritize the most important changes in the systems to go forward and to consider where the program should be scaled back in favor of those priorities. The emerging solution may be to trim down from the full modernization to a relatively modest improvement in services in consultation with users and matched with a corresponding reduction in their level of expectation. This is Scenario 2 in the Road Map: an intermediate level of investment to achieve a modest improvement in capabilities to provide weather, climate, and hydrological services to meet the needs of the most important users such as disaster management, agriculture, aviation, and water resources management. Finally, if there are not enough resources to do a moderate modernization, then it will be necessary to choose an alternative which will give a minimum basic improvement through technical assistance. This is Scenario 3 in the Road Map and represents a set of low-cost, high-priority activities options. It focuses on improving basic public services based on strengthening the AMD and WRD-MEW capacity and introducing basic affordable new technologies. In this way the CONOPS will guide the process through considering a whole range of alternatives and finally choosing the one which is affordable and yet can provide the best possible services to users. It should be noted that these scenarios are not exclusive of each other, but

are interdependent and if conducted in phases, they build on each other to contribute to the overall goal of the modernization progressing from Scenario 3 to Scenario 1. That is, Scenario 2 assumes the accomplishment of objectives in Scenario 3 and builds on them. Similarly, Scenario 1 assumes the achievement of goals in Scenarios 2 and 3 and builds on those. On the other hand, if resources are made available to undertake the modernization as a whole independent package under Scenario 1, then this will comprise the entire activities as described under Scenarios 2 and 3. Similarly, a complete modernization package under Scenario 2 will comprise also activities contained in Scenario 3.

Based on the World Bank's experiences of the NMHS modernization in other countries, and considering the special circumstances of Afghanistan, a strategic approach to the modernization will be the use of International Advisors who will work alongside the Afghan employees of AMD and MEW to provide ongoing advice, guidance, and assistance in the implementation of the different scenarios to ensure that the required capacity and expertise is built in different areas of these organizations. The three scenarios of modernization of AMD are presented below.

# 9.1 Scenario 1: Advanced Modernization

This scenario presents the investment needed to bring AMD and WRD-MEW up to the level of well-functioning developing countries' capabilities for providing data, forecasts, and warning services to meet user needs (focused on improving hydromet and climate services). This scenario covers the three components of modernization. Most of the effort under this scenario is expended to fully utilize all the systems that are in place and hence the increase in services delivery and quality management systems. It is expected that the implementation of this scenario will require at least seven years.

## 9.1.1 ENHANCEMENT OF THE AMD AND MEW SERVICE DELIVERY PROCESS

A first step for enhancement of service delivery is to ensure that users of meteorological and hydrological information and services are included in product

planning and design from the outset and that the derived information and services respond to user needs. This process will be guided through developing and implementing a national Strategy for Service Delivery (SSD) based on the WMO Strategy for Service Delivery and its Implementation Plan. The WMO Strategy explains the importance of service delivery and defines the various stages and elements for a continued process for developing and delivering services with the view to creating a service-oriented culture in NMHSs. The Implementation Plan guides the NMHSs through a number of steps in assessing and improving their current service delivery in line with their strategic objectives. An initial step in the development of a national SSD for AMD and WRD-MEW would be to assess their current level of service delivery using the Service Delivery Progress Model of the WMO Strategy document (Annex 2). The next step would be close consultation with AMD's and WRD-MEW's key stakeholders (DRM, agriculture, water resource management, transport) to gather more specific requirements, in addition to the general information already available. This could be done through the establishment of a hydrometeorological user group to ensure interaction between providers and users of services, to provide direction for building the AMD and WRD-MEW capacity, and to help resolve challenges. An action plan with well-defined milestones would then be created for responding to the unfulfilled user requirements. The user group should be supported through:

- Establishing a coordination platform and communication channels between the service providers and users to support modernization, effectiveness, and sustainability of the services;
- Supporting users to identify their respective data, product, and service needs;
- Proposing improvements of exiting or development of new products and services to meet needs;
- Developing the capacity of users of products and services to maximize the benefits of data, products, and services; and
- Supporting awareness and outreach programs targeted at decision makers and sector users to highlight the benefits of the services.

Enhancement of the AMD and WRD-MEW service delivery process will focus on the improvement of public weather, climate, hydrological, and agrometeorological services. It will include: development and implementation of a national Strategy for Service Delivery (SSD) that draws on guidance from the WMO Strategy for Service Delivery and its Implementation Plan; development of new and improvement of an existing set of basic and specialized user-tailored products, including evaluation of forecast utility and user satisfaction; development and operationalization of Common Alerting Protocol (CAP) capability at AMD, WRD-MEW, and ANDMA to standardize the production and dissemination of warnings; improvement of dissemination mechanisms to communities; pilot testing and operationalization of impact-based forecast and warning services in selected vulnerable districts/cities; strengthening end-to-end EWS (including the last mile), including a regular post-event review process; development of an Agriculture and Climate Advisory Service (ACAS) portal, including provision of hardware and software; further development of National Framework for Climate Services; and development of a digital library of climate-relevant information. In addition, based on an evaluation of AMD opportunities to initiate publicprivate engagement, strategies will be developed to introduce new sustainable business models such as fee-based service provision.

The estimated budget under this scenario will cover the cost of the new equipment, tools, vehicles, instrumentation, software, and facilities. As in the intermediate modernization option, the O&M budget under this scenario should be used for a proper life-cycle management of observation infrastructure and facilities. This includes the supply of spare parts, consumables, and fuel; covering the increased communication, power, and other operating costs; and quality control and quality assurance procedures. Considering that AMD and WRD-MEW operations under this scenario will be based on the broad use of more sophisticated instruments (e.g., Doppler radar), modern technologies, and research, the AMD and WRD-MEW workforce should be further strengthened by hiring more qualified staff and continued technical training.

## 9.1.2 INSTITUTIONAL STRENGTHENING AND CAPACITY BUILDING

Under this scenario it is crucial to have the key national, provincial, and local government agencies to work in close cooperation if forecasting and warning services are to be fully effective. The interdepartmental relations

also need to be strengthened through regular contacts and communication channels. Roles and responsibilities of each agency must be sufficiently well defined to avoid ambiguities, especially during severe weatherrelated events. A QMS system will be established across the entire institutional and operational systems of AMD and WRD-MEW to develop and implement management of the organization's delivery of products and services. There is a need to establish formal communication mechanisms involving all stakeholders. Establishment of Memoranda of Understanding (MoUs) among service providers and key stakeholders will help pave the way for such negotiations and agreements. Standard Operating Procedures (SOPs) will enable the AMD and WRD-MEW to codify how alerts, warnings, and other operational products are issued. They also enable stakeholders to define their responses to the various levels of alerts and warnings improving the response to meteorological and hydrological hazards. SOPs should be constructed to align with WMO guidelines and global good practices.

Institutional Strengthening and Capacity Building will aim to improve the performance of AMD and MEW in line with international best practices through: establishment of a new concept of operations (CONOPS) aligned with this scenario; improvement of a legal and regulatory framework for AMD and MEW operations; improvement of the AMD and WRD-MEW internal management system, including human resources planning and management as well as strengthening and completion of the quality management system; evaluation of AMD and WRD-MEW opportunities to develop a new business strategy for more sustainable operations; development of technical capacity and education through a training plan for AMD and WRD-MEW to build/enhance the required skills to cope with the innovation, modernization, and sustainability of the enhanced systems (e.g., on-the-job training, training at other institutions, twinning with developed NMHSs, fellowships, higher degree courses); enhancing capacity of national educational institutions to provide rigorous hydromet education and training, stakeholders training; public education and outreach; further development of AMD and WRD-MEW websites, publication of bulletins and annual reports, work with schools; and cooperation with universities and research institutes.

One example of institutional strengthening through the regulatory framework would be establishing a mandate for providing hydrological planning tools. The operation of the hydrological network and the description of the current hydrological conditions and short or longer term forecasts are the main MEW activities. To transform the hydrological data into information, new hydrological planning tools are needed. For this purpose, MEW responsibilities for countrywide assessments of hydrological conditions in the form of water balances, hydrological data for flood risk management, drought forecasts and warnings, and other derived information have to be specified as a priority. Close cooperation will be needed between AMD and MEW to achieve this goal.

# 9.1.3 MODERNIZATION OF OBSERVATION INFRASTRUCTURE, DATA MANAGEMENT SYSTEMS, AND FORECASTING

Modernization of the Observation Infrastructure, Data Management Systems and Forecasting is a substantial undertaking. For the observation infrastructure it may include: expanding and upgrading surface meteorological network as required (e.g., AWSs, climate reference network, lightning detection system, and snow measurements) and supporting equipment; meteorological equipment to improve air transportation safety at international airports; installation of one meteorological radar and infrastructure support; reactivation of the existing but nonfunctioning upper air station rehabilitating and technical equipping of the hydrological and sediment network; special equipment for hydrological measurements (e.g., Acoustic Doppler Current Profilers (ADCP), boats, current meters, laboratory equipment, and stream gauges equipped with data transmission); establishment of an AMD and MEW calibration facility; modernization of agrometeorological network; and vehicles and tools to support AMD and MEW field operations and maintenance. For a modernized data processing system, the following may be included: communication and computer equipment for acquisition, storage, archiving, processing, and visualization for weather, climate, and hydrological data (servers and workstations); data management systems for weather, climate, and hydrological data (servers, software, web access, and social media) to form common databases/platforms. Meteorological

and hydrological modernization including the required training and capacity building may include use by AMD and WRD-MEW of internationally available products where possible (to achieve economic efficiency) such as satellite products, numerical weather prediction (NWP)/ensemble prediction systems (NWP/EPS) data, and products and required software for data handling (i.e., license); flood forecasts from the Global Flood Awareness System (GloFAS) operated by the ECMWF; uninterrupted broadband internet; equipment for weather forecasting, including forecaster workstation software products and implementation of real-time forecast process monitoring, quality control of observations; introducing nowcasting using radar data; seasonal forecasts based on remote sensing data and snow modeling, including servers, licenses for software, training, quality management,

and dissemination of products; flash flood warning and alert systems, including technical facilities for collecting data from new sensors; operational water balances for the main river basins; and refurbishment of AMD and MEW facilities and offices. It should be noted that this list is neither exhaustive nor mandatory and is meant mostly to provide food for thought and reflection on what may be needed in Afghanistan for modernizing infrastructure and technologies along a pathway with the ultimate goal of improving hydromet service provision to the Afghan population.

The capabilities of the system following interventions in Scenario 1 are shown in Figure 41 and Figure 42, respectively. These are indicated as percentages in Table 11 and Table 12 relative to full capacity (100 percent) of an advanced NMHS.

Objective and impact Actions, service monitoring, and forecasting and warning systems feedback systems Monitoring and observing systems Modeling systems Service delivery systems Severe hazard Global NWP systems forecasting systems Service systems for services system public G2G disaster Regional NWP systems Nowcasting system National data systems Service systems for national and provincial service system Limited area model Surface obs systems Very short-range forecasting system governments G2G agriculture Upper air systems Nowcasting model Short-range system forecasting system G2G water and Service systems for energy managem services system Radar system businesses Hydro modeling Medium-range forecasting system Data management and archiving systems G2G and G2B aviati services system Long-range forecasting system ITC systems External data system: Data comms G2G and G2B climate services system Technology infusion systems Computing hardware and software systems External research and Quality management systems development systems Communication Internal research and Institutional management systems development systems Public-private systems cooperative services Operational management Cloud-computing Transition research to to key businesses Capacity building Fnd-user training and Met/hydro institutional education and training Stakeholder institutions

FIGURE 41 • Scenario 1 Capabilities of AMD System of Systems

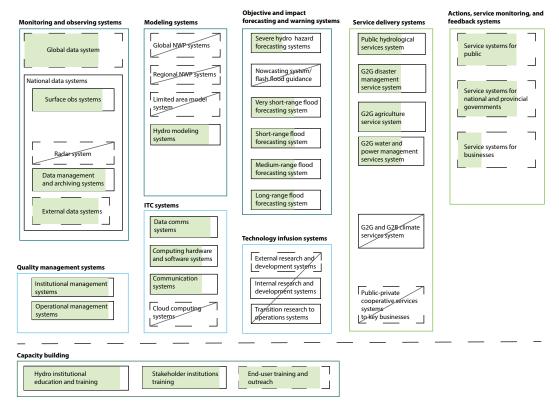
Source: David Rogers (2018).

Note: White: lack of capability in a particular system, **Green**: existing capability in a particular system, **Gray Line**: where no capability and no activity exist in the system.

TABLE 11 • Scenario 1 Approximate Capabilities for Each AMD System of Systems (%)

Monitoring and Observing Systems	Modeling Systems	Objective and Impact Forecasting and Warning Systems	Service Delivery Systems	Quality Management Systems	ICT Systems	Capacity Building	Actions, Service Monitoring, and Feedback
Global data 75%	Global NWP 90%	Severe hazard forecasting 60%	Public weather services 80%	Institutional management 99%	Data communication 95%	Met/hydro institutional education and training	Service systems for public 75%
Surface obs. 90%	Regional NWP 90%	Nowcasting system 20%	Disaster management services 80%	Operational management 99%	Computing hardware and software 80%	Stakeholder institutions 90%	Service systems for national and provincial governments 75%
Upper air system 20%	Nowcasting model system	Very short-range forecasting 80%	Agriculture service 80%		Communications 90%	End-user training and outreach 90%	Service systems for businesses 30%
Radar system 15%	Hydro modeling 70%	Short-range forecasting 80%	Water and power management service				
Data management and archiving		Medium-range forecasting 70%	Aviation services 75%				
External data 90%		Long-range forecasting 70%	Climate services				

FIGURE 42 • Scenario 1 Capabilities of MEW System of Systems



Source: David Rogers (2018).

Note: White: lack of capability in a particular system, **Green:** existing capability in a particular system, **Gray Line:** where no capability and no activity exist in the system.

TABLE 12 • Scenario 1 Approximate Capabilities for Each WRD-MEW System of Systems (%)

Monitoring and Observing Systems	Modeling Systems	Objective and Impact Forecasting and Warning Systems	Service Delivery Systems	Quality Management Systems	ICT Systems	Capacity Building	Actions, Service Monitoring, and Feedback
Global data system		Severe hazard forecasting	Public hydrologic services	Institutional management	Data communication 95%	Met/hydro institutional education and	Service systems for public
70%		50% (avalanches, mudslides, droughts)	70%	99%		training 90%	75%
Surface obs.			Disaster management	Operational management	Computing hardware and software	Stakeholder institutions	Service systems for national
90%			services 70%	99%	80%	90%	and provincial governments
							75%
		Very short-range forecasting	Agriculture service		Communications	End-user training and outreach	Service systems for businesses
		70%	70%		90%	90%	30%
	Hydro modeling	Short-range forecasting	Water and power				
	80%	70%	management service				
			70%				
Data management and archiving		Medium-range forecasting					
95%		70%					
External data		Long-range forecasting					
90%		70%					

## 9.2 Scenario 2: Intermediate Modernization

This is the intermediate investment scenario between Scenarios 1 and 3. This scenario aims to achieve a modest improvement in capabilities to provide weather, climate, and hydrological services to meet the needs of at least three most important users such as disaster management, agriculture, and water resources management. This scenario builds on the achievements of Scenario 3 and assumes that the activities needed to achieve critical minimal capabilities to provide weather, climate, and hydrological services have

been accomplished. If on the other hand this scenario represents a combination of technical assistance and a modest scale of modernization, then all activities under Scenario 3 have to be included under this scenario. These include development/enhancement of WRD-MEW and AMD's capacity in the use and interpretation of available and accessible tools and technologies; developing a national Strategy for Service Delivery (SSD); establishing a hydrometeorological user group; developing a CONOPS for Scenario 2; enhancing service provision to key government stakeholders; training; accessing and full usage of NWP data and products from other centers to improve short-range weather forecasting and introduction to impact-based forecasting; enhanced use of remote sensing

Actions, service monitoring, and forecasting and warning systems feedback systems Monitoring and observing systems Modeling systems Service delivery systems Severe hazard Public weather Global NWP systems forecasting systems services system Service systems for Global data system G2G disaster Regional NWP systems Nowcasting system National data systems service system Service systems for Limited area model Surface obs systems national and provincial Very short-range forecasting system G2G agriculture Upper air systems Nowcasting model Short-range forecasting system G2G water and Service systems for energy managemer Radar system businesses services system Hydro modeling Medium-range systems forecasting system Data managemen G2G and G2B aviatio and archiving systems Long-range forecasting system External data systems G2G and G2B climate services system Data comms Technology infusion systems Computing hardware and software systems External research and Quality management systems development systems Communication Institutional management Internal research and Public-private cooperative services systems development systems Operational management Cloud-computing Transition research to to key businesses operations syster Capacity building End-user training and Met/hvdro institutional Stakeholder institutions

FIGURE 43 • Capabilities of AMD System of Systems

Source: David Rogers (2018)

Note: White: lack of capability in a particular system, **Green:** existing capability in a particular system, **Gray Line:** where no capability and no activity exist in the system.

products for hydrological services; enhancing longrange forecasting and hydrological forecasting; and procuring computing and communication equipment as required.

In addition to the specific activities listed under Scenario 3, under this scenario the following may be undertaken:

- Rehabilitation of high priority meteorological observation stations and addition of stations in strategic areas within the available resources;
- Optimization of the hydrological network in line with major requirements of water management and installation of new automated water level recorders as required, within the available resources;
- Replacement of water level recording systems at selected gauges and implementation of data transmissions;

- 4. Modernization of AMD and WRD-MEW data management, communication and ICT systems;
- 5. Training on Ensemble Prediction System (EPS) and probabilistic forecasting;
- 6. Enhanced training on impact-based forecasting;
- 7. Initiation of hydrological forecasting using flood modeling;
- 8. Establishment of a national framework for climate services;
- Training of stakeholders and end-users to build their understanding and capacity in using hydromet information;
- Expanding the QMS to cover most operational and institutional systems in AMD and WRD-MEW; and
- 11. Initiating/strengthening monitoring and feedback systems.

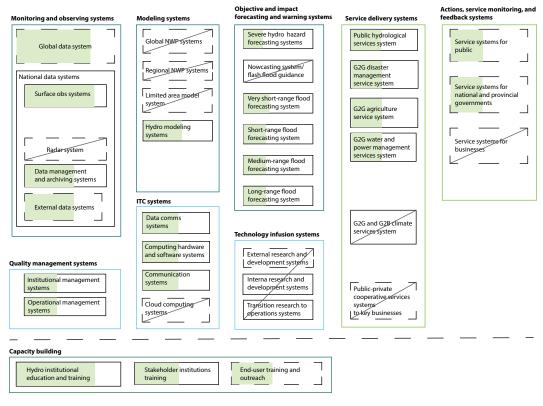
TABLE 13 • Scenario 2 Approximate Capabilities for Each AMD System of Systems (%)

Monitoring and Observing Systems	Modeling Systems	Objective and Impact Forecasting and Warning Systems	Service Delivery Systems	Quality Management Systems	ICT Systems	Capacity Building	Actions, Service Monitoring, and Feedback
Global data	Global NWP	Severe hazard forecasting	Public weather	Institutional management	Data communication	Met/hydro institutional	Service systems for public
60%	700/	5004	services	700/	50%	education and	000/
	70%	60%	60%	70%		training	20%
						60%	
			Disaster management services	Operational management	Computing hardware and software	Stakeholder institutions	Service systems for national and provincial
				50%	50%	60%	governments
			50%				20%
Surface obs.	Regional NWP	Very short-range forecasting	Agriculture service		Communications	End-user training and outreach	
50%		J			40%		
	7%	60%	50%			60%	
Data management	Hydro modeling	Short-range forecasting	Water and power				
and archiving	J	ū	management				
75%	10%	60%	service				
7570			50%				
External data		Medium-range					
70%		forecasting					
, 5,0		30%					
		Long-range					
		forecasting					
		30%					

The budget for this scenario should include the estimated cost of the new equipment, tools, instrumentation, and software. The O&M budget for this scenario (approximately 10 percent of the total budget) should be used for, among others, spare parts, consumables, fuel, increased communication, power, and other operating costs. AMD has to recruit and train additional staff and to retrain the existing staff including forecasters, modelers, ICT specialists, engineers and

communication specialists, in order to cope with the introduction of new technologies in the department. Additional trained hydrologists should be recruited through WRD-MEW as needed. While it is difficult to project the exact number and composition of the staff required in the future, it is evident that this will be another significant budget item. The implementation of this scenario should be completed within at least four years.

FIGURE 44 • Scenario 2 Capabilities of MEW System of Systems



Source: David Rogers (2018).

Note: White: lack of capability in a particular system, **Green**: existing capability in a particular system, **Gray Line**: where no capability and no activity exist in the system.

The expected capabilities of MEW through the activities carried out under Scenario 1 are reflected in the resulting "System of Systems" as shown in Figure 43 and Table 13.

The expected capabilities of MEW through the activities carried out under Scenario 2 are reflected in the resulting "System of Systems" as shown in Figure 44 and Table 14.

TABLE 14 • Scenario 2 Approximate Capabilities for Each WRD-MEW System of Systems (%)

Monitoring and Observing Systems	Modeling Systems	Objective and Impact Forecasting and Warning Systems	Service Delivery Systems	Quality Management Systems	ICT Systems	Capacity Building	Actions, Service Monitoring, and Feedback
Global data		Severe hazard forecasting  30% (avalanches, mudslides, droughts)	Public hydrologic services 70%	Institutional management 40%	Data communication 60%	Met/hydro institutional education and training	Service systems for public 30%
Surface obs. 70%			Disaster management services 70%	Operational management 40%	Computing hardware and software 60%	Stakeholder institutions 50%	Service systems for national and provincial governments
		Very short-range forecasting 30%	Agriculture service		Communications 60%	End-user training and outreach	
	Hydro modeling 40%	Short-range forecasting 30%	Water and power management service				
Data management and archiving		Medium-range forecasting					
External data 60%		Long-range forecasting					

# 9.3 Scenario 3: Technical Assistance for High Priority and Immediate Needs

Low-cost, high-priority activities are needed to achieve critical minimal capabilities to provide weather, climate, and hydrological services (focused on improving basic public services based on strengthening WRD-MEW and AMD's capacity in the use and interpretation of available and accessible tools and technologies and introducing basic affordable new technologies) as indicated below. Activities focus on: developing a

national Strategy for Service Delivery (SSD); establishing a hydrometeorological user group; developing a CONOPS; establishing/strengthening a collaborative approach for service provision to key government stakeholders; training; accessing and full usage of NWP data and products from other centers; enhanced use of remote sensing products for hydrological services; initiating basic long-range forecasting and hydrological forecasting; procuring basic computing and communication equipment as required; and revising seasonal river forecast methods. The implementation of this scenario should be completed within at least two years.

#### **Strengthening service delivery** through:

- Developing a national Strategy for Service Delivery (SSD) based on the WMO Strategy for Service Delivery and its Implementation Plan;
- Establishing a hydrometeorological user group for development and enhancement of different services and to improve coordination among service providers and improve liaison and response to users;
- Developing a CONOPS to guide design of activities for different systems under this scenario;
- Initiating/strengthening a QMS gradually across the AMD and WRD-MEW institutional and operational systems;
- Initiating in collaboration with key government stakeholders especially ANDMA and MAIL the provision of information and services for DRM and agriculture; and
- 6. Enhancing the provision of PWS and hydrological services through better dissemination channels and improved communication techniques.

#### Improvement of short- and medium-range weather forecasting through:

- Several rounds of training to build on current capabilities of forecasters to enhance the understanding and as full a use of NWP data and products for short- to medium-range forecasts from leading global centers (e.g., ECMWF, GFS, UK) as possible;
- 2. Verification of forecasts;
- Initial and follow-up training to introduce the concept and basic application of impact-based forecasting through interpreting forecasts and adding other information to demonstrate the impact of weather and associated hazards;
- Purchase of license for access to graphical data from a global center (e.g., ECMWF);
- Initial training to introduce Ensemble Prediction System (EPS) and the concept of probabilistic forecasting and its benefits; and
- Developing proposals for optimization of the meteorological/climate networks, design, and configuration of automated meteorological monitoring systems (e.g., choice of technologies

considering local conditions, costs of ownerships, and O&M costs).

## Improvement of long-range weather forecasting through:

- Several rounds of training to build up knowledge and understanding of concepts related to longrange forecasting;
- 2. Access to and use of products from Global Producing Centers for long-range forecasts;
- 3. Tailoring long-range forecasts for specific applications and users; and
- 4. Introduction to concepts of climate modeling and downscaling.

#### Improvements in other areas of AMD activities:

- Training on the operation and maintenance of the new short-, medium-, and long-range forecast systems including the use of any new software, models, and techniques taught during the training; and
- 2. Procurement of required hard and software for data management and the associated training.

#### Improvements of the hydrological services of MEW:

- Improvement of hydrological data analyses by applied statistics: for example, training on the application of the widely used R-packages (shareware) for time series analyses and statistical regionalization to provide hydrological information at ungauged sites (if needed in view of existing statistical software), to be followed with more training on the applications of statistical tools for trend analyses in data series and statistics of extremes;
- Basics of hydrological data management: Introduction to hydrological data management systems and how data quality and long-term access to observations can be assured. To be followed up through setting up the data management system MHC of WMO and its operational application. In view of the current data management system AQUARIUS, this point should be considered only if a different system of data management may be required;

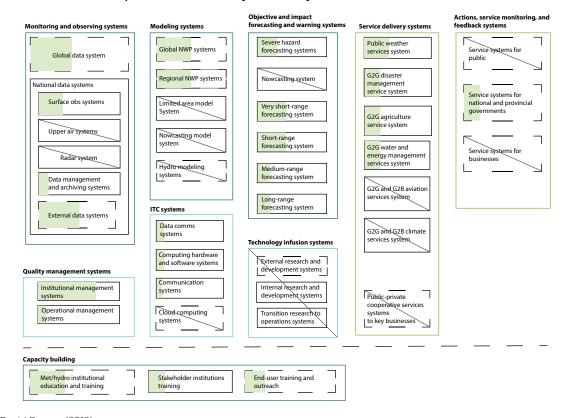


FIGURE 45 • Scenario 1 Capabilities of AMD System of Systems

Source: David Rogers (2018).

Note: White: lack of capability in a particular system, **Green:** existing capability in a particular system, **Gray Line:** where no capability and no activity exist in the system.

- Strengthening the application of GIS, either by introducing QGIS software (freeware), if no GIS system exists, or by using an already existing system such as ArcGIS;
- Regionalization to provide hydrological information at ungauged sites, training on the applications of statistical tools for trend analyses in data series, and statistics of extremes; and
- 5. Flood forecasting and flood risk management: improvement of hydrological flood forecasts (purchase of one server and two workstations is essential).

The expected capabilities of AMD through the activities carried out under Scenario 1 are reflected in the resulting "System of Systems" as shown in Figure 45 and Table 15.

The expected capabilities of MEW through the activities carried out under Scenario 3 are reflected in the resulting "System of Systems" as shown in Figure 46 and Table 16.

TABLE 15 • Scenario 1 Approximate Capabilities for AMD System of Systems (%)

Monitoring and Observing Systems	Modeling Systems	Objective and Impact Forecasting and Warning Systems	Service Delivery Systems	Quality Management Systems	ICT Systems	Capacity Building	Actions, Service Monitoring, and Feedback
Global data	Global NWP 30%	Severe hazard forecasting 40%	Public weather services	Institutional management 70%	Data communication 10%	Met/hydro institutional education and training	Service systems for national and provincial governments
			45%			40%	20%
			Disaster management services	Operational management 10%	Computing hardware and software	Stakeholder institutions 20%	
Surface obs.	Regional NWP	Very short-range forecasting	Agriculture service		Communications	End-user training and outreach	
3070	55%	50%	30%		1076	20%	
Data management and archiving 10%		Short-range forecasting 50%	Water and power management service				
External data		Medium-range	3070				
50%		forecasting 20%					
		Long-range forecasting					
		20%					

Actions, service monitoring, and feedback systems Objective and impact forecasting and warning systems Monitoring and observing systems Modeling systems Service delivery systems Severe hydro hazard Public hydrological Global NWP systems Service systems for services system Global data system public Nowcasting system/ flash flood guidance G2G disaster Regional NWP systems management service system National data systems Service systems for Limited area model Surface obs systems national and provincial Very short-range-flood forecasting system governments system G2G agriculture Hydro modeling Short-range flood forecasting system systems G2G water and Service systems for Radar system power management businesses services system Medium-range flood forecasting system Data management and archiving systems Long-range flood ITC systems forecasting system External data systems Data comms G2G and G2B climate services system Technology infusion systems Computing hardware and software systems External research and Quality management systems development systems Communication systems Institutional management Internal research and Public-private cooperative services systems development systems Operational management Cloud computing Transition research to to key businesses systems øperations systems **Capacity building** End-user training and Hydro institutional education and training Stakeholder institutions outreach training

FIGURE 46 • Scenario 3 Capabilities of MEW System of Systems

Source: David Rogers (2018).

Note: White: lack of capability in a particular system, **Green:** existing capability in a particular system, **Gray Line:** where no capability and no activity exist in the system.

9. ROAD MAP SCENARIOS 87

TABLE 16 • Scenario 3 Approximate Capabilities for MEW System of Systems (%)

Monitoring and Observing Systems	Modeling Systems	Objective and Impact Forecasting and Warning Systems	Service Delivery Systems	Quality Management Systems	ICT Systems	Capacity Building	Actions, Service Monitoring, and Feedback
Global data		Severe hazard forecasting	Public hydrological	Institutional management	Data communication	Met/hydro institutional	Service systems for public
50%		10%	services	30%	50%	education and training	10%
			20%			70%	
			Disaster management services	Operational management	Computing hardware and software	Stakeholder institutions 30%	Service systems for national and provincial
			20%	30%	40%		government
							10%
Surface obs.		Very short- range flood	Agriculture service		Communications	End-user training and outreach	
70%		forecasting	20%		40%	20%	
		10%	20%			20%	
Data management and archiving			Water and power management service				
60%			20%				
External data							
40%							



### 10. SOCIOECONOMIC BENEFITS OF IMPROVED HYDROMETEOROLOGICAL SERVICES AND EARLY WARNING SYSTEMS

n order for AMD and WRD-MEW to improve the quality, diversity, and coverage of their services, they must secure adequate and sustained funding. It is now a common practice for hydromet service providers to undertake a cost-benefit analysis to secure and optimize the use of investment resources. In all of the cases where such analyses have taken place, it has been demonstrated that the benefits of hydromet services are significantly larger than the capital and operational costs needed to modernize, produce, and deliver them. As public services, AMD, and WRD-MEW are expected to deliver socioeconomic benefits to the welfare of Afghanistan society. By comparing the costs and benefits of project options over time, an understanding of the relative value of the planned investments can be generated.

Hydrometeorological services do not generate economic and social value unless users benefit from decisions informed by the information provided, even if the services are of the highest quality. Decision making at all levels needs robust and understandable information. The more the information produced by AMD and WRD-MEW is available and accessible, the more socioeconomic value it can deliver. Further, the more skilled decision makers are in utilizing those services and information, the more value they can deliver. To optimize investment benefits, the AMD and WRD-MEW modernization must therefore focus on service delivery and ensuring that users can productively apply those services.

Recent assessments have applied different methodologies as described in the authoritative publication *Valuing Weather and Climate: Economic Assessment of Meteorological and Hydrological Services.* <sup>52</sup> This includes further-refined, sector-specific and benchmarking approaches.

It should be noted that cost-benefit analysis for disaster and climate risk management in a developing country context is generally challenged by lack of data and information. Further, complexities and uncertainties are inherent in quantifying disaster risk management and are further compounded by climate change. Cost-benefit analysis is also challenged in handling intangibles and discounting of future impacts, which is particularly important for extreme events.<sup>53</sup>

An assessment of overall economic benefits as a result of a modernization project had been carried out for Afghanistan using well-known economic methodology. The results indicated that strengthening of the hydromet and EW services will yield a benefit-cost ratio ranging from 1.45 to 12.86. In view of the substantial recurring losses due to hazards such as floods, droughts, landslides, and mudflows, it is clear that any enhancement in the capacity and capability of AMD and WRD-MEW to produce better forecasts and warnings and disseminate them more effectively, will be a sound policy and will lead to improvement in the generation of services to mitigate the impact of these hazards. Such services are currently lacking and thus will lead to benefits both from the perspective of reduction of risk to life and property, as well as in generating economic benefits. Furthermore, projected climate change, demographic and development impacts indicate increased negative impacts of weather and climate in the future. Investments like this project are needed to manage these risks. Development of a more specific cost-benefit analysis may therefore be deemed necessary in the future for the detailed design and implementation of projects based on the different scenarios offered in the Road Map.



### 11. CONCLUSIONS AND A WAY FORWARD

he strategic steps needed to modernize hydrometeorological products and services in Afghanistan are primarily driven by the needs of the user community. Extensive discussions with AMD and WRD-MEW management and technical staff and key stakeholders dealing with the most pressing issues in the country, such as food and water security, and emergency management and response, have revealed that the provision of meteorological and hydrological information at present does not fully meet those needs. At present, the activities of AMD and WRD-MEW are mainly focused on observation and data collection with limited forecasting. The existing situation in Afghanistan shows that due to lack of resources and conflicts since the 1990s, AMD has fallen behind even in this task, as well as in the production of forecasts and delivery of services and making the technological and scientific progress needed to use best practices and standards in delivering services. Addressing these issues will require a joint approach involving all stakeholders and targeted to ensure that all elements of the meteorological and hydrological data, and information and services chain are addressed.

The AMD's main products include basic weather forecasts for the public and other users. No EWS exists in the country for issuing warnings of severe weather events. No agrometeorological forecasts nor flood forecasts are produced, and assessment of the water resources of the country are lacking. The AMD's use of numerical weather prediction (NWP) is limited to producing basic public forecasts. It has no technical means to produce nowcasts needed for warnings. It does not run any climate models and does not produce seasonal outlooks and climate projection. In addition, WRD-MEW does not run any hydrological or hydraulic models necessary for flood forecasting in the country.

Many requests by stakeholders clearly reflect the need for modernization of the entire infrastructure of AMD and MEW, to produce fit-for-purpose services. To achieve this, AMD needs to reach the level of a modern developing country's NMHS. This implies enhancing its meteorological observing system to adequate spatial coverage and technical diversity; building a robust data management system; a forecasting system with increased accuracy, lead time, and timescales from very short-, to short- to long-range, and seasonal forecasts; impact-based forecasts; an ICT system capable of archiving, storing, and transmitting data; and an effective service delivery system. Similarly, the capacity of WRD-MEW needs to be strengthened for similar production of hydrological services and flood forecasting. The user requirements should in the case of both organizations be the driving factor for the modernization of their system of systems.

As public services, AMD and MEW are expected to deliver socioeconomic benefits for the welfare of Afghan society.

Three scenarios to modernize the AMD and WRD-MEW have been presented: (i) an advanced modernization option of investment to bring AMD and WRD-MEW up to the level of well-functioning developing countries' capabilities for providing data, forecasts, and warning services; (ii) the provision of technical assistance for a set of low-cost, high-priority activities options focused on improvement of basic public services based on strengthening AMD and WRD-MEW's capacity and introducing basic affordable new technologies; and (iii) a second scenario which falls in between the two, with investment to achieve a modest improvement in capabilities to provide hydrological, weather, and climate services to meet the needs of the three most important users. Naturally, the level of complexity and required resources increases with each scenario.

**Scenario 1: Advanced modernization** includes investment needed to bring the AMD and WRD-MEW to the level of well-functioning developing countries' capabilities for providing data, forecasts, and warning services to meet user needs (i.e., focused on improving hydrometeorological and climate services).

This scenario, which is a much more comprehensive modernization option, will raise the level of capability of AMD and MEW at the successful conclusion of at least a seven-year investment plan to that of a well-functioning developing country. This option will be guided by three main modernization components: (i) enhancement of service delivery; (ii) institutional strengthening and capacity building; and (iii) modernization of observation infrastructure, data management systems, and forecasting

**Scenario 2: Intermediate modernization** includes investment needed to achieve a modest improvement in capabilities to provide hydrological, weather, and climate services over a period of at least four years to meet the needs of the most important users (i.e., focused on strengthening hydromet observation, data analysis, and forecasting and on developing and providing priority services).

Scenario 3: Low-cost, high-priority activities are needed to achieve, over a period of at least two years, critical minimal capabilities to provide weather, climate, and hydrological services (focused on improvement of basic public services based on strengthening AMD and MEW capacity and introducing basic affordable new technologies underpinned by priority capacity building and institutional strengthening activities). Most activities in this scenario are focused on training; access and use of NWP data and products; procurement of some basic computing and communication equipment; revision of seasonal river forecast methods; and establishing a user group.

Developing a Concept of Operations (CONOPS) is essential for the detailed planning and implementation of each scenario.

### Annex 1. Required Training Areas

he following list is indicative of areas for which training is generally required by NMHSs. The exact areas of training for AMD and WRD-MEW will be defined based on their requirements following a thorough assessment of the current capabilities and gaps in the knowledge of the relevant staff. Other areas may be added to this list as needed.

- · Project management;
- Management training;
- Technical skills to support meteorological and hydrological observing networks;
- Instruments and sensors maintenance;
- Enhanced skills in weather forecasting using numerical models on all timescales from nowcasting to long-range forecasting;
- Enhanced skills in weather forecasting based on remote sensing;
- Enhanced skills in flood forecasting using numerical models;
- Enhanced skills in deterministic seasonal forecasting using snow models;
- Understanding of the end-to-end early warning production and delivery;
- Impact-based forecasting and warning services including for hazards such as floods, landslides, avalanches, droughts;
- Mesoscale meteorology;
- Verification and statistics methods for model evaluation;
- Data base management;
- IT management skills;
- Skills in the delivery of public weather and hydrological services, including user/ stakeholder consultation, communication, negotiation, and feedback gathering;
- Enhanced skill in climate prediction using numerical methods; and
- Public education and outreach.

## Annex 2. Service Delivery Progress Model

The Service Delivery Progress Model is adapted from WMO No. 1129—The WMO Strategy for Service Delivery and its Implementation Plan. The model can be used as a tool for assessing the level of development of NMHSs and creating an action plan to improve service delivery. Full details can be found in http://www.wmo.int/pages/prog/amp/pwsp/documents/WMO-SSD-1129\_en.pdf.

	Undeveloped	Development Initiated	Development in Progress	Developed	Advanced
Strategy element 1 Evaluate user needs and decisions	The users and their requirements for products or services is not known.	Users are known, but no process for user engagement exists. User requirements for service delivery are not well defined.	Users are able to contact the NMHS and their feedback is recorded.  There are some formal processes for integrating the feedback received into the development of services.  User requirements are defined with limited documentation.	NMHS seeks input on an ad hoc basis from users to facilitate the development of services.  Requirements are defined in documents agreed upon with the customer but are not routinely updated.	An ongoing dialogue is maintained with users regarding their needs and the services they receive.  Requirements are defined in documents agreed upon with the customer and routinely updated using feedback from users.
	Undeveloped	Development Initiated	<b>Development in Progress</b>	Developed	Advanced
Strategy element 2	No concept of service exists,	Services do not adapt to changing user needs and new technology.	Services are developed and changed as technology allows, but engagement with users is ad hoc.	User feedback is used to inform management of changes and developments to services.	Users are consulted to facilitate development of products and services.
and delivery to user needs	products are simply issued.	Products are documented with limited descriptive information.	Products and services are documented, and the information is used to inform management of changes.	Products and services are consistently documented. Service Level Agreements (SLAs) are defined.	The service defined in the SLA is agreed upon with the customer based on user consultation.

	Undeveloped	Development Initiated	<b>Development in Progress</b>	Developed	Advanced
	obela di obe sama sama on	Some measures of development are in place.	Mascirrae of varification and	User requirements are used as data for performance measures.	Measures of performance are
Strategy element 3 Evaluate and monitor service performance and outcomes	for assessing performance, either in terms of accuracy or service delivery.	The verification of accuracy and/or service delivery takes place, but no systematic	service delivery are in place but are not informed by user requirements.	Findings are used to identify areas for improvement.	based on user needs, which are regularly reported and consistently used to inform
		process exists to use this information to improve the service.		Subsequent actions are taken in an ad hoc manner.	decisions on improvements.
	Undeveloped	Development Initiated	Development in Progress	Developed	Advanced
Strategy element 4	No concent exists of service	The concept of service	An action plan has been created to improve the	The action plan is being improve	The status of service delivery is reviewed on a regular basis.
Sustain improved service delivery	delivery principles.	and an assessment of current status has been undertaken.	delivery and resources have been identified to	service delivery, the outcomes are being monitored.	The action plan evolves in response to the outcome of
			implement it.		the reviews.
	Undeveloped	Development Initiated	Development in Progress	Developed	Advanced
			Most staff of the NMHS are	All members of staff are fully aware.	There is a culture of providing
Strategy element 5 Develors kills needed	No concept or communication of service delivery principles	No formal training in service delivery is provided, though	aware of the importance of service delivery.	Formal training is provided.	best possible service delivery.
to sustain service delivery	exist.	service delivery principles are informally communicated.	Some formal training is provided.	There is an ad hoc process for staff to offer ideas for improvements to service delivery.	Innovative ideas are routinely integrated into the continual service improvement process.

NMHSs are encouraged to share best practices in service delivery through formal training, twinning, mentoring, and other methods.

Strategy element 6 Share best practices and knowledge

# Annex 3. Observation and Telecommunication Progress Model

Advanced	NMHS conducts research, introducing new observational technologies and techniques as needed. The observing network is comprehensive and sufficient to meet main user needs; incorporates external observations from other suppliers, for example, agrometeorological network operated by a Ministry of Agriculture or hydrological network operated by a Ministry of Energy or Water Resources.
<b>d</b>	2:22:02:03:00:01222
Developed	Observations extend to smaller scales and include ground-based remote sensing techniques, such as radar. The NMHS may be able to take and integrate observations from other parties.  It may access observations by outsourcing its observing requirements.
Development in Progress	Automation of observing network with quality control is routine. NHMS accesses satellite data with, e.g., the capacity to derive precipitation estimates. The observing network is sustainable with sufficient budget for operations and maintenance. The vertical structure of the atmosphere may be routinely measured.
Development Initiated	NMHS has the capacity to support a synoptic meteorological network and hydrological network; shares these data on the GTS; has sufficient staff to maintain its observing networks.
Undeveloped	NMHS has very few manual synoptic stations and hydrological stations. It does not share these data on the Global Telecommunication System (GTS).
	Observations and Telecommunications

### Annex 4. Forecasting Progress Model

Advanced	NMHS has an extensive research program and introduces new forecasting technologies and techniques; has the capacity to support requirements of other NMHSs, is able to run global, regional, and national NWP and EPS systems. Forecasts of weather and hydrological impacts on specific sectors are routine and generally developed with users of these forecasts. The NMHS has a well-developed education and training unit.
Developed	LAM systems are available locally or through regional centers. Using local data assimilation, high-resolution short-time scale forecasts are produced with emphasis on 0–6 hours for extreme events. The forecasting system extends from 0 to at least 7 days based on a combination of global, regional, and national deterministic NWP and EPS data and products. The NMHS has the capacity to manipulate digital data and to tailor forecasts to specific users and operates a multi-hazard warning system; generates seasonal stream flow outlooks and specialized hydrology products; has full R&D capability. There are well-established relationships with partner agencies.
Development in Progress	The NMHs can provide 0 to 5 days forecasts using global and regional deterministic NWP and EPS data and products from GPCs; issues nowcasts and very shortrange forecasts up to 12 hours based on extrapolating NWP and blending remotesensing observations., is able to monitor major rivers and generate short-term flow and flood forecasts; has protocols for emergencies, back-up of data and products, and offsite storage facilities; carries out verification and post-processing; has some R&D and a QMS. The NMHS operates forecasting on a 24-hour, seven-days-a-week basis.
Development Initiated	NMHS can provide at least three-days deterministic forecasts based on access to global and regional NWP data and products available on the GTS and/or graphical products available from WMO RSMCs; monitors the current weather and hydrological system; carries out subjective forecast verification. There is no research and development, and the quality management system is rudimentary. The NMHS may not operate forecasting on a 24-hour, seven-days-a-week basis.
Undeveloped	NMHS provides up to two-days deterministic forecast based on graphical forecast products retrieved from different web sources. There is no verification of forecasts. The NMHS does not operate forecasting on a 24-hour, seven-days-a-week basis; and warnings are not issued.
	recasting Systems

# Annex 5. Climate Services Progress Model

Advanced	NMHS has research capacities and runs global and regional climate models (sub-seasonal to decadal and longer); works with sector-based research teams and develops application models, software, and products suites for customized climate products. Staff have multi-disciplinary modeling and statistical expertise and can downscale/calibrate global scale information to regional and national levels. The NMHS is able to receive and respond to user requirements for new products.
Developed	NMHS generates sub-seasonal to seasonal forecast products, develops specialized climate products: downscales longterm climate projections as well as interprets annual to decadal climate predictions; covers all the elements of Climate Risk management, from risk identification, risk assessment, planning and prevention, services for response and recovery from hazards, information relevant to climate variability and change, and information and advice related to adaptation; builds societal awareness to climate change issues and provides information relevant to policy development and a national action plan. Staff have knowledge in climate modeling and methods for downscaling/calibration, risk and risk management and financial tools for risk transfer.
Development in Progress	NMHS has the capacity to develop and/or provide monthly and longer climate predictions, including seasonal climate outlooks, both statistical and modelbased; able to conduct or participate in regional and national climate outlook forums; interacts with users in various sectors; adds value from national perspectives on the products received from RCCs and in some cases GPCs for long-range forecasts; conducts climate watch programs and disseminates early warnings. Staff are proficient in developing and interpreting climate prediction products and in assisting users in the uptake of these products.
Development Initiated	NMHS designs, operates, and maintains national climate observing systems; manages data including QA/QC; develops and maintains data archives; monitors climate; oversees climate standards; performs climate diagnostics, climate analysis, climate assessment; disseminates climate products; participates in regional climate outlooks; and interacts with users; performs the functions of national climate centers providing basic climate services. Staff are proficient in climate statistics, homogeneity testing techniques, and quality assurance techniques.
Undeveloped	NMHS may operate a limited national climate observing system; collects data in paper form; retrieves climate data from different sources to generate national climate products; participates in regional climate outlooks; and has very limited or no interaction with users. Typically, NMHSs in this category do not have staff dedicated to carry out climate services.
	Climate Services

### Annex 6. Existing National Strategies and Plans

he major national strategies relevant to hydromet are briefly described below.

**The AMD Strategic Plan (2017)** is a five-year plan to provide Afghanistan's public weather service needs by establishing a competent meteorological service aligned with the WMO standards.

The MAIL Food Security and Nutrition (FSN) Strategy (2015) is a five-year (2015–2019) strategy developed by MAIL to achieve food security and nutrition at national and household levels through the establishment of an effective system of emergency preparedness and DRM, which includes EWS (expanding and building on existing initiatives such as the FEWS NET).

**The MRRD Disaster Management Strategy (2014)** is for a "Disaster-Resilient Rural Afghanistan by 2020" through early recovery and mitigation. The strategy clearly identifies the lack of a centralized data management system, coordination among agencies, and the absence of an effective EWS as the main challenges affecting the establishment of an effective DRM system in Afghanistan.

**The Water Sector Strategic Policy Framework (2004)** is an overall framework for establishing improved water resource management systems, livelihoods, agricultural production, hydropower generation, and environment management.

The Afghan National Development Strategy (ANDS) (2008) guides all development activities in Afghanistan and provides a comprehensive strategy for security, governance, economic growth, and poverty reduction. The disaster preparedness section of the strategy stipulates (i) decrease risks from natural disasters and (ii) improve disaster preparedness and response.

The Afghanistan Strategic National Plan (SNAP) for Disaster Risk Reduction (2011) provides a roadmap to "A Safer and More Resilient Afghanistan" by addressing the risks of future disasters and climate change impacts. It encourages improved coordination and knowledge sharing among all stakeholders at all levels.

The Water Resource Management Sector Strategy (2007) is to manage Afghanistan's water resources to reduce poverty, increase sustainable economic and social development, improve the quality of life for all Afghans, and ensure an adequate supply of water for future generations. Protection from the impacts of droughts and floods through developing expertise in weather forecasting, warning, and preparedness is one of the goals of the Strategy.

National Disaster Management Plan (NDMP) (2010) operates in accordance with the Law on Disaster Response, Management and Preparedness and aims to streamline disaster management systems in Afghanistan. The main objective of the plan is to develop greater clarity in roles and coordination among the various national agencies included in disaster response. The plan has two major components: (i) the National Disaster Risk Reduction Plan aimed at preventing disasters; and (ii) the National Response Recovery Plan aimed at efficiently responding to natural disaster emergency situations.



### References

Afghanistan Committee. Accessed August 2018. http://www.afghanistan.no

Afghanistan Spatial Data Center/ASDC. Accessed August 2018. http://asdc.immap.org/

Afghanistan Meteorological Department. Accessed August 2018. http://www.amd.gov.af/

Beekma, J., and J. Fiddes (2014). Floods and Droughts: The Afghan Water Paradox, A Research Paper. Sydney: Center for Policy and Humane Development.

Deltares (2016). Afghanistan—Multi-hazard risk assessment, cost-benefit analysis, and resilient design recommendations; final report. Washington DC: World Bank Group/Global Facility for Disaster Reduction and Recovery.

Emergency Events Database/EM-DAT. Accessed August 2018. https://www.emdat.be/

Favre, R., and G. Monowar (2004). Watershed Atlas of Afghanistan.

Global Facility for Disaster Reduction and Recovery/GFDRR (2017). Afghanistan Disaster Risk Profile. Washington DC: World Bank Group. <a href="https://www.gfdrr.org/sites/default/files/afghanistan">https://www.gfdrr.org/sites/default/files/afghanistan</a> low FINAL.pdf

Global Facility for Disaster Reduction and Recovery/GFDRR (2018). Assessment of the State of Hydrological Services in Developing Countries (in preparation). Washington DC.

Government of Afghanistan (2016a). Afghan Civil Aviation Agency—Afghan Meteorology Department Strategic Plan 2017-21. Kabul: Afghan Civil Aviation Authority—Afghan Meteorology Department.

Government of Afghanistan (2016b). Hydrometeorological Activities and Flood Analyses. Kabul: Ministry of Energy and Water—Water Resources Department.

Government of Afghanistan (2018). Afghanistan Meteorology Department Disaster Effects in Afghanistan. Accessed October 2018. <a href="http://www.amd.gov.af/disaster-effects-in-afghanistan/">http://www.amd.gov.af/disaster-effects-in-afghanistan/</a>

Hamilon, S. (2012). "The 5 Essential Elements of a Hydrological Monitoring Programme," Vol 61 (1). https://public.wmo.int/en/bulletin/5-essential-elements-hydrological-monitoring-programme

Houben, G., and T. Tünnermeier (2005). Hydrogeology of the Kabul Basin Part II: Groundwater Geochemistry and Microbiology. Federal Institute for Geosciences and Natural Resources.

Intergovernmental Panel on Climate Change/IPCC (2012). "Managing the Risks of Extreme Events and Disasters to Advance Climate Change Adaptation." Special Report of Working Groups I and II of the Intergovernmental Panel on Climate Change. Cambridge University Press, Cambridge, UK, and New York, NY, USA.

International Centre for Integrated Mountain Development/ICIMOD (2007). The Melting Himalayas. Regional Challenges and Local Impacts of Climate Change on Mountain Ecosystems and Livelihoods—a technical paper, International Centre for Integrated Mountain Development, Kathmandu, Jianchu, X., Shresta, A., Vaidya, R., Eriksson, M., Hewitt, K. (eds.).

Kellett, J., and A. Caravani (2013). Financing Disaster Risk Reduction, A 20 Year Story of International Aid. London and Washington DC: Overseas Development Institute and World Bank Group.

Met Office (2012). Islamic Republic of Afghanistan: A Sustainable and Independent National Meteorological Service. Exeter, United Kingdom.

OCHAS. Overview of natural disasters in Afghanistan. July 2013.

Peel, M., B. Finlayson, and T. Mcmahon (2007). Updated World Map of the Köppen-Geiger Climate Classification. Hydrology and Earth System Sciences Discussions. *European Geosciences Union* 11 (5), pp. 1633-1644.

Rantz, S. E. (1982). Measurement and Computation of Streamflow: Volumes 1 and 2. Computation of Discharge. Geological Survey Water-Supply Paper 2175. Washington DC: United States Department of The Interior.

Rogers, D., and V. Tsirkunov (2013). Weather and Climate Resilience: Effective Preparedness through National Meteorological and Hydrological Services. Washington DC: World Bank.

Rogers, D., et al. (2018). "Guidance on Modernizing National Meteorological and Hydrological Services." Washington DC: GFDRR/World Bank, mimeo.

United Nations Office for the Coordination of Humanitarian Affairs/OCHA. HumanitarianResponse.info. Accessed August 2018. <a href="https://www.humanitarianresponse.info/en/operations/afghanistan/infographic/afghanistan-overview-natural-disasters-iom-and-ocha-1-january-30">www.humanitarianresponse.info/en/operations/afghanistan/infographic/afghanistan-overview-natural-disasters-iom-and-ocha-1-january-30</a>

Water for Life Solutions (2017). Draft roadmap: strengthening hydromet and early warning services in Afghanistan. Washington DC: World Bank Group.

World Bank Group (2017). "Modernization of Japan's Hydromet Services: A Report on Lessons Learned for Disaster Risk Management." World Bank, Washington, DC. http://hdl .handle.net/10986/26706

World Bank Group (2018). Modernizing Weather, Climate and Hydrological Services, A Road Map for Armenia. Washington DC (mimeo).

World Bank Group Climate Change Portal. Accessed August 2018. <a href="http://sdwebx.worldbank">http://sdwebx.worldbank</a> <a href="http://sdwebx.worldbank">org/climateportal/</a>

World Meteorological Organization/WMO (2006). Guidelines on the Role, Operation and Management of National Hydrological Services, WMO-No. 1003. Geneva, Switzerland.

World Meteorological Organization/WMO (2009). "Guide to Hydrological Practices, Volumes I and II." WMO No. 168. Geneva, Switzerland.

World Meteorological Organization/WMO (2011). Manual on Flood Forecasting and Warning. WMO-No. 1072 Geneva, Switzerland.

World Meteorological Organization/WMO (2013). Guide to the Implementation of a Quality Management System for Meteorological and Hydrological Services, WMO-No. 1100. Geneva, Switzerland.

World Meteorological Organization/WMO (2014). The WMO Strategy for Service Delivery and Its Implementation Plan. WMO-No. 1129. Geneva: WMO.

World Meteorological Organization/WMO (2016a). Assessment of the Afghanistan national meteorological and hydrological services for the provision of hydrometeorological hazard early warnings. Geneva: WMO.

World Meteorological Organization/WMO (2016b). Final report of the first steering committee meeting of the South Asia Flash Flood Guidance (SAsiaFFG) System. Geneva: WMO.

World Bank Group/GFDRR (2018). Assessment of the State of Hydrological Services in Developing Countries. Washington DC.

World Meteorological Organization/WMO and United Nations Educational, Scientific and Cultural Organization/UNESCO (1991). WMO/UNESCO Report on Water Resources Assessment Progress in the Implementation of the Mar del Plata Action Plan and a Strategy for the 1990s. Geneva, Switzerland and Paris, France.

World Meteorological Organization/WMO, World Bank/GFDRR and USAID (2015). Valuing Weather and Climate: Economic Assessment of Meteorological and Hydrological Services, WMO No. 1153. Geneva, Switzerland.







